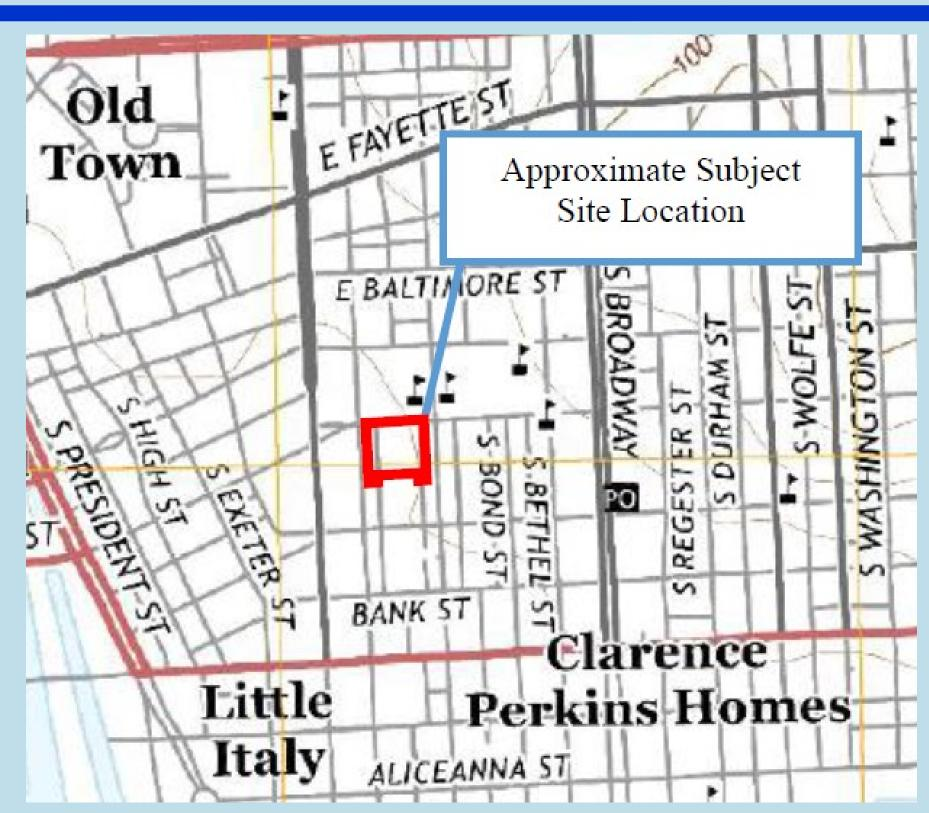
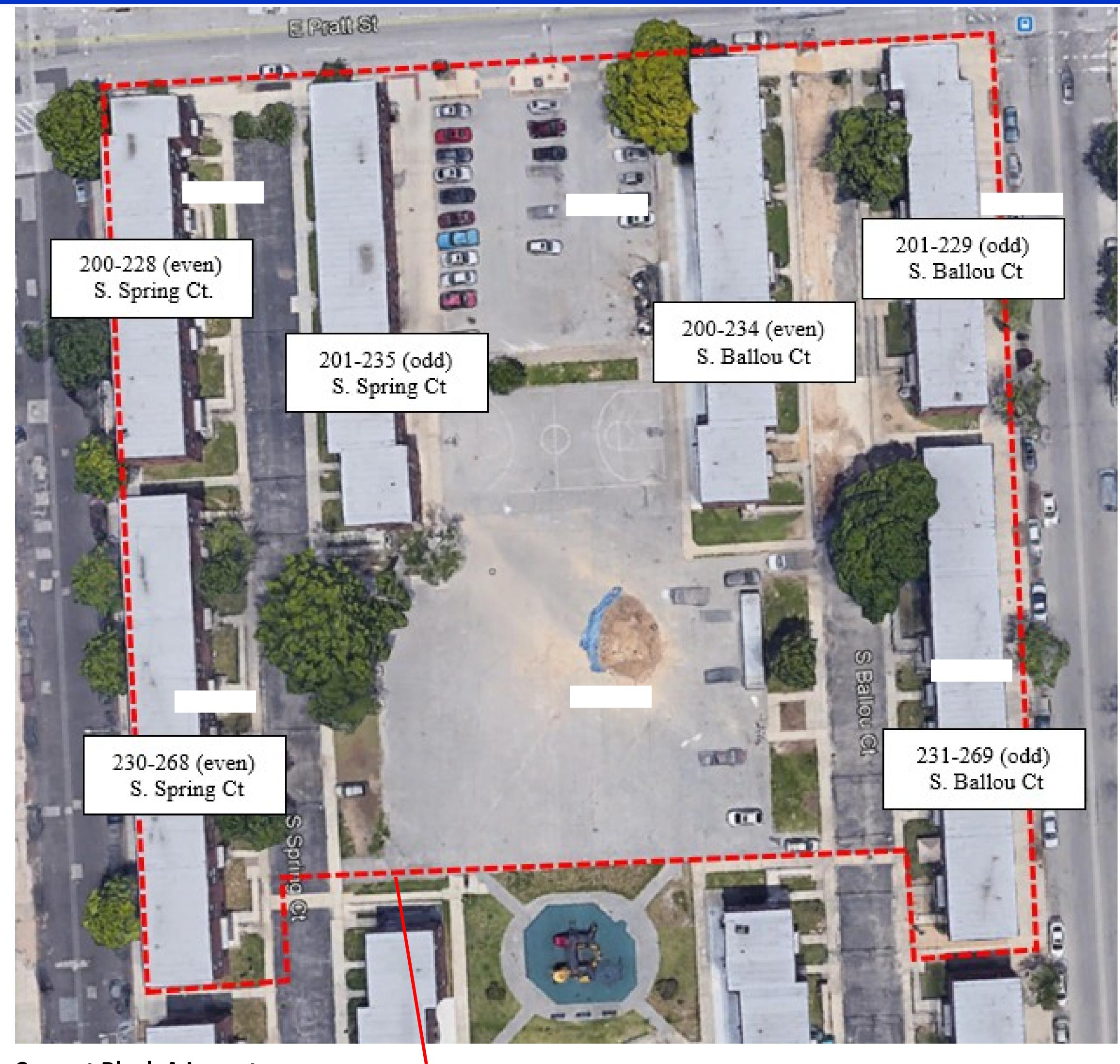
#### Perkins Homes - Block A



Site Boundary Map.

- Perkins Homes Block A
  - 6 residential buildings
  - basketball court
  - parking asphalt area.
- Building addresses:
  - 200-228 (even) S. Spring Ct.
  - 201-235 (odd) S. Spring Ct.
  - 230-268 (even) S. Spring Ct.
  - 200-234 (even) S. Ballou Ct.
  - 201-229 (odd) S. Ballou Ct.
  - 231-269 (even) S. Ballou Ct.





Approximate Boundary of Subject Site



### Perkins Homes - Block A Planned Redevelopment

#### Planned redevelopment includes

- Two groups of seven townhomes,
- One apartment building with subgrade parking garage
- Playground area
- On-site parking
- Landscaped areas
- •103 apartment units (1-3 bedroom)
- Construction Claremont Street

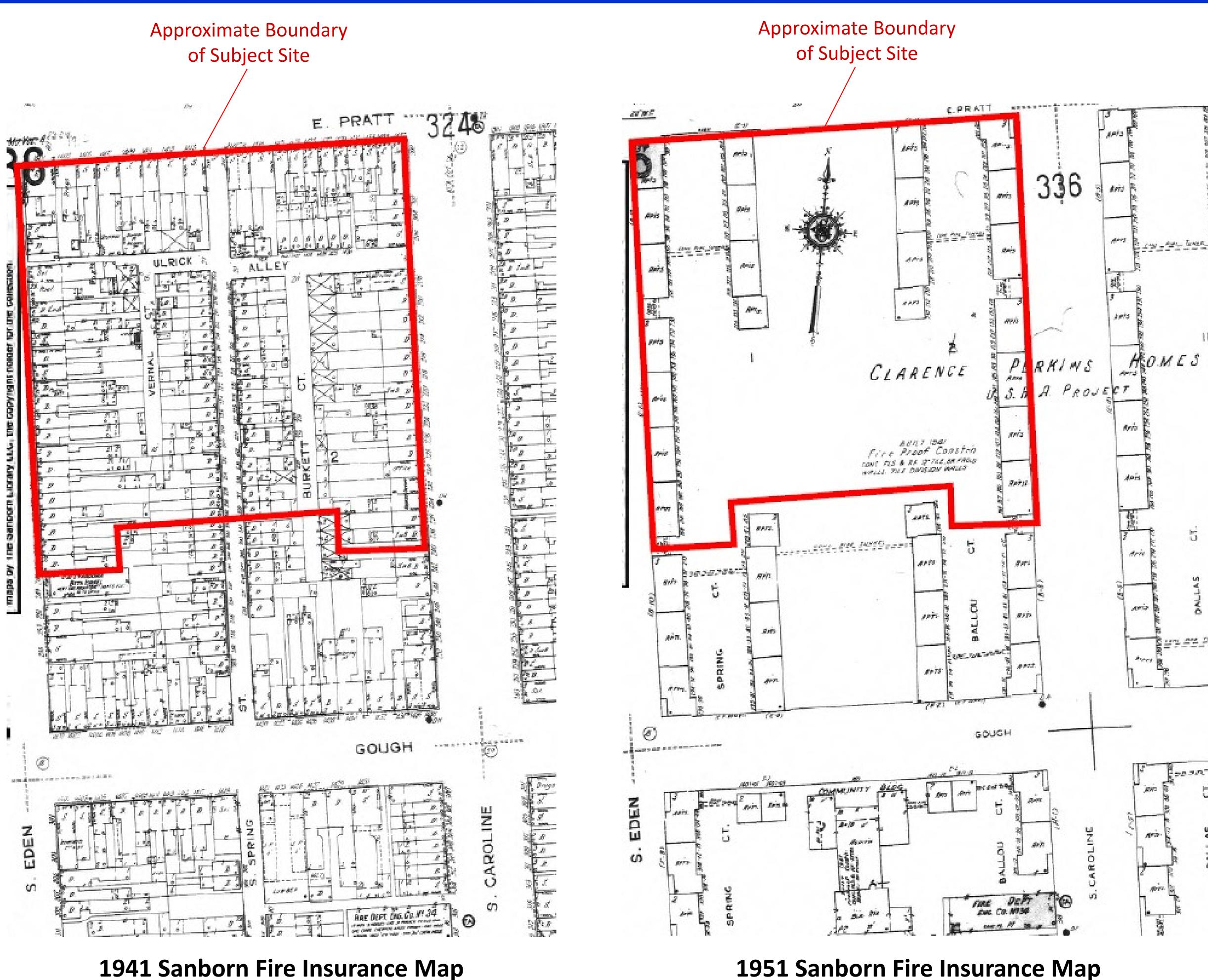


**Planned Block A Redevelopment** 



### Site History

- Perkins Homes constructed circa 1943
- Footprint has remained unchanged since original construction.

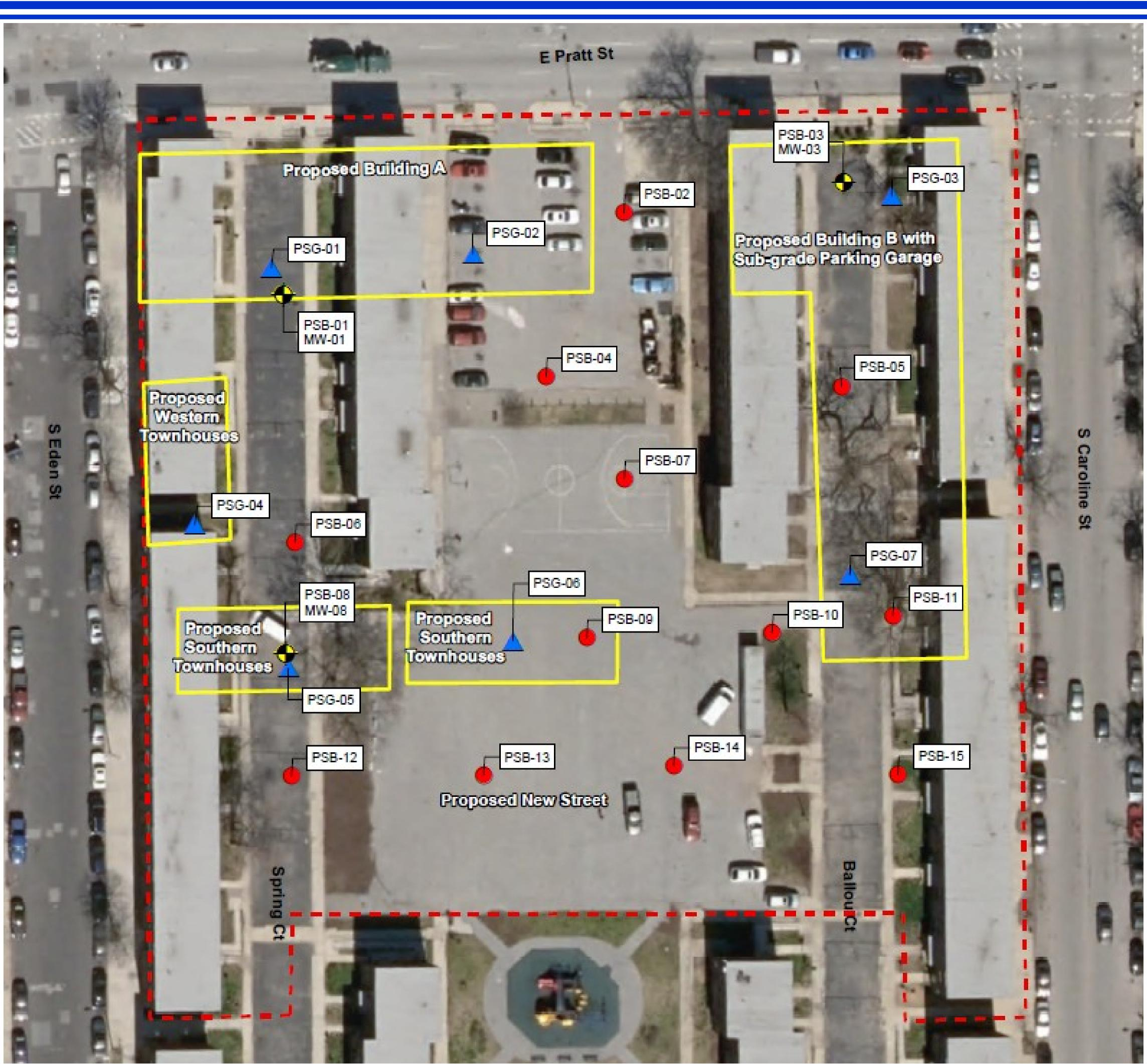






# Site Investigation Results

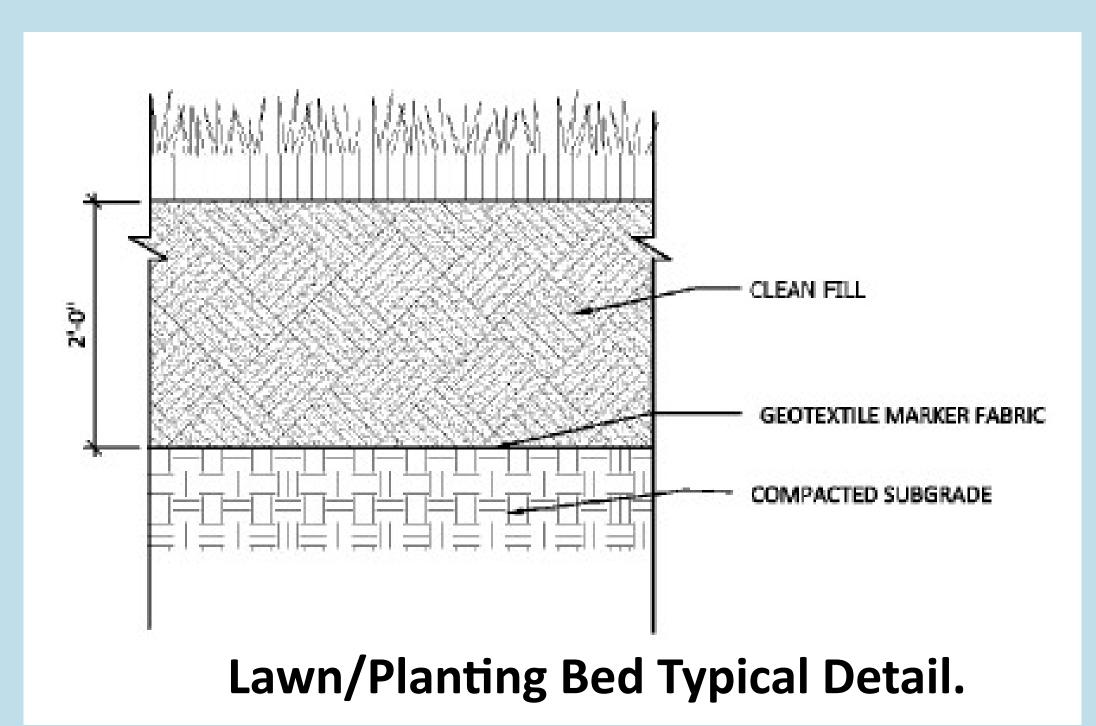
- Remnant Metals and Semivolatile
  Organic Compounds in soils
- •Metals identified in groundwater
- No impacts identified in soil vapor

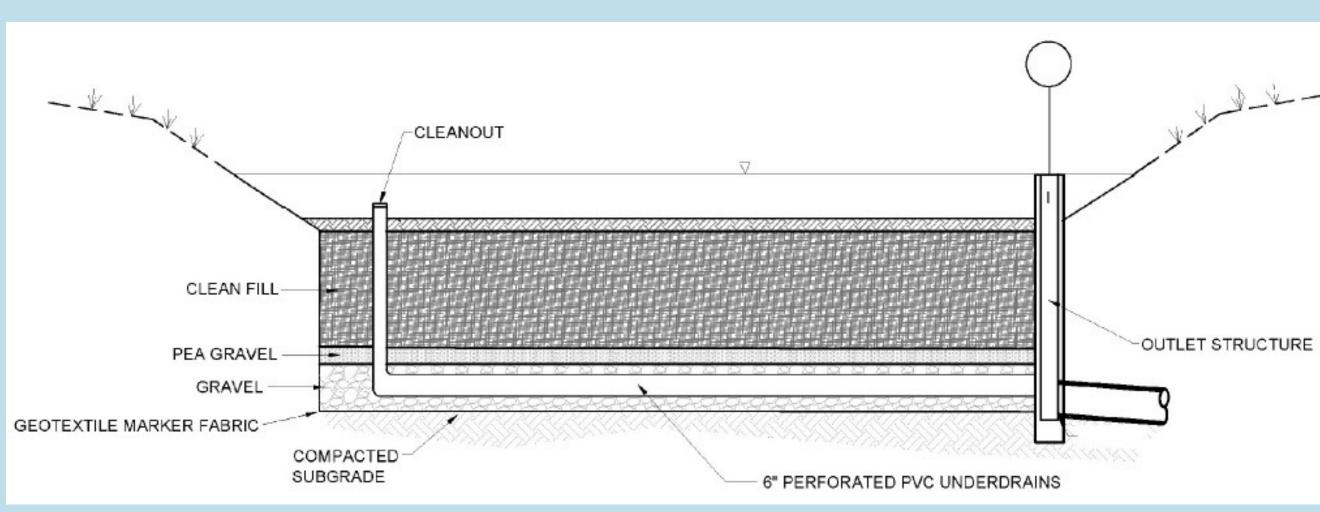


Site Investigation Sample Locations.



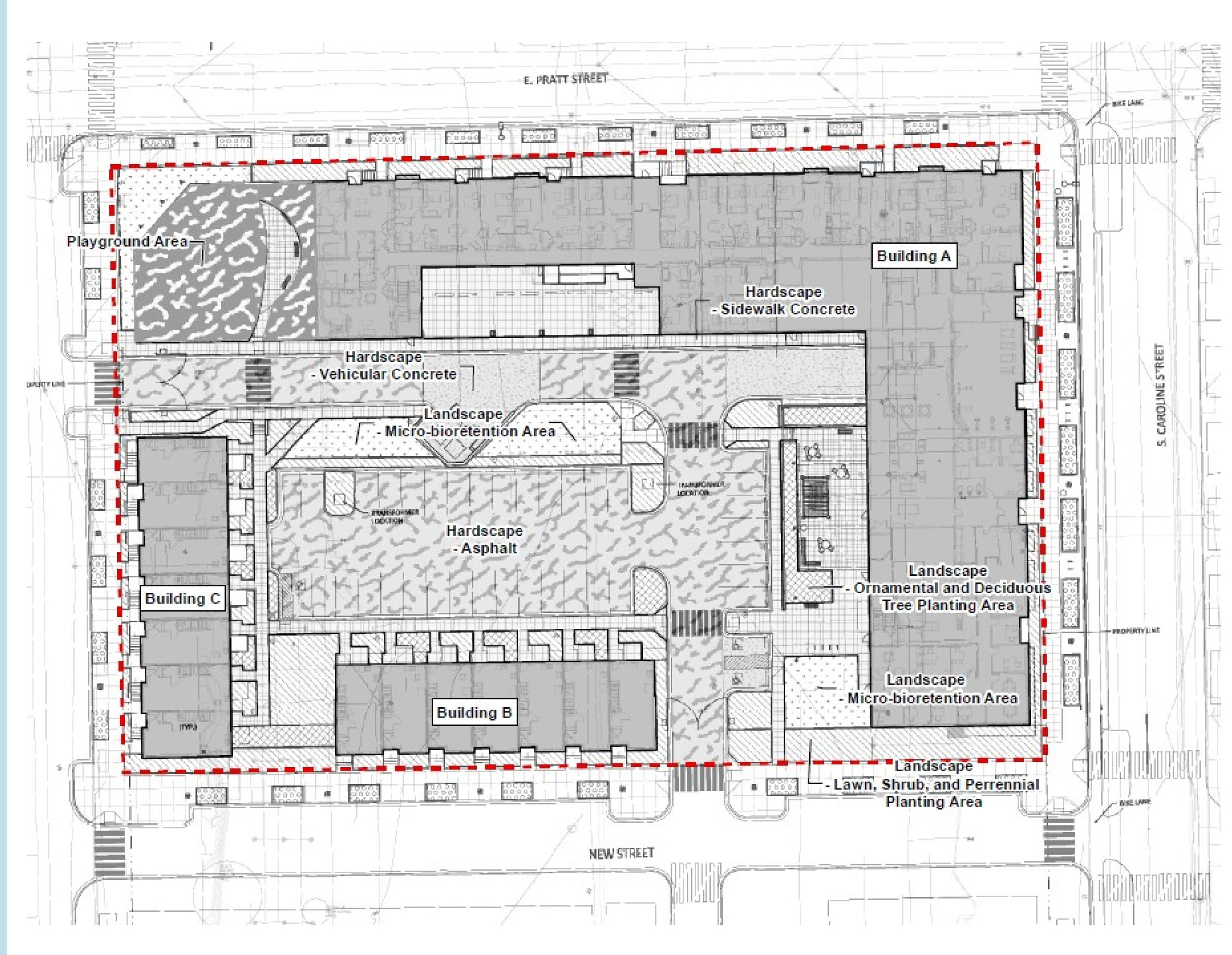
- Entire site capped by asphalt/concrete, buildings, and landscape with 2 ft soil cap
- No access to existing site soils
- •Institutional Controls Deed Restrictions
- Administrative Controls Health and Safety Plan, Maintenance Plan






Micro-Bioretention General Details.

### Site Cleanup Plan



Remediation Site Plan.



# Future Development Plans

Thank you!



**Future Site Plan** 

