

AECOM 430 National Business Parkway, Suite 190 Annapolis Junction, MD 20701 410.379.6900 tel 410.379.6901 fax

April 5, 2022

Ms. Susan Bull Maryland Department of Environment Oil Control Program 1800 Washington Blvd., Suite 620 Baltimore, Maryland 21230-1719

Subject: Monitoring Well Abandonment Report 7-Eleven Store No. 22281 2400 Pleasantville Road Fallston, MD Facility ID No. 0006365 Case No. 2005-0120HA

Dear Ms. Bull,

AECOM Technical Services Inc., (AECOM), on behalf of 7-Eleven, Inc. (7-Eleven), is submitting this Monitoring Well Abandonment Report for the above-referenced site. On March 10, 2022, Odyssey Environmental Services, Inc. (Odyssey) of Dauphin, Pennsylvania, a Maryland certified well driller, abandoned twenty groundwater monitoring wells (HW-3, HW-A, HW-B, HW-C, HW-D, HW-E, HW-F, HW-G, HW-H, HW-I, MW-4A, MW-4B, MW-6, MW-8A, MW-8B, MW-8C, MW-9, MW-11, MW-12 and MW-13) with AECOM oversight. The current and former monitoring wells are shown on **Figure 1**.

Both shallow monitoring wells (HW-3, HW-A, HW-B, HW-C, HW-D, HW-E, HW-F, HW-G, HW-H, HW-I, MW-4A, MW-6, MW-8A, MW-9, MW-11, MW-12 and MW-13) and deep wells (MW-4B, MW-8B and MW-8C) were filled with a cement and bentonite chip grout mixture. Photographs of the wells pre- and post-abandonment are included as **Attachment A** and the monitoring well abandonment forms are included as **Attachment B**.

Monitoring wells MW-1A, MW-5, MW-7, and MW-10 remain onsite for compliance sampling to comply with the Maryland Department of Environment (MDE) regulations regarding retail petroleum facilities in "high risk groundwater use" and well head protection areas. The final sampling of the well array was conducted in September 2021. We plan to initiate the annual sampling in June 2022, so that it coincides with the other compliance sampling events conducted for 7-Eleven (with the exception of Store #32785 – Hampstead, conducted in March).

If there are any questions or concerns regarding this report, please contact Rachael Allen, Project Manager, at (410) 379-6837.

Yours sincerely,

Ionut Dumitru Environmental Scientist Alexandrulonut.Dumitru@aecom.com

cc: 7-Eleven Project File

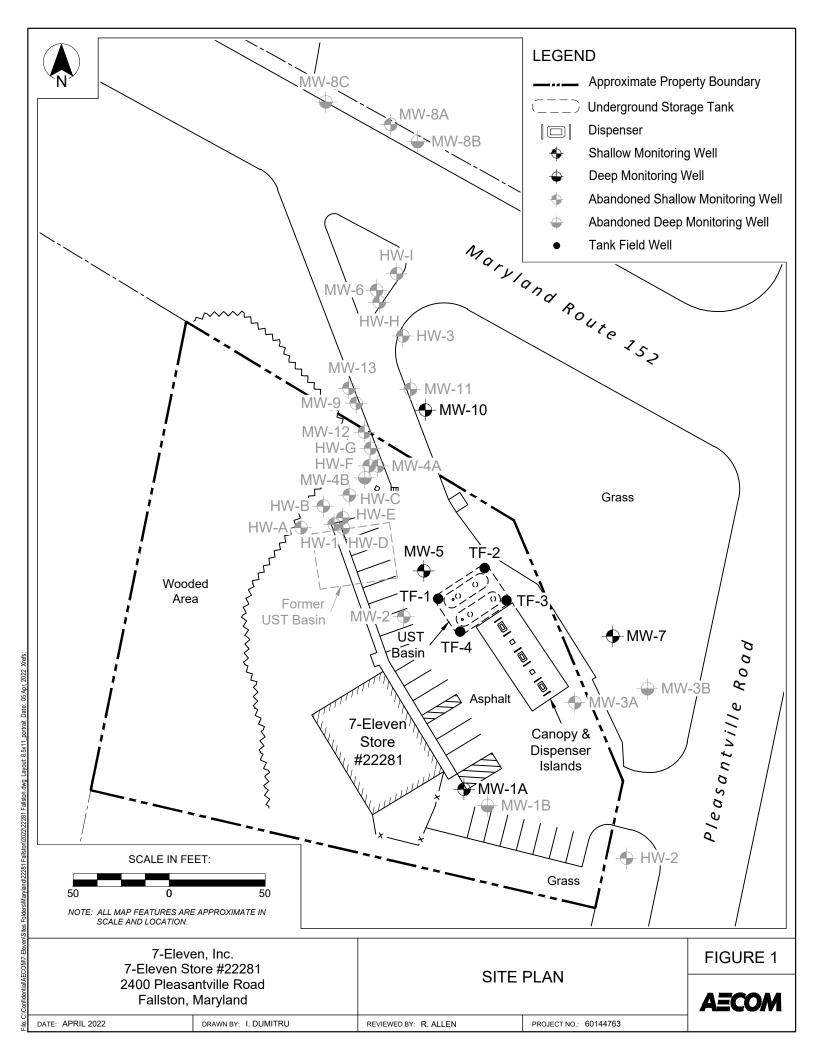
Rachael Allen Project Manager Rachael.Allen@aecom.com

Clube

Marie Treiber Regional Senior Project Manager Marie.Treiber@aecom.com

Attachments: Figure 1 - Site Map Attachment A – Photo Log, Attachment B – Well Abandonment Forms

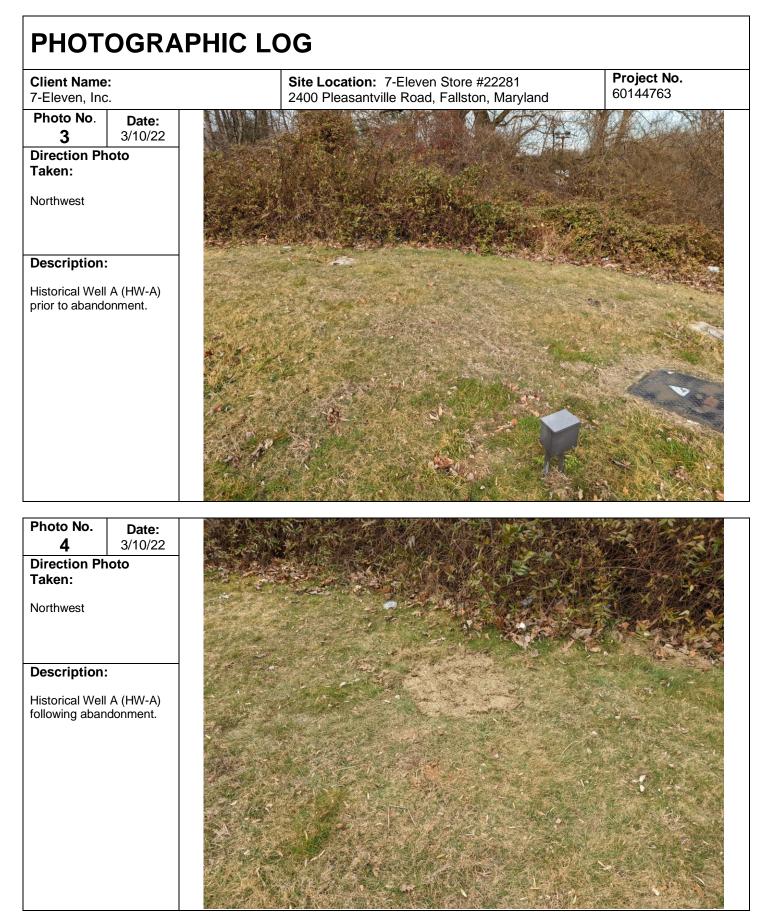
Site Map



Attachment A Photo Log



PHOTOGRAPHIC LOG Project No. 60144763 **Client Name:** Site Location: 7-Eleven Store #22281 7-Eleven, Inc. 2400 Pleasantville Road, Fallston, Maryland Photo No. Date: 3/10/22 1 **Direction Photo** Taken: North **Description:** Historical Well 3 (HW-3) prior to abandonment. Photo No. Date: 3/10/22 2 **Direction Photo** Taken: South **Description:** Historical Well 3 (HW-3) following abandonment.






PHOTOGRAPHIC LOG Project No. 60144763 **Client Name:** Site Location: 7-Eleven Store #22281 7-Eleven, Inc. 2400 Pleasantville Road, Fallston, Maryland Photo No. Date: 5 3/10/20 **Direction Photo** Taken: North **Description:** Historical Well B (HW-B) prior to abandonment. Photo No. Date: 6 3/10/20 **Direction Photo** Taken: North **Description:** Historical Well B (HW-B) following abandonment.

PHOTOGRAPHIC LOG

Client Name:

7-Eleven, Inc.



Site Location: 7-Eleven Store #22281 2400 Pleasantville Road, Fallston, Maryland **Project No.** 60144763




Photo No. Date: 3/10/20 Direction Photo Taken: North North Description: Historical Well C (HW-C) following abandonment.





PHOTOGRAPHIC LOG Project No. 60144763 **Client Name:** Site Location: 7-Eleven Store #22281 7-Eleven, Inc. 2400 Pleasantville Road, Fallston, Maryland Photo No. Date: 9 3/10/20 **Direction Photo** Taken: North **Description:** Historical Well E (HW-E) following abandonment. Photo No. Date:







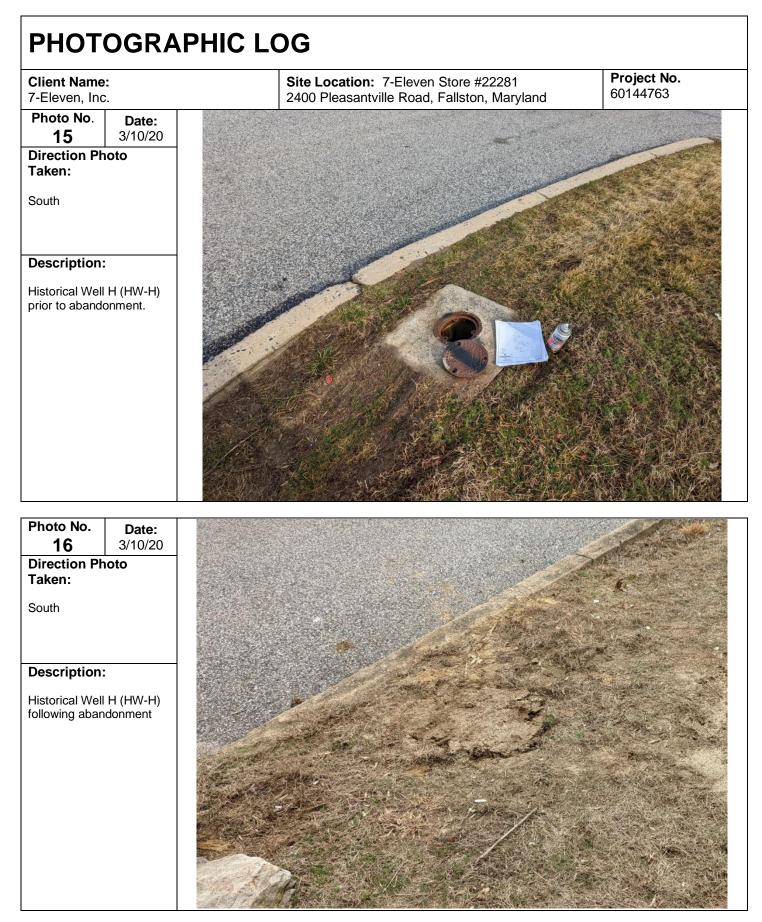
PHOTOGRAPHIC LOG Project No. 60144763 **Client Name:** Site Location: 7-Eleven Store #22281 7-Eleven, Inc. 2400 Pleasantville Road, Fallston, Maryland Photo No. Date: 11 3/10/20 **Direction Photo** Taken: South **Description:** Historical Well F (HW-F) prior to abandonment. Dhote ...

Photo No.	Date:	A.C.
12	3/10/20	a straight of
Direction Ph		
	010	
Taken:		100 mg
		Sec.
South		100
Description:		
		Ser.
Historical Well		and the second
following aban	donment	Ser
		al an
		A la la
		*
		5.8





PHOTOGRAPHIC LOG Project No. 60144763 **Client Name:** Site Location: 7-Eleven Store #22281 7-Eleven, Inc. 2400 Pleasantville Road, Fallston, Maryland Photo No. Date: 13 3/10/20 **Direction Photo** Taken: South **Description:** Historical Well G (HW-G) prior to abandonment. Photo No. Date: 3/10/20 14 **Direction Photo** Taken: South **Description:** Historical Well G (HW-G) following abandonment





PHOTOGGRAPHIC LOG Client Name: 7-Eleven, Inc. Photo No. 17 3/10/20 Direction Photo Taken: North

Project No. 60144763



Photo No. 18	Date: 3/10/20
Direction Ph Taken:	ioto
East	
Description:	
Historical Well following aban	






PHOTOGRAPHIC LOG

Client Name:

7-Eleven, Inc.



Site Location: 7-Eleven Store #22281 2400 Pleasantville Road, Fallston, Maryland **Project No.** 60144763



Photo No. Date: 20 3/10/20 Direction Photo Taken: South Description: Monitoring Well 4A (MW-4A) following abandonment

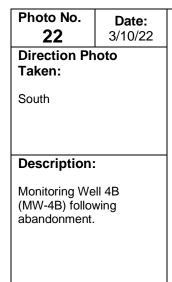




Project No. 60144763

PHOTOGRAPHIC LOG

Client Name: Site Location: 7-Eleven Store #22281 7-Eleven, Inc. 21 9 3/10/22 Direction Photo Taken: North North Description: Monitoring Well 4B (MW-4B) prior to abandonment.





PHOTOGRAPHIC LOG

Client Name:

7-Eleven, Inc.

Photo No. Date: 23 3/10/20 **Direction Photo** Taken:

North

Description:


Monitoring Well 6 (MW-6) prior to abandonment.



Photo No. Date: 24 3/10/20 **Direction Photo** Taken: South **Description:**

Monitoring Well 6 (MW-6) following abandonment.





PHOTOGRAPHIC LOG Project No. 60144763 **Client Name:** Site Location: 7-Eleven Store #22281 7-Eleven, Inc. 2400 Pleasantville Road, Fallston, Maryland Photo No. Date: 27 3/10/20 **Direction Photo** Taken: South **Description:** Monitoring Well 8C (MW-8C) prior to abandonment. Photo No. Date: 3/10/20 28 **Direction Photo** Taken: West **Description:** Monitoring Well 8C (MW-8C) following abandonment.



PHOTOGRAPHIC LOG Project No. 60144763 **Client Name:** Site Location: 7-Eleven Store #22281 7-Eleven, Inc. 2400 Pleasantville Road, Fallston, Maryland Photo No. Date: 29 3/10/20 **Direction Photo** Taken: South **Description:** Monitoring Well 9 (MW-9) prior to abandonment. Photo No

Photo No.	Date:	-
30	3/10/20	
Direction Ph Taken:	oto	
South		
Description:		
Monitoring We (MW-9) followi abandonment.	ng	





PHOTOGRAPHIC LOG

Client Name:

7-Eleven, Inc.

Photo No.Date:313/10/20Direction PhotoTaken:


North

Description:

Monitoring Well 11 (MW-11) prior to abandonment.



Photo No. 32	Date: 3/10/20
Direction Ph Taken:	oto
Northeast	
Description:	
Monitoring We (MW-11) follov abandonment.	ving





PHOTOGRAPHIC LOG

Client Name:

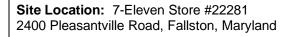
7-Eleven, Inc.

Photo No.Date:333/10/20Direction PhotoTaken:

South

Description:

Monitoring Well 12 (MW-12) prior to abandonment.



Project No. 60144763



Photo No. 34	Date: 3/10/20
Direction Ph Taken:	oto
South	
b	
Description:	
Monitoring We (MW-12) follov abandonment.	



PHOTOGRAPHIC LOG

Project No. Site Location: 7-Eleven Store #22281 **Client Name:** 60144763 7-Eleven, Inc. 2400 Pleasantville Road, Fallston, Maryland Photo No. Date: 35 3/10/20 **Direction Photo** Taken: South **Description:** Monitoring Well 13 (MW-13) prior to abandonment. Photo No. Date: 36 3/10/20 **Direction Photo** Taken: North **Description:** Monitoring Well 13 (MW-13) following abandonment.

Attachment B Well Abandonment Forms

MARYLAND DEPARTMENT OF THE ENVIRONM 1800 Washington Blvd., Baltimor	IENT, WATER MANAGEMENT ADMIN e, Maryland 21230 (410) 537-3784	ISTRATION	
*****	ENT-SEALING REPORT FORM	******	**********
WAIEX WELLADANDONNI	**************************************	*****	****
SUBMIT COPIES OF COMPLETED FORM TO: * COUNTY ENVIRONMENTAL AGENCY (contact MDE, WMA * WELL OWNER * MDE, WATER MANAGEMENT ADMINISTRATION, WELL P			
DATE WELL ABANDONED: 3 10 2022	(month/day/year)		ι,
* PERMIT NUMBER OF ABANDONED WELL (if any)	WAK	nowa	
* PERMIT NUMBER OF REPLACEMENT WELL:			
* PERSON ABANDONING WELL: Jake Bolt * OWNER'S NAME: Lloyd Stanley E	WELL DRILLER'S LICENSE NU CIRCLE:	JMBER: <u>JG</u> MWD / MSD / M	DO99 IGD/OGDO
	- SITE LO	CATION MAP	
* WELL LOCATION: Harford COUNTY: Harford NEAREST TOWN: FallSton TAX MAP 0047 BLOCK - PARCEL 0199 SUBDIVISION: DOCO SECTION: LOT: 1 STREET ADDRESS: 2400 Pleasantville Pd. LATITUDE 39.532 179	MW 4A. T-11	Acasanturile 201	.↓ ↑
		LING MATERIA	T.
LONGITUDE 7 $6 \cdot 4 + 7 0 + 0$	EOG OF SEA		
		F	EET
	MATERIAL	FROM	ET TO
* TYPE OF WELL BEING ABANDONED: DRILLEDJETTED BOREDHAND DUG OTHER (specify)	cement		
DRILLED JETTED BORED HAND DUG OTHER (specify) USE CODE: DOMESTIC MUNICIPAL/PUBLIC IRRIGATION INDUSTRIAL TEST/OBSERVATION GEOTHERMAL	Cement Bentonite GRout	FROM	то 35
BORED JETTED MAND DUG OTHER (specify) MUNICIPAL/PUBLIC IRRIGATION INDUSTRIAL	Cement Bentonite GROUT VOLUME OF 1		то 35
 DRILLED JETTED BORED HAND DUG OTHER (specify) HAND DUG WUSE CODE: DOMESTIC MUNICIPAL/PUBLIC IRRIGATION INDUSTRIAL TEST/OBSERVATION GEOTHERMAL MONITORING TYPE OF CASING: STEEL PLASTIC 	Cement Bentonite GROUT VOLUME OF 3.5	FROM	то 35
 DRILLED JETTED BOREDHAND DUG OTHER (specify)HAND DUG * USE CODE: DOMESTICMUNICIPAL/PUBLIC IRRIGATIONINDUSTRIAL TEST/OBSERVATIONGEOTHERMAL //////INPAIR * TYPE OF CASING:PLASTIC OTHER (specify) * TYPE OF CASING:PLASTIC OTHER (specify) SIZE OF CASING:INCHES IN DIAMETER DEPTH OF WELL:FEET DEEP WAS ANY CASING REMOVED?YESNO If yes, length removed, in feet:YESNO 	Cement Bentonite GROUT VOLUME OF 1	FROM FROM MATERIAL USED A MATERIAL A MATERIAL A	TO 35

	e, Maryland 21230 (410) 537-3784	STRATION	

*****	*****	*****	*****
SUBMIT COPIES OF COMPLETED FORM TO:*COUNTY ENVIRONMENTAL AGENCY (contact MDE, WMA*WELL OWNER*MDE, WATER MANAGEMENT ADMINISTRATION, WELL PI			
DATE WELL ABANDONED: 3 10 2022	(month/day/year)		
* PERMIT NUMBER OF ABANDONED WELL (if any)			
* PERMIT NUMBER OF REPLACEMENT WELL:			
* PERSON ABANDONING WELL: Jacob Bolt * OWNER'S NAME: Lloyd Stanley E	WELL DRILLER'S LICENSE NU CIRCLE: N	MBER: J&C	099 GD(60)
* OWNER'S NAME:OYA STUTIEY F	SITE LOC	CATION MAP	
* WELL LOCATION: Harford NEAREST TOWN: FAILSTON TAX MAP 047 BLOCK PARCEL 0199 SUBDIVISION: 0000 SECTION: LOT: STREET ADDRESS: 2400 PleaSant Ville Road LATITUDE 39.532133	MW46. T-11	PleasantvilleRood	N A
LONGITUDE 7 6 . 4 4 1 0 6 9	LOG OF SEAL	LING MATERIA	T
LONGITUDE 7 10 1 9 1 0 6 9	LOO OF SLAL	JING WIAI LAUA	
		FF	ET
	MATERIAL		ET
	MATERIAL	FE FROM	TO
 * TYPE OF WELL BEING ABANDONED: DRILLEDJETTED BOREDHAND DUG OTHER (specify) * USE CODE: DOMESTICMUNICIPAL/PUBLIC 	MATERIAL Cement Bentonite GRout		
 * TYPE OF WELL BEING ABANDONED: DRILLED JETTED BORED HAND DUG OTHER (specify) * USE CODE: DOMESTIC IRRIGATION MUNICIPAL/PUBLIC TEST/OBSERVATION GEOTHERMAL 	Cement Bentonite Growt	FROM	то (40)
 * TYPE OF WELL BEING ABANDONED: DRILLED JETTED BORED HAND DUG OTHER (specify) * USE CODE: DOMESTIC MUNICIPAL/PUBLIC IRRIGATION INDUSTRIAL X TEST/OBSERVATION GEOTHERMAL MONITRING 	Cement Bentonitc GROWT VOLUME OF N	FROM	то (40)
 * TYPE OF WELL BEING ABANDONED: DRILLED JETTED BORED HAND DUG OTHER (specify) * USE CODE: DOMESTIC MUNICIPAL/PUBLIC IRRIGATION INDUSTRIAL X TEST/OBSERVATION GEOTHERMAL * TYPE OF CASING: STEEL PLASTIC 	Cement Bentonitc GROWT VOLUME OF N	FROM	то (40)
 * TYPE OF WELL BEING ABANDONED: DRILLEDIETTEDBOREDHAND DUGHAND DUG	Cement Bentonite Bentonite GROW VOLUME OF N GROW VOLUME OF N GROW Dursuant to § 10-624 of of Maryland Code, persona is used in processing this 26.04.04. Failure to prove this form not being proce inspect, amend, or correc Department of the Enviro Maryland Public Informa made available on the Inti is subject to inspection on by the public and other g protected by federal or S	FROM () MATERIAL USED 3 MATERIAL USED 3 MATERIAL USED 3 MATERIAL USED 5 MATERIAL USED 5 MA	TO (6) icle of the this form COMAR sult in right to aryland o the n may be vebsite and o or in part, icles, if not
 * TYPE OF WELL BEING ABANDONED: DRILLEDIETTEDBOREDHAND DUGHAND DUG	Coment Bentonite Bentonite GROWL VOLUME OF N GROWL VOLUME OF N GROWL VOLUME OF N GROWL VOLUME OF N GROWL VOLUME OF N GROWL VOLUME OF N GROWL Pursuant to § 10-624 of to Maryland Code, persona is used in processing this 26.04.04. Failure to prov this form not being proce inspect, amend, or correct Department of the Enviro Maryland Public Informa made available on the Int is subject to inspection on by the public and other g protected by federal or S	FROM () MATERIAL USED () MATERIAL USED () MAT	TO (6) icle of the this form COMAR sult in right to aryland o the n may be rebsite and o or in part, icles, if not

MARYLAND DEPARTMENT OF THE ENVIRONMENT, 1800 Washington Blvd., Baltimore, Mar	yland 21230 (410) 537-3784	ISTRATION	
WATER WELL ABANDONMENT-S	EALING REPORT FORM	************	******
 PERMIT NUMBER OF ABANDONED WELL (if any) PERMIT NUMBER OF REPLACEMENT WELL: PERSON ABANDONING WELL: Jacob Bolt w OWNER'S NAME: Joyd Stanley E WELL LOCATION: Jacford COUNTY: Jacford NEAREST TOWN: Fallston TAX MAP 0047 BLOCK - PARCEL 0199 SUBDIVISION:	RAM onth/day/year)	JMBER: JON MWD / MSD / M CATION MAP	099 1GD/JGD N
LATITUDE 39.532464	7-11	PI	
LONGITUDE 76.447053	LOG OF SEAI	LING MATERIA	EET
	MATERIAL	FROM	то
 * TYPE OF WELL BEING ABANDONED: DRILLED JETTED BORED HAND DUG OTHER (specify) * USE CODE: DOMESTIC IRRIGATION INDUSTRIAL 	Cement Bentonite Grout	0	25
TEST/OBSERVATIONGEOTHERMAL	VOLUME OF N	MATERIAL USED))
* TYPE OF CASING:PLASTIC	2.5	ft 3	
SIZE OF CASING: 4 INCHES IN DIAMETER	Pursuant to § 10-624 of Maryland Code, persona is used in processing this 26.04.04. Failure to prov this form not being proce inspect, amend, or correc Department of the Enviro	I info requested on s form pursuant to (ide the info may re essed. You have the et this form. The M comment is subject to	this form COMAR sult in e right to aryland o the n may be
DEPTH OF WELL: <u>25</u> FEET DEEP WAS ANY CASING REMOVED? <u>YES</u> NO If yes, length removed, in feet: <u>YES</u> NO WAS CASING RIPPEDOR PERFORATED? <u>YES</u> NO <i>MG</i> N	Maryland Public Informa made available on the Int is subject to inspection of by the public and other a protected by federal or S	ternet via MDE's w r copying, in whole governmental agen State Law.	vebsite and e or in part,

WATER WELL ARANDOMMENT SPACING REPORT FORM SUBMIC CONFLICTED FORM TO: • CONNY DEWRONMENTA AGENERT ADMINISTRATION, WELL PROGRAM DATE WELL ABANDONED: $3[0]2022$ (month/dar/sy/car) • PERMIT NUMBER OF ABANDONED WELL (frany) <u>Wathows</u> • PERMIT NUMBER OF ABANDONED WELL (frany) <u>Wathows</u> • PERMIT NUMBER OF ABANDONED WELL (frany) <u>Wathows</u> • PERSON ABANDONING WELL: Jacob Bolt • OWNER'S NAME: <u>UOY Stanley E</u> • WELL LOCATION: <u>Lactord</u> • WELL IORITINE 3 9.5 3 2 6 9 4 <u>UON CASSON MARCED</u> RORD <u>IOT TOT TOT TOT TOT TOT TOT TOT TOT TOT </u>	MARYLAND DEPARTMENT OF THE ENVIRONMEN 1800 Washington Blvd., Baltimore, M WATED WELL AD AND ONMENT	faryland 21230 (410) 537-3784	ISTRATION	*****
* COUNTY ENVIRONMENTAL AGENCY (contact MDE, WMA if address needed) * WELL OWNER * WELL OWNER * WELL ABANDONED: <u>3</u> [0] 2022 (month/dsy/year) * PERMIT NUMBER OF ABANDONED WELL (if any) * PERMIT NUMBER OF ABANDONED WELL (if any) * PERMIT NUMBER OF ABANDONED WELL: * PERMIT NUMBER OF REPLACEMENT WELL: * PERSON ABANDONING WELL: Jacob Bolt • WELL LOCATION: <u>10000 Solution</u> * UYEE OF WELL BEING ABANDONED: <u>DRINETER DORED</u> * TYPE OF WELL BEING ABANDONED: <u>DRINETER DORED</u> * TYPE OF WELL BEING ABANDONED: <u>DRINETER DORED</u> * TYPE OF CASING: <u>PLASENCE</u> SIZE OF CASING: <u>PLASENCE</u> SIZE OF CASING: <u>PLASENCE</u> NO HAS ANY CASING REMOVED: <u>YES</u> NO * MAS ANY CASING RE	WAILA WELLADANDONWEN F	-SEALING KEFORI FORM	*****	*****
* PERMIT NUMBER OF ABANDONED WELL (if any) * PERMIT NUMBER OF ABANDONED WELL (if any) * PERMIT NUMBER OF REPLACEMENT WELL: * PERSON ABANDONING WELL: $\underline{Jacob Bolt}$ * OWNER'S NAME: $\underline{LOYA STANley E}$ * WELL DRILLER'S LICENSE NUMBER: $\underline{JbO99}$ WELL DRILLER'S LICENSE NUMBER: $\underline{Jb099}$ WELL DRILLER'S LICENSE NUMBER: $\underline{Jb099}$ WELL DRILLER'S LICENSE NUMBER: $\underline{Jb099}$ SITE LOCATION: $\underline{Loxichord}$ * WELL DRILLER'S LICENSE NUMBER: $\underline{Jb099}$ * USE CODE: $\underline{DOMESTIC}$ $\underline{107}$ $\underline{12}$ $\underline{5}$ * USE CODE: $\underline{DOMESTIC}$ $\underline{MUNICIPAL/PUBLIC}$ $\underline{MUNICIPAL/PUBLIC}$ $\underline{MUNICIPAL/PUBLIC}$ * USE CODE: $\underline{DOMESTIC}$ $\underline{MUNICIPAL/PUBLIC}$ MUNICIPA	 COUNTY ENVIRONMENTAL AGENCY (contact MDE, WMA if at WELL OWNER MDE, WATER MANAGEMENT ADMINISTRATION, WELL PROC 	,		
 PERMIT NUMBER OF REPLACEMENT WELL: PERSON ABANDONING WELL: Jacob Bolt OWNER'S NAME: LOYA STATLEY E WELL DRILLER'S LICENSE NUMBER: JOPY CIRCLE: MWD/MSD/MGP(GP) STEE LOCATION: WELL LOCATION: WELL LOCATION: WELL LOCATION: WELL MISTON COUNTY: Harford NEAREST TOWN: EAUSON ADDINESS: Judo PLASON ALLE REAL WELL BRILL BEING ABANDONED: DOTHER (specify) USE CODE: DOMESTIC MUNICIPAL/PUBLIC TTYPE OF WELL BEING ABANDONED: DOTHER (specify) USE CODE: DOMESTIC MUNICIPAL/PUBLIC TTSTOPSERVATION GEOTHER MAL TTSTOPSERVATION STEEL OTHER (specify) SIZE OF CASING: TYPE OF CASING: SIZE OF CASING: MUNICIPAL/PUBLIC STEEL OTHER (specify) SIZE OF CASING: MUNICIPAL/PUBLIC MATERIAL USED SIZE OF CASING: MUNICIPAL/PUBLIC MAS ANY CASING REMOVED? YES NO MAS ANY CASING REMOVED? YES NO	DATE WELL ABANDONED: $3 10 2022$ (1)	month/day/year)		
 PERSON ABANDONING WELL: Jacob Bolt OWNER'S NAME: LOQA STANLY E WELL DRILLER'S LICENSE NUMBER: JED 99 CIRCLE: MWD/MSD/MSD / MSD/MSD / MSD/MSD / MSD/MSD/MSD/MSD/MSD/MSD/MSD/MSD/MSD/MSD/	* PERMIT NUMBER OF ABANDONED WELL (if any)	<u>Unk</u>	nowa	
* OWNER'S NAME: 4044 Stanley E * WELL LOCATION: 4046 Stanley E * WELL LOCATION: 4046 Stanley E * WELL LOCATION: 4046 Stanley E SUBDIVISION: 000 SIGE LOCK — PARCEL <u>b199</u> SUBDIVISION: 000 SIGE LOCK — PARCEL <u>b199</u> SIGE CODE: 000 * USE CODE: 000 0162500 016000 016000 016000 016000 016000 016000 016000 016000 016000 016000 016000 0160000 0160000 0160000 0160000 01600000 01600000 01600000 016000000 0160000000 01600000000 $01600000000000000000000000000000000000$				
* OWNER'S NAME: LOUAL STATING E * WELL LOCATION: Harford COUNTY: Harford NEAREST TOWN: FOULSTON NEAREST TOWN: FOULSTON SUBDIVISION: COUNTY: STREET ADDRESS: 2400 PL/26/2001 (1000 PL/2000 PL/26/2000 PL			and the lot of the lot	099 IGD/(Ten)
* WELL LOCATION: Harford COUNTY: Harford NEAREST TOWN: FOULSTON SUBDIVISION: COO SECTION: LOT: STREET ADDRESS: LOO PILGAGAONYNILE PORA LATITUDE 3 9.53269.44 LOG OF SEALING MATERIAL LONGITUDE 7 6.449712.5 LOG OF SEALING MATERIAL * TYPE OF WELL BEING ABANDONED: JETTED BORED JETTED WISE CODE: MUNICIPAL/PUBLIC INDUSTRIAL FEET OTHER (specify) GEOTHERMAL * TYPE OF CASING: PLASTIC OONCRETE OTHER (specify) * TYPE OF CASING: PLASTIC SIZE OF CASING: PLASTIC MAGA A- Failure to provide the informa result in this form is used in processel in this form	* OWNER'S NAME: LOYA Stanley E			
NEAREST TOWN: FORTSTAN TAX MAP Config LICK: PARCEL DIGG SUBDIVISION: OCC SECTION: I.OT: STREET ADDRESS: LOT: STREET ADDRESS: LOT: LATITUDE 3 9. 5 3 2 6 9 4 LONGITUDE 7 6 . 4 4 7 1 2 5 * TYPE OF WELL BEING ABANDONED: BRILED JETTED BORED HAND DUG OTHER (specify) * * USE CODE: DOMESTIC MUNICIPAL/PUBLIC IRRIGATION GEOTHER (specify) * TYPE OF CASING: * TYPE OF CASING: SIZE OF CASING: PLASTIC CONCRETE OTHER (specify) SIZE OF CASING: PLASTIC DEPTH OF WELL: PEET DEEP WAS ANY CASING REMOVED? YES_NO If yes, length removed, in feet: MCDUID WAS CASING REMOVED? YES_NO MAYANG ANY CASING REMOVED? YES_NO MAYANG ANY CASING REMOVED? YES_NO MAYANG ANY CASING REMOVED? YES_NO MAS CASING REMOVED? YES_NO </td <td>COUNTY: Hartord</td> <td></td> <td>CATION MAP</td> <td>11</td>	COUNTY: Hartord		CATION MAP	11
LATITUDE 3 9 9 5 7 6 9 4 1<	NEAREST TOWN: <u>FOUISTON</u> TAX MAP <u>0041</u> BLOCK <u>PARCEL 0199</u> SUBDIVISION: <u>0000</u> SECTION: <u>LOT:</u> STREET ADDRESS: <u>2400 PLCASANTYILLE ROAD</u>	TFails		easonnitefa
* TYPE OF WELL BEING ABANDONED: DRILLED JETTED HAND DUG * DORED JETTED HAND DUG * USE CODE: DOMESTIC MUNICIPAL/PUBLIC IRRIGATION MUNICIPAL/PUBLIC IRRIGATION * USE CODE: DOMESTIC MUNICIPAL/PUBLIC * TST/OBSERVATION GEOTHERMAL * TYPE OF CASING: PLASTIC	LATITUDE 39.532694		7-11 1	12
* TYPE OF WELL BEING ABANDONED: DRILLED JETTED BORED JETTED BORED JETTED BORED JETTED BORED BORED JETTED BORED BORED BORE OTHER (specify) FROM TO Cement Bentonitt O GROWT * USE CODE: DOMESTIC MUNICIPAL/PUBLIC IRRIGATION GEOTHERMAL CONCRETE DOTHER (specify) MATERIAL USED SIZE OF CASING: CONCRETE DITABLE OTHER (specify) 30 SIZE OF CASING: SIZE OF CASING: CONCRETE DEEP WAS ANY CASING REMOVED? If yes, length removed, in feet: WAS CASING REMOVED? WAS CASING REMOVED? WAS CASING REPPED OR PERFORATED? WAS CASING REPORTED OR DEPERFORATED? WAS CASING REPPED OR PERFORATED? WAS CASING REPPED OR PERFORATED? WAS CASING REPPED OR PERFORATED? WAS CASING REPORTED OR PERFORAT		LOG OF SEAI		
* TYPE OF WELL BEING ABANDONED: DRILLEDIETTEDBOREDIETTEDBOREDIETTEDAND DUG * USE CODE:DOMESTICNUNICIPAL/PUBLICIRRIGATIONGEOTHERMALTESTOBSERVATIONGEOTHERMALTESTOBSERVATIONGEOTHERMALNON TPENS SECONCRETEPLASTICOTHER (specify) VOLUME OF MATERIAL USED * TYPE OF CASING:PLASTICOTHER (specify)		MATERIAL	FI	EET
DRILLED JETTED BORED JETTED JETTED BORED JETTED JETTED JETTED JETTED JETTEST/OBSERVATION GEOTHERMAL VOLUME OF MATERIAL USED * TYPE OF CASING: STEEL JET DELEP WAS CASING REMOVED? YES NO If yes, length removed, in feet: WAS CASING REPPED OR PERFORATED? YES NO MASTER WELL DRILLER OR SUPERVISING SANITARIAN LICENSE#			FROM	TO
* USE CODE: DOMESTIC MUNICIPAL/PUBLIC RIGATION ROUTPEND TEST/OBSERVATION GEOTHERMAL TEST/OBSERVATION GEOTHERMAL TEST/OBSERVATION GEOTHERMAL TEST/OBSERVATION GEOTHERMAL TOPEOF CASING: PLASTIC CONCRETE OTHER (specify) SIZE OF CASING: INCHES IN DIAMETER DEPTH OF WELL: FEET DEEP WAS ANY CASING REMOVED? YESNO If yes, length removed, in feet: YESNO MAS CASING REPPED OR PERFORATED? YESNO MAS CASING RIPPED OR PERFORATED? YESNO SIGNATURE-MASTER/WELL DRILLER OR SUPERVISING SANITARIAN LICENSE#	DRILLED JETTED BORED HAND DUG		0	30
 TYPE OF CASING: 	DOMESTICMUNICIPAL/PUBLIC IRRIGATIONINDUSTRIAL TEST/OBSERVATIONGEOTHERMAL			
STEEL PLASTIC CONCRETE OTHER (specify) SIZE OF CASING: INCHES IN DIAMETER DEPTH OF WELL: O O EET DEEP WAS ANY CASING REMOVED? YESNO If yes, length removed, in feet:				
SIZE OF CASING:	STEELPLASTIC	3	ft.3	
SIGNATURE-MASTER/WELL DRILLER OR SUPERVISING SANITARIAN LICENSE# MWD/ MSD / MGS 3 16 2022	SIZE OF CASING:INCHES IN DIAMETER DEPTH OF WELL: <u>30</u> FEET DEEP WAS ANY CASING REMOVED?YESNO If yes, length removed, in feet:	Maryland Code, persona is used in processing this 26.04.04. Failure to prov this form not being proce inspect, amend, or correc Department of the Enviro Maryland Public Informa made available on the Int is subject to inspection of by the public and other p	l info requested on form pursuant to d ide the info may re ssed. You have the this form. The M onment is subject to ation Act. This form ternet via MDE's w r copying, in whok governmental ager	this form COMAR soult in right to aryland to the n may be vebsite and e or in part,
	SIGNATURE-MASTER/WELL DRILLER OR SUPERVISING SANITARIAN LICENSE#	CIRCLE ONE		ATE O

MARYLAND DEPARTMENT OF THE ENVIRONMENT 1800 Washington Blvd., Baltimore, Ma WATER WELL ABANDONMENT-S	ryland 21230 (410) 537-3784	IISTRATION	**************
SUBMIT COPIES OF COMPLETED FORM TO: * COUNTY ENVIRONMENTAL AGENCY (contact MDE, WMA if adding well OWNER * WELL OWNER * MDE, WATER MANAGEMENT ADMINISTRATION, WELL PROG DATE WELL ABANDONED: 3 10 2022 (mm)	RAM		
PERMIT NUMBER OF ABANDONED WELL (if any)	ionth/day/year)	Known	
 * PERMIT NUMBER OF REPLACEMENT WELL: 			
* PERSON ABANDONING WELL: Jacob Bolt v	VELL DRILLER'S LICENSE N CIRCLE:	UMBER: JG	10099
* OWNER'S NAME: Lloyd Stanley E		CATION MAP	A de
* WELL LOCATION: COUNTY: <u>Harford</u> NEAREST TOWN: <u>Fallston</u> TAX MAP <u>OUT</u> BLOCK <u>PARCEL OIG9</u> SUBDIVISION: <u>OOO</u> SECTION: <u>LOT</u> STREET ADDRESS: <u>Z400 P[casanty4]c Read</u> LATITUDE 39.532611	·mweb Faleston R		Prasamuille Par.
LONGITUDE 7 6. 446942	LOG OF SEA	LING MATERIA	L
	MATERIAL	FI	EET
		FROM	ТО
* TYPE OF WELL BEING ABANDONED: DRILLEDJETTED BOREDHAND DUG OTHER (specify)	Cement Bentonite GROUT	0	50
* USE CODE: DOMESTICMUNICIPAL/PUBLIC IRRIGATIONINDUSTRIAL TEST/OBSERVATIONGEOTHERMAL	GROW		
monitoring	VOLUME OF N	MATERIAL USED	
* TYPE OF CASING: STEELPLASTIC CONCRETEOTHER (specify)	Pursuant to § 10-624 of t Maryland Code, persona	l info requested on	this form
SIZE OF CASING: <u>H</u> INCHES IN DIAMETER DEPTH OF WELL: <u>50</u> FEET DEEP WAS ANY CASING REMOVED? <u>YES</u> NO If yes, length removed, in feet: <u>YES</u> NO	is used in processing this 26.04.04. Failure to prov this form not being proce inspect, amend, or correc Department of the Enviro Maryland Public Informa made available on the Ind is subject to inspection on by the public and other g protected by federal or S	ide the info may re essed. You have the t this form. The Ma onment is subject to tion Act. This form ernet via MDE's w r copying, in whole overnmental agen	sult in right to aryland o the n may be ebsite and or in part,
SIGNATURE-MASTER WELL DRILLER OR SUPERVISING SANITARIAN LICENSE#	MWD / MSD / M CIRCLE ONE		

1800 Washington Blvd., Baltime	MENT, WATER MANAGEMENT ADMIN ore, Maryland 21230 (410) 537-3784 ENT-SEALING REPORT FORM	VISTRATION	****
SUBMIT COPIES OF COMPLETED FORM TO: * COUNTY ENVIRONMENTAL AGENCY (contact MDE, WMA * WELL OWNER * MDE, WATER MANAGEMENT ADMINISTRATION, WELL F DATE WELL ABANDONED: 3/W/2022			2
 PERMIT NUMBER OF ABANDONED WELL (if any) 		KNOWA	
* PERMIT NUMBER OF REPLACEMENT WELL:			
* PERSON ABANDONING WELL TOOD BOLT * OWNER'S NAME: Houg Stanley 9,	WELL DRILLER'S LICENSE N CIRCLE:	UMBER: MWD / MSD / N	MGD
* WELL LOCATION:		CATION MAP	
COUNTY: TAR Ded NEAREST TOWN: TAX MAP OF BLOCK PARCEL 0199 SUBDIVISION: 0000 SECTION: LOT: 1	Emuilde Failston	Roas (canopy	untiville Red.
LATITUDE 39.532744	- \ \	2-11	Please
LONGITUDE 76.447283	LOG OF SEA	LING MATERIA	L
			EET
	MATERIAL	FROM	ТО
* TYPE OF WELL BEING ABANDONED:			
 DRILLEDJETTEDHAND DUGOTHER (specify)HAND DUGHAND DUG	Cement Bentonito Geout	0	190
DRILLEDJETTED BOREDHAND DUG OTHER (specify) USE CODE: DOMESTICMUNICIPAL/PUBLIC	URBIN	Ó MATERIAL USED	
DRILLED JETTED BORED HAND DUG OTHER (specify) HAND DUG OTHER (specify) HAND DUG OTHER (specify) HAND DUG IRRIGATION HIDUSTRIAL INDUSTRIAL INDUSTRIAL GEOTHERMAL TEST/OBSERVATION GEOTHERMAL MONITORING TYPE OF CASING: PLASTIC	URBIN	O MATERIAL USED	
<pre> DRILLEDJETTED</pre>	VOLUME OF N	he State Govt. Artil linfo requested on form pursuant to C de the info may re- ssed. You have the t this form. The Ma mment is subject to tion Act. This form ernet via MDE's we copying, in whole overumental agent	cle of the this form COMAR sult in right to aryland the may be ebsite and or in part
<pre> DRILLEDIETTEDHAND DUG OTHER (specify)HAND DUG OTHER (specify)HAND DUG OTHER (specify)HAND DUG OTHER (specify)HAND DUG IRRIGATIONINDUSTRIAL</pre>	VOLUME OF M VOLUME OF M 38 Pursuant to § 10-624 of t Maryland Code, personal is used in processing this 26.04.04. Failure to provi this form not being proce inspect, amend, or correc Department of the Enviro Maryland Public Informa made available on the Inti is subject to inspection or by the public and other g protected by federal or St MWD / MSD / M	he State Govt. Artil info requested on form pursuant to C ide the info may res ssed. You have the t this form. The Ma mment is subject to tion Act. This form ernet via MDE's w copying, in whole overnmental agend tate Law.	cle of the this form COMAR sult in right to aryland the may be ebsite and or in part, cies, if not

MARYLAND DEPARTMENT OF			ISTRATION	
1800 Washington Blvd., Baltimore, Maryland 21230 (410) 537-3784				
WALEK WE	LL ABANDONMEN I-SE.	ALING REPORT FORM	*****	*****
SUBMIT COPIES OF COMPLETED FORM TO: * COUNTY ENVIRONMENTAL AGENCY (cont * WELL OWNER				
* MDE, WATER MANAGEMENT ADMINISTRA	,	AM		
DATE WELL ABANDONED: 31020	(mor	nth/day/year)		
* PERMIT NUMBER OF ABANDONED WELL	(if any)	Unter	IONA	
* PERMIT NUMBER OF REPLACEMENT WEL	L:			
11-1 Abonia		ELL DRILLER'S LICENSE NU CIRCLE:]	JMBER: <u> </u>	0099 1GD/800
* OWNER'S NAME: Lloyd Stanler	E	SITE LOO	CATION MAP	
* WELL LOCATION: COUNTY: <u>Harford</u> NEAREST TOWN: <u>Failston</u> TAX MAP <u>OOH1</u> BLOCK PARCEL SUBDIVISION: <u>OOOO</u> SECTION: <u>LOT: 1</u> STREET ADDRESS: <u>2400 PleasantVii</u>	le Road	Failston R. mwg r	1	heasantnille
LATITUDE 39.53224			1 miles	101
LONGITUDE 7 6. 4 4 7 0 80	<u>}</u>	LOG OF SEAI	LING MATERIA	L
		MATERIAL	FI	BET
			FROM	ТО
IRRIGATIONINDUSTR	AL/PUBLIC IAL	Cement Bentonite Gaout	0	35
X TEST/OBSERVATIONGEOTHEN	RMAL	VOLUME OF N	MATERIAL USED	
* TYPE OF CASING:			5 ft 3	
STEELPLASTIC CONCRETEOTHER (s	necify)		15 FT.	
SIZE OF CASING: <u>H</u> INCHES IN DIAMETE DEPTH OF WELL: <u>35</u> FEET DEEP WAS ANY CASING REMOVED? <u>YES</u> NO If yes, length removed, in feet: <u></u>	ER .	Pursuant to § 10-624 of t Maryland Code, persona is used in processing this 26.04.04. Failure to prov this form not being proce inspect, amend, or correc Department of the Enviro Maryland Public Informa made available on the Inf is subject to inspection of by the public and other g protected by federal or S	I info requested on form pursuant to C ide the info may re- essed. You have the ct this form. The M comment is subject to ation Act. This form ternet via MDE's w r copying, in whole governmental agen	this form COMAR sult in right to aryland o the a may be vebsite and or in part,
WAS CASING RIPPED OR PERFORATED? YE	M60 110	MWD MSD / M CIRCLE ONE		TE CO

ORIGINAL

MARYLAND DEPARTMENT OF THE ENVIRO 1800 Washington Blvd., Baltin WATER WELL ABANDON	nore, Maryland 21230 (410)	537-3784	ATION	**************************************
SUBMIT COPIES OF COMPLETED FORM TO: * COUNTY ENVIRONMENTAL AGENCY (contact MDE, WM * WELL OWNER * MDE, WATER MANAGEMENT ADMINISTRATION, WELL DATE WELL ABANDONED: 3 * PERMIT NUMBER OF ABANDONED WELL (if any)	,	UAKNO	WJ_	
* PERMIT NUMBER OF REPLACEMENT WELL:			<u></u>	
* PERSON ABANDONING WELL: Jacob Bolt * OWNER'S NAME: Loyd Stanley E	WELL DRILLER	S LICENSE NUMBE CIRCLE: <u>MWD</u>) / MSD / M	
* WELL LOCATION: COUNTY: Harford		SITE LOCATIO		
NEAREST TOWN: <u>FAUSTON</u> TAX MAP <u>00H</u> BLOCK <u>PARCEL 0199</u> SUBDIVISION: <u>0000</u> SECTION: <u>LOT:</u> STREET ADDRESS: <u>2400</u> <u>Pleasantville</u> Road LATITUDE 39.532272		Faulston Ra (MWII Can	Pleasontville	
LONGITUDE 7 6 . 4 46 9 27		LOG OF SEALING	MATERIA	L
			ED	PT 1
	MAT	FRIAT	FE	ET
	MAT	ERIAL	FROM	TO
 * TYPE OF WELL BEING ABANDONED: DRILLEDJETTED BOREDHAND DUG OTHER (specify) * USE CODE: DOMESTICMUNICIPAL/PUBLIC IRRIGATIONINDUSTRIAL 				
DRILLED JETTED BORED HAND DUG OTHER (specify) USE CODE:		nt tonite out	FROM	то
 DRILLED JETTED BORED HAND DUG OTHER (specify) HAND DUG * USE CODE: DOMESTIC MUNICIPAL/PUBLIC IRRIGATION INDUSTRIAL TEST/OBSERVATION GEOTHERMAL * TYPE OF CASING: 		·	FROM	то
DRILLEDJETTEDHAND DUGOTHER (specify)HAND DUGHAND DUG	Ceme Ben GR Pursua Maryla is used 26.04.0 this for inspect Departs Maryla a made a is subje by the	nt tonite out	FROM FROM RIAL USED 7.3 the Govt. Artii requested on pursuant to C pursuant to C pursu	TO 35 cle of the this form COMAR sult in right to rryland the may be ebsite and or in part,
 DRILLED JETTED HAND DUG OTHER (specify)	Ceme Ben GR Pursua Maryla is used 26.04.0 this for inspect Departu Maryla made a is subje by the protecta	VOLUME OF MATE 1.75 f to $10-624$ of the Stand 1.75 f and Code, personal inform 1.75 f 1.75 f 1.75 f 1.75 f and Code, personal inform 1.75 f 1.75 f	FROM FROM RIAL USED 7.3 the Govt. Artii requested on pursuant to C pursuant to C pursu	TO 35 cle of the this form COMAR soult in right to rryland the may be ebsite and or in part, cies, if not

1800 Washington Blvc	VVIRONMENT, WATER MANAGEMENT ADMINIS , Baltimore, Maryland 21230 (410) 537-3784 NDONMENT-SEALING REPORT FORM	STRATION
WAIER WELL AD/	NDONMENT-SEALING KETOKI FORM	*****
SUBMIT COPIES OF COMPLETED FORM TO:*COUNTY ENVIRONMENTAL AGENCY (contact MI*WELL OWNER*MDE, WATER MANAGEMENT ADMINISTRATION		
2/10/000		
DATE WELL ABANDONED:	(month/day/year)	
* PERMIT NUMBER OF ABANDONED WELL (if any)	Unkn	10101+ 10101+
* PERMIT NUMBER OF REPLACEMENT WELL:		
* PERSON ABANDONING WELL: Jacob Bo		MBER: 160099 MWD / MSD / MGD / KD
* OWNER'S NAME: Hoyd Stanley		CATION MAP
* WELL LOCATION: Harford COUNTY: Harford NEAREST TOWN: Faison TAX MAP 0047 BLOCK - PARCEL 019	- F	austoned. J. MA
SUBDIVISION:	pad muiz	Kanopy 1
LATITUDE 39.532232		7-11 [P-]
LONGITUDE 7 6 . 4 4 6 9 27	LOG OF SEAL	ING MATERIAL
	MATERIAL	FEET
		FROM TO
* TYPE OF WELL BEING ABANDONED: DRILLEDJETTED BOREDHAND DUG OTHER (specify)	Cement Bentonite Geout	0 35
* USE CODE: DOMESTICMUNICIPAL/PU IRRIGATIONINDUSTRIAL TEST/OBSERVATIONGEOTHERMAL	BLIC	
\bigcirc		AATERIAL USED
* TYPE OF CASING: STEELPLASTIC CONCRETEOTHER (specify)	1.75 ft.	
SIZE OF CASING:INCHES IN DIAMETER DEPTH OF WELL:SFEET DEEP WAS ANY CASING REMOVED?YESNO If yes, length removed, in feet: WAS CASING RIPPED OR PERFORATED?YESN	Maryland Code, personal is used in processing this 26.04.04. Failure to provi this form not being proces inspect, amend, or correct Department of the Enviro Maryland Public Informat made available on the Inte is subject to inspection or by the public and other g protected by federal or St	ssed. You have the right to t this form. The Maryland onment is subject to the tion Act. This form may be ernet via MDE's website and copying, in whole or in part, overnmental agencies, if not
() RIMMA	hace 12 C	3/11/2012
SIGNATURE-MASTER WELL DRILLER OR SUPERVISING SANITARIA	MGD110 I LICENSE# ORIGINAL	DATE DATE

MARYLAND DEFARIMENT OF THE ENVIRONMI 1800 Washington Blvd., Baltimore	ENT, WATER MANAGEMENT ADMIN , Maryland 21230 (410) 537-3784	ISTRATION	****
WATER WELL ABANDONMEN	NT-SEALING REPORT FORM	****	*****
SUBMIT COPIES OF COMPLETED FORM TO: * COUNTY ENVIRONMENTAL AGENCY (contact MDE, WMA if * WELL OWNER * MDE, WATER MANAGEMENT ADMINISTRATION, WELL PR	,		
DATE WELL ABANDONED: 3 10 2022	(month/day/year)		
* PERMIT NUMBER OF ABANDONED WELL (if any)		lnovin	
* PERMIT NUMBER OF REPLACEMENT WELL:			
* PERSON ABANDONING WELL: Jacob Bolt	WELL DRILLER'S LICENSE N CIRCLE:	UMBER: <u> </u>	50099 1GD(06D)
* OWNER'S NAME: Lloyd Stanley E	SITE LO	CATION MAP	
* WELL LOCATION: COUNTY: Harford NEAREST TOWN: Failston TAX MAP 047 BLOCK - PARCEL 0199 SUBDIVISION: DOGO SECTION: LOT: LOT: STREET ADDRESS: 2400 Pleasantralie Poad	Failston musis	Road	easentmillered.
LATITUDE 39.532281		7-117 1	1
LONGITUDE 7 6. 4 4 7 0 9 9	LOG OF SEA	LING MATERIA	L
		1	
	MATERIAL	FI	EET
	MATERIAL	FI FROM	EET TO
* TYPE OF WELL BEING ABANDONED: DRILLEDJETTED BOREDHAND DUG OTHER (specify)	Cement Bentonito		
 DRILLEDJETTEDHAND DUGOTHER (specify)HAND DUGHAND DUG	Cement Bentonite Goat.	FROM	то 35
DRILLED JETTED BOREDHAND DUG OTHER (specify) USE CODE: DOMESTICMUNICIPAL/PUBLIC IRRIGATIONINDUSTRIAL TEST/OBSERVATIONGEOTHERMAL MONICIPAL/PUBLIC	Cement Bentonite Goat. VOLUME OF I	FROM	то 35
DRILLEDJETTEDJETTEDBOREDHAND DUGHAND DUG	Cement Bentonite Goat.	FROM	то 35
DRILLED JETTED BORED HAND DUG OTHER (specify) HAND DUG * USE CODE: DOMESTIC MUNICIPAL/PUBLIC IRRIGATION INDUSTRIAL TEST/OBSERVATION GEOTHERMAL * TYPE OF CASING: STEEL PLASTIC CONCRETE OTHER (specify) SIZE OF CASING: PLASTIC SIZE OF CASING: OTHER (specify) SIZE OF CASING: PLASTIC OTHER (specify) OTHER (specify) SIZE OF CASING: NO Yes, length removed, in feet: NO If yes, length removed, in feet: NO WAS CASING RIPPED OR PERFORATED? YES_NO	Cement Bentonite Goat. VOLUME OF I	FROM FROM MATERIAL USED 4.3 the State Govt. Art 1 info requested on 5 form pursuant to C ide the info may re essed. You have the tot this form. The M comment is subject to ation Act. This form ternet via MDE's w ternet via MDE's w to ropying, in whole governmental agen tate Law.	TO 35 icle of the this form COMAR sult in right to aryland o the n may be vebsite and o or in part.

***	MARYLAND DEPARTMENT OF THE ENVIRONME 1800 Washington Blvd., Baltimore, WATER WELL ABANDONMEN	Maryland 21230 (410) 537-3784	ISTRATION	*******
*** SU * *	BMIT COPIES OF COMPLETED FORM TO: COUNTY ENVIRONMENTAL AGENCY (contact MDE, WMA if WELL OWNER MDE, WATER MANAGEMENT ADMINISTRATION, WELL PR	<i>,</i>	*****	*****
DA	re well abandoned: 3 10 2022	_(month/day/year)		
*	PERMIT NUMBER OF ABANDONED WELL (if any)	UAK	nowa	
*	PERMIT NUMBER OF REPLACEMENT WELL:		()	
*	PERSON ABANDONING WELL: Jacob Bolt OWNER'S NAME: Lloyd Stanley E	WELL DRILLER'S LICENSE NU CIRCLE: 1	JMBER: JMBER: MWD / MSD / M	2099 1GD (JGD)
	WELL OCATION:	- SITE LOO	CATION MAP	
*	WELL LOCATION: Harford COUNTY: Harford NEAREST TOWN: Failston TAX MAPOOLT BLOCK PARCEL 0199 SUBDIVISION: LOT: STREET ADDRESS: 2400 Pleasantrille Road LATITUDE 39.532 357	Failston R Failston R Failston R	anopy [771]	Pleasantille Rd.
	LONGITUDE 7 6 . 4 46 9 7 1	LOG OF SEAL	LING MATERIA	I.
			1	EET
		MATERIAL	FROM	то
*	TYPE OF WELL BEING ABANDONED: DRILLED JETTED BORED HAND DUG OTHER (specify) USE CODE: MUNICIPAL/PUBLIC	Cement Bentoniite Grout	0	19.5
	IRRIGATION INDUSTRIAL TEST/OBSERVATION GEOTHERMAL			
	monitoring	VOLUME OF N	MATERIAL USED	
*	TYPE OF CASING:PLASTIC	1.95	ft 3	
	OTHER (specify)	Pursuant to § 10-624 of a Maryland Code, persona is used in processing this 26.04.04. Failure to prov	l info requested on form pursuant to (this form
	OF CASING:INCHES IN DIAMETER	this form not being proce inspect, amend, or correc	essed. You have the this form. The M	e right to aryland
DEP	TH OF WELL: 19.5 FEET DEEP	Department of the Enviro Maryland Public Informa made available on the Int	tion Act. This form	n may be
	ANY CASING REMOVED? YES NO	is subject to inspection of by the public and other a protected by federal or S	copying, in whole overnmental ager	or in part,
WAS	CASING RIPPED OR PERFORATED? YES NO	0))0 (MWD/ MSD/ M	ics Bluel	1422-
SIGN	ATURE-MASTER WELL DRILLER OR SUPERVISING SANITARIAN LICENSE		D	ATE O

MARYLAND DEPARTMENT OF THE ENVIRONMEN 1800 Washington Blvd., Baltimore, N WATER WELL ABANDONMENT	Maryland 21230 (410) 537-3784	ISTRATION	*****
SUBMIT COPIES OF COMPLETED FORM TO: * COUNTY ENVIRONMENTAL AGENCY (contact MDE, WMA if a * WELL OWNER * MDE, WATER MANAGEMENT ADMINISTRATION, WELL PRO DATE WELL ABANDONED: 3/10/2022	GRAM		
	(month/day/year)	nows	
* PERMIT NUMBER OF ABANDONED WELL (if any)			
 * PERMIT NUMBER OF REPLACEMENT WELL: * PERSON ABANDONING WELL: Jacob Bolt 	WELL DRILLER'S LICENSE NU	JMBER: CO MWD / MSD / M	
* OWNER'S NAME: Lloyd Stanley E		CATION MAP	
* WELL LOCATION: <u>Harford</u> NEAREST TOWN: <u>FallSton</u> TAX MAP <u>0047</u> BLOCK <u>PARCEL 0199</u> SUBDIVISION: <u>0000</u> SECTION: <u>LOT: 1</u> STREET ADDRESS: <u>2400 Pleasent Alle Read</u> LATITUDE 39.532 201	Failstor HWA		
LONGITUDE 76.447155	LOG OF SEAL	LING MATERIA	L
	MATERIAL	FE	ET
		FROM	ТО
 TYPE OF WELL BEING ABANDONED: DRILLEDJETTED BOREDHAND DUG OTHER (specify) 	Cement Bentonito Greaut	0	7
* USE CODE: DOMESTICMUNICIPAL/PUBLIC IRRIGATIONINDUSTRIAL TEST/OBSERVATIONGEOTHERMAL			
Monitoling		MATERIAL USED	
* TYPE OF CASING: STEELPLASTIC CONCRETEOTHER (specify)	0.35 Pursuant to § 10-624 of Maryland Code, persona is used in processing this	I info requested on form pursuant to C	this form COMAR
SIZE OF CASING: INCHES IN DIAMETER DEPTH OF WELL: FEET DEEP WAS ANY CASING REMOVED?YES NO	26.04.04. Failure to prov this form not being proce inspect, amend, or correc Department of the Envire Maryland Public Informa made available on the Ini is subject to inspection of	ide the info may re essed. You have the t this form. The Ma onment is subject to ation Act. This form ternet via MDE's w r copying, in whole	sult in right to aryland o the 1 may be ebsite and or in part,
If yes, length removed, in feet:	by the public and other s protected by federal or S	governmental agen	cies, if not
WAS CASING RIPPED OR PERFORATED? YES NO MGN SIGNATURE-MASTER WELL DRILLER OR SUPERVISING SANITARIAN LICENSE#	CIRCLE ONE		022 😯

MARYLAND DEPARTMENT OF THE EN			ISTRATION	
*****************	*****	nd 21230 (410) 537-3784	*****	******
WATER WELL ABAN	DONMENT-SEA	LING REPORT FORM	************	******
SUBMIT COPIES OF COMPLETED FORM TO:*COUNTY ENVIRONMENTAL AGENCY (contact MDE*WELL OWNER*MDE, WATER MANAGEMENT ADMINISTRATION, W		,		
DATE WELL ABANDONED: 3/10/2022				
DATE WELL ABANDONED: J to 100 V	(mon	h/day/year)		
* PERMIT NUMBER OF ABANDONED WELL (if any)		Un	Known	
* PERMIT NUMBER OF REPLACEMENT WELL:				
* PERSON ABANDONING WELL: Jacob B	WE WE	LL DRILLER'S LICENSE NU CIRCLE: 1	JMBER: JG MWD / MSD / M	10099
* OWNER'S NAME: Lloyd Stanley E				000
* WELL LOCATION:		SHELOC	CATION MAP	11
COUNTY: <u>Harford</u> NEAREST TOWN: Failston		Fallston	Road	- F
TAX MAP <u>0047</u> BLOCK <u>PARCEL 0199</u> SUBDIVISION: <u>20000</u>		Cor		12
SECTION:LOT:			Canopy	Armh
STREET ADDRESS: 2400 Pleasantiller	<u>a.</u>	HAN B 1	1	CAS
LATITUDE 39.532216	1	X	17-11	R
LONGITUDE 7 6 . 4 4 7 0 9 6		LOG OF SEAL	ING MATERIA	L
		MATERIAL	FE	EET
			FROM	то
* TYPE OF WELL BEING ABANDONED: JETTED BOREDHAND DUG OTHER (specify)		Cement Bentonita Grout	0	7
* USE CODE: DOMESTICMUNICIPAL/PUBL IRRIGATIONINDUSTRIAL TEST/OBSERVATIONGEOTHERMAL	IC	GROUT		~
Monitoring		VOLUME OF N	ATERIAL USED	
* TYPE OF CASING: STEELPLASTIC		0.35 At.	3	
CONCRETEOTHER (specify) SIZE OF CASING:INCHES IN DIAMETER DEPTH OF WELL:FEET DEEP WAS ANY CASING REMOVED?YESNO If yes, length removed, in feet: WAS CASING RIPPED OR PERFORATED?YESNO		Pursuant to § 10-624 of t Maryland Code, personal is used in processing this 26.04.04. Failure to provi this form not being proce inspect, amend, or correct Department of the Enviro Maryland Public Informa made available on the Intu- is subject to inspection or by the public and other g protected by federal or St	info requested on form pursuant to C de the info may re- ssed. You have the t this form. The Ma nment is subject to tion Act. This form renet via MDE's w copying, in whole overnmental agen	this form COMAR sult in right to ryland the may be ebsite and or in part,
- fr. Min	MGDI		GS 3/16/20	22 8
SIGNATURE-MASTER WELLORILLER OR SUPERVISING SANITARIAN	LICENSE# ORIGINAL	CIRCLE ONE	DA	TE

MARYLAND DEPARTMENT OF THE ENVIRONMENT, W 1800 Washington Blvd., Baltimore, Mary		ISTRATION	
**************************************	ALING REPORT FORM	******	******
***************************************	****	*****	******
SUBMIT COPIES OF COMPLETED FORM TO: * COUNTY ENVIRONMENTAL AGENCY (contact MDE, WMA if addressed with the second			
310/200			
DATE WELL ABANDONED: 10 2022 (mon	nth/day/year)		
* PERMIT NUMBER OF ABANDONED WELL (if any)	Unk	nowa	
* PERMIT NUMBER OF REPLACEMENT WELL:			
	ELL DRILLER'S LICENSE NI CIRCLE:	JMBER: <u>JG</u> MWD / MSD / M	D099 IGD (74)
* OWNER'S NAME: Loyd Stanley E		CATION MAP	000
* WELL LOCATION: + + a chood	SHELO	1	
NEAREST TOWN: Failston	Failston	Rd.	à t
TAX MAP <u>0047</u> BLOCK <u>PARCEL 0 (99</u> SUBDIVISION: 0000	170		ville
SECTION: LOT: LOT: STREET ADDRESS: 2400 Pleasanty IIIe Road	Attiva E	anopy	lup
LATITUDE 39.532-173		7-117	Pleasantville
LONGITUDE 7 6 . 4 4 7 0 6 7	LOG OF SEA	LING MATERIA	L
		FE	ET
	MATERIAL	FROM	то
* TYPE OF WELL BEING ABANDONED: DRILLED JETTED BORED HAND DUG OTHER (specify)	Cement Bentonite Grout	0	7
* USE CODE: DOMESTICMUNICIPAL/PUBLIC IRRIGATIONINDUSTRIAL TEST/OBSERVATIONGEOTHERMAL MONITPRING			
• •		MATERIAL USED	
* TYPE OF CASING: STEELPLASTIC	0.35	ft.3	
CONCRETEOTHER (specify) SIZE OF CASING: INCHES IN DIAMETER	Pursuant to § 10-624 of Maryland Code, persona is used in processing this	l info requested on form pursuant to (this form COMAR
DEPTH OF WELL: 7FEET DEEP WAS ANY CASING REMOVED? YES NO If yes, length removed, in feet:	26.04.04. Failure to prov this form not being proce inspect, amend, or correc Department of the Envire Maryland Public Informa made available on the Int is subject to inspection of by the public and other g protected by federal or S	essed. You have the ext this form. The Ma conment is subject to tation Act. This form ternet via MDE's w r copying, in whole governmental agen itate Law.	right to aryland o the a may be ebsite and or in part, cies, if not
DEPTH OF WELL: 7_FEET DEEP WAS ANY CASING REMOVED? YES NO If yes, length removed, in feet: YES NO WAS CASING RIPPED OR PERFORATED? YES NO	this form not being proce inspect, amend, or correc Department of the Enviro Maryland Public Informa made available on the Ini is subject to inspection or by the public and other a protected by federal or S	essed. You have the ext this form. The Ma conment is subject to tation Act. This form ternet via MDE's w r copying, in whole governmental agen itate Law.	right to aryland o the a may be ebsite and or in part, cies, if not
DEPTH OF WELL: 7FEET DEEP WAS ANY CASING REMOVED? YES NO If yes, length removed, in feet:	this form not being proce inspect, amend, or correc Department of the Envire Maryland Public Informa made available on the Int is subject to inspection of by the public and other g protected by federal or S	essed. You have the est this form. The Ma comment is subject to ation Act. This form ternet via MDE's w r copying, in whole governmental agen itate Law. $\frac{3/(16/20.0000)}{100000000000000000000000000000000$	right to aryland o the a may be ebsite and or in part, cies, if not

MARYLAND DEPARTMENT OF THE ENVIRONMEN 1800 Washington Blvd., Baltimore, N WATER WELL ABANDONMENT	Maryland 21230 (410) 537-3784	ISTRATION	******
SUBMIT COPIES OF COMPLETED FORM TO: * COUNTY ENVIRONMENTAL AGENCY (contact MDE, WMA if a * WELL OWNER * MDE, WATER MANAGEMENT ADMINISTRATION, WELL PRO DATE WELL ABANDONED: 3/10/2022	GRAM	******	****
PERMIT NUMBER OF ABANDONED WELL (if any)	(month/day/year)		
* PERMIT NUMBER OF REPLACEMENT WELL:			
* PERSON ABANDONING WELL: Jacob Bolt * OWNER'S NAME: Lloyd Stanley E	WELL DRILLER'S LICENSE NU CIRCLE:	JMBER: <u>J60</u> MWD / MSD / M	
* OWNER STRAIME	SITE LOO	CATION MAP	
* WELL LOCATION: COUNTY: <u>Harford</u> NEAREST TOWN: <u>Fall Ston</u> TAX MAP <u>OH</u> BLOCK <u>PARCEL 0199</u> SUBDIVISION: <u>COOO</u> SECTION: <u>LOT:</u> STREET ADDRESS: <u>2400 PlcaSantville</u> Road LATITUDE 39.532653	Failston)	Pleasant ville fed.
LONGITUDE 7 6. 4 4 7 1 2 2	LOG OF SEAL	LING MATERIA	I.
LONGHUDE $T \subseteq I \subseteq I \subseteq I$	Edd of blitt		2
		FF	ET
	MATERIAL	FE	TO
* TYPE OF WELL BEING ABANDONED: DRILLEDJETTED BOREDHAND DUG OTHER (specify)			
DRILLEDJETTED MOREDHAND DUG OTHER (specify) USE CODE: DOMESTICMUNICIPAL/PUBLIC IRRIGATIONINDUSTRIAL TEST/OBSERVATIONGEOTHERMAL	MATERIAL Cement Bentonito GROUT		то
DRILLEDJETTED BOREDHAND DUG OTHER (specify) USE CODE: DOMESTICMUNICIPAL/PUBLIC IRRIGATIONINDUSTRIAL	Cement Bentonito Grout		то 19
 DRILLEDJETTEDHAND DUGOTHER (specify)HAND DUGOTHER (specify) * USE CODE:DOMESTICMUNICIPAL/PUBLICIRRIGATIONINDUSTRIALINDUSTRIALINDUSTRIALINDUSTRIALGEOTHERMALGEOTHERMAL * TYPE OF CASING:PLASTICPLASTIC 	Cement Bentonito Grout	FROM	то 19
 DRILLEDJETTEDHAND DUGOTHER (specify)	Cement Bentonite Geout Volume of N	FROM FROM MATERIAL USED 3 the State Govt. Arti 1 info requested on 5 form pursuant to C ide the info may re essed. You have the ct this form. The Ma onment is subject to ation Act. This form ternet via MDE's w r copying, in whole governmental agen	TO IQ IQ icle of the this form COMAR sult in right to aryland o the n may be rebsite and or in part,
DRILLED JETTED BORED HAND DUG OTHER (specify) HAND DUG * USE CODE: DOMESTIC MUNICIPAL/PUBLIC IRRIGATION INDUSTRIAL * TEST/OBSERVATION WMMITPENS GEOTHERMAL * TYPE OF CASING: STEEL PLASTIC CONCRETE PLASTIC SIZE OF CASING: PLASTIC SIZE OF CASING: INCHES IN DIAMETER DEPTH OF WELL: 19 FEET DEEP WAS ANY CASING REMOVED? YES_NO	Cement Bentonito Geout VOLUME OF N OLUME OF N D.95 ft Pursuant to § 10-624 of Maryland Code, persona is used in processing this 26.04.04. Failure to prov this form not being proce inspect, amend, or correc Department of the Enviro Maryland Public Informa made available on the Im is subject to inspection o by the public and other a protected by federal or S	FROM O MATERIAL USED 3 the State Govt. Artial info requested on a form pursuant to O ide the info may re- essed. You have the state form. The Ma- comment is subject to ation Act. This form ternet via MDE's w r copying, in whole governmental agen state Law. 3/(6/2)	TO IG IG IG IG IG IG IG IG IG IG IG IG IG

	MARYLAND DEPARTMENT OF THE ENVIRONMENT 1800 Washington Blvd., Baltimore, Ma		ISTRATION	•
***	**************************************	SEALING REPORT FORM	****************	********
***	*******	******	******	*****
<u>SU</u> * *	BMIT COPIES OF COMPLETED FORM TO: COUNTY ENVIRONMENTAL AGENCY (contact MDE, WMA if ad WELL OWNER MDE, WATER MANAGEMENT ADMINISTRATION, WELL PROC			
DA	TE WELL ABANDONED: 3/10/2022 (r	nonth/day/year)		
*	PERMIT NUMBER OF ABANDONED WELL (if any)		Knaw	
*	PERMIT NUMBER OF REPLACEMENT WELL:		<u> </u>	
*	PERSON ABANDONING WELL: JACOB BOIL	WELL DRILLER'S LICENSE NU	JMBER:	2099
*	OWNER'S NAME: Lloyd Stanley E		MWD / MSD / M	1GD JGD
*	WELL LOCATION:	SITE LO	CATION MAP	1
	COUNTY: Halford NEAREST TOWN: Tallston	Failston	Road) je
	TAX MAP OD BLOCK - PARCEL 0199			<u> </u>
	SUBDIVISION: 0000 SECTION: LOT:		Canopy	AU
	STREET ADDRESS: 2400 Measantville Road	HWEN		Pleasantyll
	LATITUDE 39.532102		7-11	12
	LONGITUDE 7 6. 4 47 109	LOG OF SEAT	LING MATERIA	L
		MATERIAL	FI	EET
			FROM	то
¢	TYPE OF WELL BEING ABANDONED:	Annat		
	DRILLED JETTED BORED HAND DUG	Cement		
	OTHER (specify)	Bentmute	0	21
	LISE CODE.	Geout		
:	USE CODE: DOMESTICMUNICIPAL/PUBLIC			
	IRRIGATIONINDUSTRIALTEST/OBSERVATIONGEOTHERMAL			
	monitoring	VOLUME OF I	MATERIAL USED)
	TYPE OF CASING:	105 St.3		
	CONCRETEOTHER (specify)	Pursuant to § 10-624 of	the State Govt. Art	icle of the
IZł	E OF CASING: INCHES IN DIAMETER	Maryland Code, persona is used in processing this 26.04.04. Failure to prov this form not being proce inspect, amend, or correc	s form pursuant to 0 vide the info may re essed. You have the ct this form. The M	COMAR esult in e right to faryland
VAS	TH OF WELL: 2 FEET DEEP S ANY CASING REMOVED? YES NO If yes, length removed, in feet:	Department of the Envir Maryland Public Inform made available on the In is subject to inspection o by the public and other protected by federal or S	ation Act. This form ternet via MDE's w r copying, in whole governmental ager	n may be vebsite and e or in part,
/AS	SANY CASING REMOVED?YESNO	Maryland Public Inform made available on the In is subject to inspection o by the public and other protected by federal or S	ation Act. This form ternet via MDE's w r copying, in whole governmental ager State Law.	n may be vebsite and e or in part,

MARYLAND DEPARTMENT OF THE ENVIRONMEN 1800 Washington Blvd., Baltimore, N		ISTRATION	
**************************************	****	*****	**********
***************************************	*****	*****	*****
SUBMIT COPIES OF COMPLETED FORM TO: * COUNTY ENVIRONMENTAL AGENCY (contact MDE, WMA if a * WELL OWNER * MDE, WATER MANAGEMENT ADMINISTRATION, WELL PRO			
* MDE, WATER MANAGEMENT ADMINISTRATION, WELL PRO	GRAM		
DATE WELL ABANDONED: 310 2022	(month/day/year)		
* PERMIT NUMBER OF ABANDONED WELL (if any)	_ Uton	Known	
* PERMIT NUMBER OF REPLACEMENT WELL:		-	
* PERSON ABANDONING WELL: Jacob Bolt	WELL DRILLER'S LICENSE NU	JMBER: US	0099
* OWNER'S NAME: Lloyd Stanley E		CATION MAP	10000
* WELL LOCATION: Harford			
NEAREST TOWN: HULSTON TAX MAPOOUT BLOCK PARCEL 0199	Failston P	029	
SUBDIVISION:LOT:		Record	
STREET ADDRESS: 2400 Pleasanty le Card	HWE	Frompy.	
LATITUDE 39.532124		7-11	7 [[]
LONGITUDE 7 6. 4 4 7 2 8 7	LOG OF SEAI	LING MATERIA	Ĺ
	MATERIAL	FI	EET
		FROM	TO
TYPE OF WELL BEING ABANDONED: DRILLEDJETTED BOREDHAND DUG OTHER (specify)	Cement Bentonite	0	20
	Bentonute Geout		20
* USE CODE: DOMESTICMUNICIPAL/PUBLIC IRRIGATIONINDUSTRIAL	CLOUG		
TEST/OBSERVATIONGEOTHERMAL	VOLUME OF N	MATERIAL USED	
* TYPE OF CASING:	1	ft 3	
STEELPLASTIC CONCRETEOTHER (specify)		J (1	
SIZE OF CASING:INCHES IN DIAMETER DEPTH OF WELL:FEET DEEP WAS ANY CASING REMOVED?YESNO If yes, length removed, in feet:	Pursuant to § 10-624 of t Maryland Code, persona is used in processing this 26.04.04. Failure to prove this form not being proce inspect, amend, or correc Department of the Envirc Maryland Public Informa made available on the Int is subject to inspection or by the public and other g protected by federal or S	l info requested on form pursuant to (ide the info may re ssed. You have the t this form. The M onment is subject to tion Act. This form ernet via MDE's w copying, in whole overnmental agen	this form COMAR sult in right to aryland o the n may be rebsite and o or in part.
WAS CASING RIPPED OR PERFORATED? YES NO	10	21.1	m a
SIGNATURE-MASTER WELL DRILLER OR SUPERVISING SANITARIAN LICENSE#	CIRCLE ONE	DA	ATE CO
ORIGINAL			

MARYLAND DEPARTMENT OF THE ENVIRONM 1800 Washington Blvd., Baltimore		NISTRATION		
**************************************	NT-SEALING REPORT FORM	**********	***********	
***************************************	******	*****	*****	
SUBMIT COPIES OF COMPLETED FORM TO: * COUNTY ENVIRONMENTAL AGENCY (contact MDE, WMA i * WELL OWNER * MDE, WATER MANAGEMENT ADMINISTRATION, WELL PF	,			
DATE WELL ABANDONED: 3 10 2022				
DATE WELL ABANDONED:	_ (month/day/year)	allos 10		
* PERMIT NUMBER OF ABANDONED WELL (if any)	64	I MICANY		
* PERMIT NUMBER OF REPLACEMENT WELL:				
* PERSON ABANDONING WELL: JACOB BOILT	_ WELL DRILLER'S LICENSE N	UMBER: 06 : MWD / MSD / M	-D099	
* OWNER'S NAME: Loyd Stanley E			NOD JOD	
* WELL LOCATION: Hadad	SITELX	DCATION MAP	1 sil	
NEAREST TOWN:	Failston	ad	- Je	
TAX MAP <u>044</u> BLOCK – PARCEL 0 99 SUBDIVISION: 0000) I	
SECTION:LOT: STREET ADDRESS: 2400 Pleasant-Mileload	*	Canopy	Las	
LATITUDE 39.532243	HWG]	7-11	760	
LONGITUDE 7 6 . 4 4 7 0 9 4		LOG OF SEALING MATERIAL		
		- I		
	MATERIAL		EET	
	MATERIAL	FROM	то	
* TYPE OF WELL BEING ABANDONED: DRILLEDJETTED BOREDHAND DUG OTHER (specify)	MATERIAL Cement Bentonito		T	
DRILLEDJETTED BOREDIAND DUG OTHER (specify) USE CODE: DOMESTICMUNICIPAL/PUBLIC IRRIGATIONINDUSTRIAL TEST/OBSERVATIONGEOTHERMAL	MATERIAL Cement Bentonito Geout		то	
DRILLEDJETTED MAND DUG OTHER (specify) USE CODE: DOMESTICMUNICIPAL/PUBLIC IRRIGATIONINDUSTRIAL	Cement Bentonito Georit	FROM	TO 20	
DRILLEDJETTED BOREDIAND DUG OTHER (specify) USE CODE: DOMESTICMUNICIPAL/PUBLIC IRRIGATIONINDUSTRIAL TEST/OBSERVATIONGEOTHERMAL	Cement Bentonito Georit	FROM	TO 20	
DRILLED JETTED BORED HAND DUG OTHER (specify) HAND DUG * USE CODE: IRRIGATION IRRIGATION INDUSTRIAL GEOTHERMAL * TYPE OF CASING: STEEL CONCRETE PLASTIC OTHER (specify) SIZE OF CASING: PLASTIC OTHER (specify) SIZE OF CASING: PLASTIC OTHER (specify) SIZE OF CASING: YES_NO If yes, length removed, in feet:	Cement Bentonito Georit	FROM O O O O O O O O O O O O O O O O O O	TO 20 20 20 20 20 20 20 20 20 20 20 20 20	
DRILLED JETTED BORED HAND DUG OTHER (specify) HAND DUG * USE CODE: DOMESTIC MUNICIPAL/PUBLIC IRRIGATION INDUSTRIAL TEST/OBSERVATION GEOTHERMAL WOULDEUG PLASTIC CONCRETE PLASTIC OTHER (specify) SIZE OF CASING: SIZE OF CASING: PLASTIC OTHER (specify) SIZE OF CASING: WAS ANY CASING REMOVED? YES WAS ANY CASING REMOVED? YES WAS CASING RIPPED OF PERFORATED? YES_NO	Cement Bentonito Gentento Gentento Gentento Gentento VOLUME OF VOLUME OF VOLUME OF VOLUME OF Sussed in processing th 26.04.04. Failure to pro- this form not being pro- inspect, amend, or corr Department of the Env Maryland Public Inform made available on the I is subject to inspection by the public and other protected by federal or	FROM O O MATERIAL USEL G G The State Govt. Art al info requested or is form pursuant to vide the info may re cessed. You have the ect this form. The M irronment is subject t nation Act. This form internet via MDE's v or copying, in whole governmental ager State Law.	TO 20 20 20 20 20 20 20 20 20 20 20 20 20	
DRILLED JETTED BORED HAND DUG OTHER (specify) HAND DUG * USE CODE: IRRIGATION IRRIGATION INDUSTRIAL GEOTHERMAL * TYPE OF CASING: STEEL CONCRETE PLASTIC OTHER (specify) SIZE OF CASING: PLASTIC OTHER (specify) SIZE OF CASING: PLASTIC OTHER (specify) SIZE OF CASING: YES_NO If yes, length removed, in feet:	Cement Bentonito Geout Geout VOLUME OF VOLUME	FROM O O O O O O O O O O O O O O O O O O	TO 20 20 20 20 20 20 20 20 20 20 20 20 20	

MARYLAND DEPARTMENT OF THE ENVIRONME 1800 Washington Blvd., Baltimore, WATER WELL ABANDONMEN	Maryland 21230 (410) 537-3784	ISTRATION	*****
***************************************	*****	*****	****
SUBMIT COPIES OF COMPLETED FORM TO:*COUNTY ENVIRONMENTAL AGENCY (contact MDE, WMA if*WELL OWNER*MDE, WATER MANAGEMENT ADMINISTRATION, WELL PRO	<u> </u>		
DATE WELL ABANDONED: 3 10 2022	(month/day/year)		
* PERMIT NUMBER OF ABANDONED WELL (if any)	_UA	Known	
* PERMIT NUMBER OF REPLACEMENT WELL:		-	
LL L CI- LL E	WELL DRILLER'S LICENSE NU CIRCLE:	JMBER: MWD / MSD / M	GIELOGO
* OWNER'S NAME: LOYA StanleyE	- SITE LOC	CATION MAP	
* WELL LOCATION: Harford			
NEAREST TOWN: Fallson TAX MAPOUN BLOCK PARCEL 0191	HWH		17
SUBDIVISION: 0000		E	$\langle ($
SECTION: LOT: LOT: STREET ADDRESS: 2400 Pleasant/ille Road		(anopy)	
LATITUDE 39.532247		17-11	
LONGITUDE7 2. 4 4 7 067	LOG OF SEAL	ING MATERIA	E s
	MATERIAL	FE	ET
		FROM	TO
* TYPE OF WELL BEING ABANDONED: 	Cement Bentonite Great	Ø	24
* USE CODE: DOMESTICMUNICIPAL/PUBLIC IRRIGATIONINDUSTRIAL TEST/OBSERVATIONGEOTHERMAL	Grout		
monitoling	VOLUME OF N	MATERIAL USED	
* TYPE OF CASING: STEELPLASTIC	1.2	ft3	
CONCRETEOTHER (specify) SIZE OF CASING:INCHES IN DIAMETER DEPTH OF WELL:FEET DEEP WAS ANY CASING REMOVED?YESNO If yes, length removed, in feet: WAS CASING RIPPED OR PERFORATED?YESNO	Pursuant to § 10-624 of t Maryland Code, persona is used in processing this 26.04.04. Failure to prove this form not being proce inspect, amend, or correc Department of the Envirce Maryland Public Informa made available on the Int is subject to inspection or by the public and other g protected by federal or S	l info requested on form pursuant to C ide the info may res ssed. You have the t this form. The Ma onment is subject to tion Act. This form ernet via MDE's we copying, in whole overnmental agence	this form OMAR sult in right to ryland the may be ebsite and or in part,
SIGNATURE-MASTER WELL DRILLER OR SUPERVISING SANITARIAN LICENSE#	0 MWD/ MSD / M CIRCLE ONE	GS 3/16/2 DA	TE TE

ORIGINAL

	MENT, WATER MANAGEMENT ADMINISTRATION ore, Maryland 21230 (410) 537-3784
***********	**************************************
***************************************	***************************************
SUBMIT COPIES OF COMPLETED FORM TO: * COUNTY ENVIRONMENTAL AGENCY (contact MDE, WMA * WELL OWNER	,
* MDE, WATER MANAGEMENT ADMINISTRATION, WELL P	PROGRAM
DATE WELL ABANDONED: 310 2022	(month/day/year)
* PERMIT NUMBER OF ABANDONED WELL (if any)	Unknown
* PERMIT NUMBER OF REPLACEMENT WELL:	
* PERSON ABANDONING WELL: Jacob Bolt * OWNER'S NAME: Joud Stanley E	WELL DRILLER'S LICENSE NUMBER: JE-D099 CIRCLE: <u>MWD / MSD / MGD</u> (DE-D)
	SITE LOCATION MAP
* WELL LOCATION: COUNTY: <u>Harford</u> NEAREST TOWN: <u>Fall Ston</u> TAX MAP <u>OUT</u> BLOCK <u>PARCEL 0199</u> SUBDIVISION: <u>DOCO</u> SECTION: LOT: <u>LOT:</u> STREET ADDRESS: <u>>400 Pleasontywe Roa</u>	Faulston Read
LATITUDE 3	
LONGITUDE 7	LOG OF SEALING MATERIAL
	MATERIAL FEET
	FROM TO
 TYPE OF WELL BEING ABANDONED: DRILLEDJETTED BOREDHAND DUG OTHER (specify) 	Cement Bentonito 0 17
* USE CODE: DOMESTICMUNICIPAL/PUBLIC IRRIGATIONINDUSTRIAL TEST/OBSERVATIONGEOTHERMAL	Grout
Manitoring	
<u> </u>	VOLUME OF MATERIAL USED
* TYPE OF CASING:PLASTIC	VOLUME OF MATERIAL USED
* TYPE OF CASING:	D.85 G.3 Pursuant to § 10-624 of the State Govt. Article of the Maryland Code, personal info requested on this form is used in processing this form pursuant to COMAR 26.04.04. Failure to provide the info may result in this form not being processed. You have the right to inspect, amend, or correct this form. The Maryland Department of the Environment is subject to the Maryland Public Information Act. This form may be made available on the Internet via MDE's website and is subject to inspection or copying, in whole or in part, by the public and other governmental agencies, if not protected by federal or State Law.
* TYPE OF CASING:PLASTICOTHER (specify) SIZE OF CASING:INCHES IN DIAMETER DEPTH OF WELL:FEET DEEP WAS ANY CASING REMOVED?YESNO If yes, length removed, in feet: WAS CASING RIPPED OR PERFORATED?YESNO	D.85 G.3 Pursuant to § 10-624 of the State Govt. Article of the Maryland Code, personal info requested on this form is used in processing this form pursuant to COMAR 26.04.04. Failure to provide the info may result in this form not being processed. You have the right to inspect, amend, or correct this form. The Maryland Department of the Environment is subject to the Maryland Public Information Act. This form may be made available on the Internet via MDE's website and is subject to inspection or copying, in whole or in part, by the public and other governmental agencies, if not protected by federal or State Law.