JOINT FEDERAL/STATE APPLICATION FOR THE ALTERATION OF ANY FLOODPLAIN, WATERWAY, TIDAL OR NONTIDAL WETLAND IN MARYLAND

FOR AGENCY USE ONLY Application Number Date Received by State Date Received by Corps	Date Determined Complete Date(s) Returned Date of Field Review Agency Performed Field Review					
Type of State permit needed Type of Corps permit needed						
 Highly retrained rate term Please submit 1 original and 6 copies of this form, required maps and plans to the Wetlands and Waterways Program as noted on the last page of this form. Any application which is not completed in full or is accompanied by poor quality drawings may be considered incomplete and result in a time delay to the applicant. 						
Please check one of the following:						

RESUBN	IITTAL:	APPLICATION AMEN	DMENT:	MODIFICATION TO A	N EXISTING PERMIT:			
JURISDI	CTIONAL DETERM	INATION ONLY	APPLYING FO	RAUTHORIZATION	Х			
PREVIOUSLY ASSIGNED NUMBER (RESUBMITTALS AND AMENDMENTS)								
DATE	5/8/2018							

1. APPLICANT INFORMATION: APPLICANT NAME:

A.	Name: Roy McGrath	B. Daytime Telephone: 410-729-8201
C.	Company: Maryland Environmental Service	D. Email Address: rmcgrath@menv.com
E.	Address: 259 Najoles Road	
F.	City: Millersville	State: MD Zip: 21108

AGENT/ENGINEER INFORMATION:

A.	Name: Walter Dinicola	B. Daytime Telephone: 443-280-2815
C.	Company: Anchor QEA, LLC	D. Email Address: wdinicola@anchorqea.com
E.	Address: 10320 Little Patuxent Parkway, Suite 1140	
F.	City: Columbia	State: MD Zip: 21044

ENVIRONMENTAL CONSULTANT:

A.	Name: Karin Olsen, P.G.	B. Daytime Telephone: 410-794-7779
C.	Company: Anchor QEA, LLC	D. Email Address: kolsen@anchorqea.com
E.	Address: 10320 Little Patuxent Parkway, Suite 1140	

State:

MD

Zip: 21044

CONTRACTOR (If known):

City: Columbia

F.

A. Name:							
C. Company							
E. Address:							
F. City:		State:	Zip:				
PRINCIPAL	CONTACT:						
A. Name:	Melissa Slatnick	B. Davtime Telep	phone: 410-729-8342				

<i>n</i> .	Name. Wenssa Slatinek	D. Dayunic relepione. +10-72	J-0J+2
C.	Company: Maryland Environmental Service	D. Email Address: mslat@menv.com	
E.	Address: 259 Najoles Road		
F.	City: Millersville	State: MD	Zip: 21108

2. PROJECT DESCRIPTION

a. GIVE WRITTEN DESCRIPTION OF PROJECT:

This Joint Permit Application is being submitted for the purpose of obtaining a Non-Tidal Wetland License, a 404 Dredging Permit, and a Water Quality Certification. The project includes dredging approximately 25,000 cubic yards of sediment from the Maryland portion of the Susquehanna River, ~5 miles upstream of the Conowingo Dam. Sediment will be hydraulically dredged and transported via floating pipeline to a land-side staging area. The dredged area will be approximately 600 feet by 450 feet with a depth of 2.5 feet. Dredged material will be dewatered and temporarily stockpiled within a 5-acre staging area for up to 1 year from contractor Notice to Proceed. Dredged material will ultimately be transported from the staging area to an approved innovative reuse and beneficial use project within the State of Maryland. The selected construction contractor will be responsible for adhering to all guidelines specified in Maryland Department of the Environment's *Innovative Reuse and Beneficial Use of Dredged Material Guidance Document*. See Attachments 1 and 2 for project related drawings and additional project information.

Has any portion of the project been completed?	Yes	X	No	If yes, explain
Is this a residential subdivision or commercial development If yes, total number of acres on property additional development	nt?	Yes	X	No

b. ACTIVITY: Check all activities that are proposed in the wetland, waterway, floodplain, and nontidal wetland buffer as appropriate.

A. filling B. X dredging C. excavating	D flooding or impounding water E draining	F. G. H.	X grading X removing or c vegetation building struc	
Area for item(s) checked:	Wetland N/A (sq. ft.) Buffer (Nontidal Wetland Expanded Buffer (Nontidal Wetland Only) N/A (a)	l Only) sq. ft.)	<u>N/A</u> (sq. ft	t.)
Area of stream impact (sq. ft.)	-			
Length of stream affected (LF)	-			

c. TYPE OF PROJECTS: Project Dimensions

For each activity, give overall length and width (in feet), in columns 1 and 2. For multiple activities, give total area of disturbance in square feet in column 3. For activities in tidal waters, give maximum distance channelward (in feet) in column 4. For dam or small ponds, give average depth (in feet) for the completed project in column 5. Give the volume of fill or dredged material in column 6.

		Length (Ft.) 1	Width (Ft.) 2	Area Sq. Ft. 3	Maximum/Average Channelward Encroachment 4	Pond Depth 5	wolume of fill/dredge material (cubic yards) below MHW or OHW 6
A.	Bulkhead			-		-	
В.	Revetment						
С.	Vegetative Stabilization						
D	Gabions						
E.	Groins						
F	Jetties						
G	Boat Ramp						
Н.	Pier						
I	Breakwater						
J	Repair & Maintenance						
K	Road Crossing						
L.	Utility Line						
М.	Outfall Construction						
N	Small Pond						
O	Dam						
Р.	Lot Fill						
Q	Building Structures						
R	Culvert						

S. T.	Bridge Stream Channelization	1							
U.	Parking Area								
V.	X Dredging		600	450					25,000
W.	1. X New Other (explain)	2	Ma	intenance	3.	X	_ Hydraulic	4	Mechanical

d. PROJECT PURPOSE: Give brief written description of the project purpose:

The purpose of the Conowingo capacity recovery and innovative reuse and beneficial use pilot project is to evaluate the feasibility of a scalable project to dredge accumulated sediments and beneficially or innovatively reuse them within the new Maryland guidance framework. The proposed pilot dredging will remove 25,000 cubic yards of sediment in the Maryland portion of the Susquehanna River, approximately five (5) miles north of the Conowingo Dam. All of the dredged material will be subsequently dewatered at a nearby staging site and is intended for an innovative and/or beneficial end use. The end use application(s) must be performed in the State of Maryland and adhere to the guidelines described in the most recent version of the Maryland Department of the Environment (MDE) Innovative Reuse and Beneficial Use of Dredged Material Guidance Document.

3. PROJECT LOCATION:

a. LOCATION INFORMATION:

A.	County:	Harford	В.	City:	Whiteford	С.	Name of	f waterway	or closest waterway	Susquehanna River
D.	State strea	am use class design	ation:	Cla	ss I-P: Water Co	ontact Re	ecreation,	Protection	of Aquatic Life, and	Public Water Supply
E.	E. Site Address or Location: Dredging: Approximately 5 miles north of the Conowingo Dam in the lower Susquehanna River									
Stag	Staging Area: Line Bridge Road, Whiteford, Maryland 21160									
F.	F. Directions from nearest intersection of two state roads:					Route 1	North to	623 North,	approximately 6.5 r	niles. Turn right onto

Line Bridge Road. The entrance to the staging area is approximately 0.5 miles on the left.

G.	Is your project located in the O	Chesapeake Bay Critical Area (generally	within 1,000 feet of tid	al waters or tidal wetlands)?
	Yes X No			
H.	County Book Map Coordinate	es (Alexandria Drafting Co.); Excluding C	Garrett and Somerset C	ounties:
	Map: 5 & 6	Letter: K (M5) & A (M6)	Number: 1 (M5)	& 1(M6) (Staging area)
	6	С	1	(Dredging area)
I.	FEMA Floodplain Map Panel	Number (if known): 24025C0080E		
		and		
		24025C0060E		
J.	1. 39.719654 latitude	276.250404 longitud	le (Staging Area)	
	1. <u>39.718669</u> latitude	2. <u>- 76.230461</u> longitud	e (Dredging Area)	
		8		

b. ACTIVITY LOCATION: Check one or more of the following as appropriate for the type of wetland/waterway where you are proposing an activity:

А. В.	Tidal Waters Tidal Wetlands	F	100-foot buffer (nor of special State cond		Н		100-year floodplain (outside stream channel)
C.	Special Aquatic Site	G	In stream channel Tidal 2.	Nontidal	I	Х	River, lake, pond Other (Explain)
D. E.	(e.g., mudflat, vegetated shallows) Nontidal Wetland 25-foot buffer (nontidal wetlands only)	1.	11da1 2		J - -		
c.	LAND USE:						
A.		Agricult 2. X	ture: Has SCS designat Wooded 3.	ed project site as a j Marsh/Swa	-		
5.	Yes <u>X</u> No Other	Δ. Λ			mp	4.	Developed
B.	Present Zoning Is: 1 Residential	2	Commercial/Industrial	3. X Agriculture	4	N	Marina 5 Other
C.	Project complies with current zoni	ng X	Yes N	0			

THE FOLLOWING INFORMATION IS REQUIRED BY THE STATE (blocks 4-7):

4. REDUCTION OF IMPACTS: Explain measures taken or considered to avoid or minimize wetland losses in F. Also check Items A-E if any of these apply to your project.

A.	Reduced the area of disturbance	В	Reduced size/scope of project		Relocated structures Redesigned project		
E.	Other						
F.	Explanation This project area doe	es not contain we	tlands.				
Des	cribe reasons why impacts were not avoided o	r reduced in Q. Also	check Items G-P that apply to your j	project.			
G.	Cost	K.	Parcel size	N.	Safety/public welfare issue		
H.	Extensive wetlands on site	L.	Other regulatory	0.	Inadequate zoning		
I.	X Engineering/design		requirement	Р.	Other		
	constraints	M					
J.	X Other natural features		project purpose				
оре 5.	te to safely manage slope stability con eration regarding slope stability, while LETTER OF EXEMPTION: If yo plain why the project qualifies: No significant plant or wildlife value and wetland impact 1. Less than 5,000 square feet 2 In an isolated nontidal	ncerns. Multiple minimizing impa u are applying fo B C D 1.	options were investigated, and cts to wetlands and streams. Se r a letter of exemption for activ Repair existing structure/fi	the preferr e Attachme vities in non	ent 2 for additional information.		
г	wetland less than 1 acre in size						
Е.	Other (explain)						
F.	F. X Check here if you are not applying for a letter of exemption.						
IF YOU ARE APPLYING FOR A LETTER OF EXEMPTION, PROCEED TO BLOCK 11							
	ALTERNATIVE SITE ANALYSIS teck any items in D-L if they apply to ye						
A.	1 site	В.	2 - 4 sites	С. <u>У</u>	5 or more sites		

D.	Cost	H.		Greater wetlands impact	L.	Other	
E.	X Lack of availability	I.	Х	Water dependency			
F.	X Failure to meet project	J.		Inadequate zoning			
	purpose	К.	Х	Engineering/design			
G.	Located outside			constraints			
	general/market area						
M.	Explanation: See Attachment 3 for	or informatio	n rega	rding the alternative site an	alysis.		

7. **PUBLIC NEED:** Describe the public need or benefits that the project will provide in F. Also check Items in A-E that apply to your project. (If you are applying for a letter of exemption, do not complete this block):

A. B. F.		t Project will deter	Health/welfare E. X Other Does not provide public				
8.	OTHER APPROVALS NEEDED/0	*					
A.	Agency H	B. Date Sought	C. Decision D. Decision E. Other 1. Granted 2. Denied Date Status				
	Federal Energy Regulatory Commission (FERC) US Fish and Wildlife Service Maryland Historic Trust MD Department of Natural Resources (See Attachment 4)	12/14/17 12/14/17 12/14/17	X 1/10/18 X 1/17/18 X 2/5/18				
9.	MITIGATION PLAN: Please provi	ide the following i	formation:				
a.			plicable (for state requirements only). Attach another sheet if				
b.							
c.	Describe why you selected your prop rejected.	bosed mitigation si	e, including what other areas were considered and why they were				
d.	Describe how the mitigation site will	be protected in th	e future				
	HAVE ADJACENT PROPERTY ovide names and mailing addresses belo See Attachment 5	w:	NOTIFIED?: A. X Yes B No c				

11. HISTORIC PROPERTIES: Is your project located in the vicinity of historic properties? (For example: structures over 50 years old, archeological sites, shell mounds, Indian or Colonial artifacts). Provide any supplemental information in Section 13.

A. Yes B. X No C. Unknown

12.	ADDITIONAL INFORMATION:	Use this space for detailed responses to any of the previous items.	Attach another sheet if
a nece	essary:		
See A	ttachment 6 for letters of acceptance	of activities from the staging area property owners and Exelon Corp	poration LLC.

Check box if data is enclosed for any one or more of the following (see checklist for required information):

A. B. C.	X Soil borings X Wetland data sheets- Att. 7 Photographs	D. E. F.	X X	Field surveys Alternate site analysis Market analysis	G. X Site plan H. Avoidance and minimization analysis
I.	X Other (explain) Sediment Core	Analysi	s (Atta	chment 8)	

CERTIFICATION:

I hereby designate and authorize the agent named above to act on my behalf in the processing of this application and to furnish any information that is requested. I certify that the information on this form and on the attached plans and specifications is true and accurate to the best of my knowledge and belief. I understand that any of the agencies involved in authorizing the proposed works may request information in addition to that set forth herein as may be deemed appropriate in considering this proposal. I certify that all Waters of the United States have been identified and delineated on site, and that all jurisdictional wetlands have been delineated in accordance with the Corps of Engineers Wetlands Delineation Manual (Wetlands Research Program Technical Report Y-87-1). I grant permission to the agencies responsible for authorization of this work, or their duly authorized representative, to enter the project site for inspection purposes during working hours. I will abide by the conditions of the permit or license if issued and will not begin work without the appropriate authorization. I also certify that the proposed works are consistent with Maryland's Coastal Zone Management Plan. I understand that none of the information contained in the application form is confidential and that I may request that additional required information be considered confidential under applicable laws. I further understand that failure of the landowner to sign the application will result in the application being deemed incomplete.

LANDOWNER MUST SIGN:

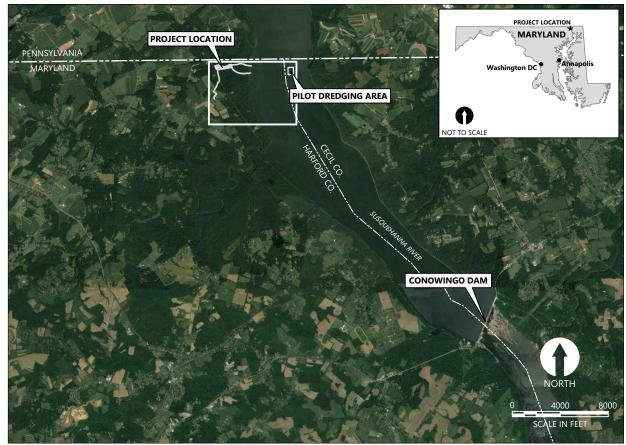
DATE

WHERE TO MAIL APPLICATION Maryland Department of the Environment Water Management Administration Regulatory Services Coordination Office 1800 Washington Boulevard, Suite 430 Baltimore, Maryland 21230 Telephone: (410) 537-3762 1-800-876-0200 Attachment 1:

Location and Plans

PROJECT ID NO. 1-18-3-21-8 CONOWINGO CAPACITY RECOVERY AND INNOVATIVE REUSE AND BENEFICIAL USE PILOT PROJECT

HARFORD AND CECIL COUNTIES, MARYLAND



		DRAWING INDEX
SHEET	DWG	TITLE
1	G-1	TITLE SHEET
2	G-2	GENERAL NOTES, LEGEND AND ABBREVIATION
3	G-3	OVERALL KEY MAP
4	EX-1	EXISTING CONDITIONS - DREDGE AREA
5	EX-2	EXISTING CONDITIONS - STAGING AREA
6	SA-1	STAGING AREA, ACCESS AND PIPELINE ROU
7	SA-2	CONCEPTUAL LAYOUT OF STAGING AREA A
8	SA-3	STAGING AREA SECTIONS A, B AND C
9	SA-4	CONCEPTUAL PIPELINE ROUTE OPTIONS PRO
10	SA-5	ACCESS ROAD PLAN AND PROFILE
11	SA-6	TRUCK ROUTE
12	EC-1	TEMPORARY SEDIMENT EROSION CONTROL
13	EC-2	TEMPORARY SEDIMENT EROSION CONTROL
14	D-1	PILOT DREDGING AREA PLAN
15	D-2	DREDGE CROSS SECTIONS A, B AND C
16	D-3	DREDGE CROSS SECTIONS D, E AND F
17	R-1	RESTORATION PLAN
18	R-2	RESTORATION DETAILS

SOURCE: ©2017 Google Earth Pro.

ANCHOR

VICINITY MAP

FVISIONS DESCRIPTIO GIGNED BY: M. REEN DRAWN BY: D. HOLMER CHECKED BY: <u>R. MOHAN</u> OVED BY: W. DINICOLA SCALE: AS NOTED DATE: APRIL 4, 201

SNC
TES PLAN VIEW
ND DETAILS
OFILE VIEW
. PLAN
. DETAILS

ISSUED FOR PERMITTING CONOWINGO CAPACITY RECOVERY AND **INNOVATIVE REUSE AND BENEFICIAL USE PILOT PROJECT**



TITLE SHEET

SHEET NO. 1 OF 18

GENERAL NOTES

- 1. THE CONTRACTOR SHALL FIELD VERIFY EXISTING CONDITIONS BEFORE BEGINNING CONSTRUCTION AND WILL IMMEDIATELY INFORM THE SERVICE OF ANY DISCREPANCIES FOUND BETWEEN THE PROJECT PLANS AND CONTRACT SPECIFICATIONS PRIOR TO PROCEEDING WITH THE WORK
- 2. CONTRACTOR SHALL STRICTLY ENFORCE ALL APPLICABLE HEALTH AND SAFETY LAWS (I.E. OSHA) AND MAINTAIN SITE SECURITY.
- 3. CONSTRUCTION KICK-OFF MEETING WITH THE SERVICE, ENGINEER AND REGULATORY AGENCIES IS REQUIRED AFTER LIMITS OF WORK STAKE OUT AND PRIOR TO CONSTRUCTION ACTIVITIES TAKING PLACE
- 4. CONTRACTOR SHALL FIELD VERIFY THE EXISTING CONDITIONS WITHIN THE LIMITS OF WORK AND WILL BE RESPONSIBLE FOR DETERMINING APPROPRIATE QUANTITIES AND REQUIRED MATERIALS TO COMPLETE THE
- 5. CLEARING TO BE LIMITED TO THE LIMITS OF WORK AS SHOWN ON THE PLANS
- 6. THE HORIZONTAL DATUM SHALL BE BASED ON MARYLAND STATE PLANE, NAD83, U.S. SURVEY FEET. THE VERTICAL DATUM SHALL BE BASED ON NAVD88. THE HYDROGRAPHIC SURVEY WAS PERFORMED BY MARYLAND GEOLOGICAL SURVEY IN OCTOBER 2014. UPLAND TOPOGRAPHY WAS OBTAINED FROM HARFORD COUNTY MARYLAND GIS CATALOG (TOPOGRAPHIC MAPPING UPDATE 2013). SUPPLEMENTAL TOPOGRAPHIC SURVEY WITHIN THE LOD EXTENTS WAS PERFORMED BY MARYLAND ENVIRONMENTAL SERVICE IN JANUARY 2018.
- 7. CALL "MISS UTILITY" AT 1-800-257-7777 FORTY-EIGHT (48) HOURS PRIOR TO BEGINNING EXCAVATION OR DREDGING TO DETERMINE THE EXACT LOCATION OF EXISTING UTILITIES.
- 8. UNDERWATER UTILITIES EXIST WITHIN THE MARKED RESTRICTED AREA. ADDITIONAL UNDERWATER UTILITIES MAY EXIST ELSEWHERE WITHIN THE PROJECT EXTENTS. CONTRACTOR SHALL FIELD VERIFY ANY IN-WATER UTILITIES, CROSSINGS OR POTENTIAL IMPEDIMENTS TO THE WORK AND TAKE ADEQUATE PRECAUTIONS TO AVOID THEM.
- 9. REPAIR TO UTILITIES OR PROPERTY DAMAGE AS A RESULT OF THE CONTRACTOR'S NEGLIGENCE OR METHOD OF OPERATION MUST BE MADE AT THE CONTRACTOR'S EXPENSE BEFORE CONTINUING WITH CONSTRUCTION
- 10. ALL GRADING SHALL BE DONE IN SUCH A MANNER AS TO PROVIDE POSITIVE DRAINAGE. INFORMATION CONCERNING UNDERGROUND UTILITIES WAS OBTAINED FROM AVAILABLE RECORDS, BUT THE CONTRACTOR IS RESPONSIBLE FOR DETERMINING EXACT LOCATIONS AND ELEVATIONS OF THE LINES BY DIGGING TEST PITS BY HAND AT ALL UTILITY CROSSINGS, WELL IN ADVANCE OF TRENCHING. IF CLEARANCES ARE LESS THAN SHOWN OR SIX (6) INCHES, WHICHEVER IS LESS, CONTACT THE SERVICE IMMEDIATELY.
- 11. DISTURBED AREAS SHALL BE GRADED AND RESTORED TO ORIGINAL CONDITIONS. DISTURBED AREAS ADJACENT TO ESTABLISHED LAWNS SHALL BE SODDED. OTHER DISTURBED AREAS SHALL BE SEEDED AND MULCHED.
- 12. THE CONTRACTOR SHALL OBEY ALL COUNTY HEIGHT, WEIGHT AND UNDERCLEARANCE RESTRICTIONS.
- 13. THE CONTRACTOR SHALL OPERATE WITHIN THE NOISE RESTRICTIONS DESCRIBED IN THE HARFORD COUNTY CODE, CHAPTER 193, SECTION 8.
- 14. ALL SITE ACTIVITIES INCLUDING BUT NOT LIMITED TO CLEARING, DREDGING, DEWATERING, WATER TREATMENT, TRANSPORTATION, AND DISPOSAL, SHALL FOLLOW ALL APPLICABLE PERMITS AND CONTRACT DOCUMENTS.
- 15. VEHICLES TRANSPORTING DEWATERED MATERIAL FROM THE STAGING AREA TO THE FINAL SELECTED INNOVATIVE REUSE AND BENEFICIAL USE LOCATION MUST FOLLOW POSTED SPEED LIMITS, TRAFFIC SIGNS AND SIGNALS, AND ALL COUNTY HEIGHT, WEIGHT AND UNDERCLEARANCE RESTRICTIONS
- 16. THE CONTRACTOR IS RESPONSIBLE FOR OBTAINING ALL PERMITS NECESSARY FOR CONSTRUCTION NOT SUPPLIED BY THE SERVICE. THIS SHALL INCLUDE BUT NOT BE LIMITED TO: ANY REQUIRED NPDES, CITY OR COUNTY BUILDING PERMITS, OR ROADWAY PERMITS, THE COSTS FOR THE PERMITS WILL BE THE RESPONSIBILITY OF THE CONTRACTOR.
- 17. CONTRACTOR SHALL IMPLEMENT EROSION AND SEDIMENT CONTROL AND MAINTAIN EROSION AND SEDIMENT CONTROL MEASURES AS NECESSARY TO COMPLY WITH COUNTY, STATE, AND FEDERAL LAWS AND REGULATIONS.

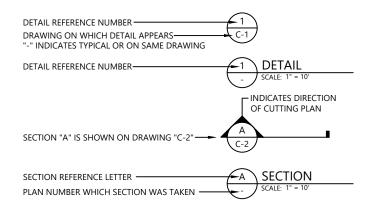


SEQUENCE OF CONSTRUCTION

- 1. ATTEND CONSTRUCTION KICK-OFF MEETING WITH THE SERVICE, ENGINEER AND REGULATORY AGENCIES AFTER LIMITS OF WORK STAKE OUT AND PRIOR TO CONSTRUCTION ACTIVITIES.
- 2. FIELD VERIFY ALL UTILITIES AND OTHER STRUCTURES AND FEATURES ALONG THE WORK AREAS. CONTACT MISS UTILITY AT 1-800-257-7777 A MINIMUM OF 48 HOURS PRIOR TO START OF DREDGING OR EXCAVATION
- CLEARING AND GRUBBING AS NECESSARY FOR THE 3. INSTALLATION OF PERIMETER EROSION AND SEDIMENTATION CONTROLS.
- 4. INSTALL SILT FENCE, STABILIZED CONSTRUCTION ENTRANCE AND OTHER SEDIMENT CONTROLS.
- 5. REMAINING CLEARING AND GRUBBING WITHIN INSTALLED PERIMETER CONTROLS.
- 6. ROADWAY GRADING AND REPAIRS AND CONSTRUCT ADDITIONAL ACCESS ROADS AS NECESSARY.
- GRADING FOR THE REMAINDER OF SITE REQUIRED FOR USE BY 7. THE CONTRACTOR
- 8. CONSTRUCTION OF STAGING AREA AND CONOWINGO POND ACCESS AREA
- 9. MOBILIZATION OF DREDGING AND DEWATERING EQUIPMENT TO THE SITE.
- 10. HYDRAULIC DREDGING OF SEDIMENT FROM WITHIN THE PILOT DREDGING AREA TRANSPORT OF MATERIAL TO AND DEWATERING OF DREDGED MATERIAL WITHIN THE STAGING
- 11. DEMOBILIZATION OF DREDGING AND DEWATERING EQUIPMENT.
- 12. OFFSITE TRANSPORT OF DEWATERED DREDGED MATERIAL FOR CONTRACTOR PROVIDED INNOVATIVE REUSE/BENEFICIAL USE END PRODUCT OR PROCESS.
- 13. REMOVAL OF TEMPORARY STAGING AREA, POND ACCESS AREA, AND ACCESS ROADWAY
- 14. FINAL GRADING, LANDSCAPING AND STABILIZATION OF ALL DISTURBED AREAS.
- 15. APPROVAL BY APPROPRIATE INSPECTION/ENFORCEMENT AGENCIES PRIOR TO REMOVAL OF EROSION AND SEDIMENTATION CONTROLS.
- 16. REMOVAL OF EROSION AND SEDIMENTATION CONTROLS.

GENERAL LEGEND:		EROSION CONTRO	L LEGEN
PROPOSED:		LOD	
	PROPOSED POST-DREDGE BATHYMETRIC CONTOUR IN FEET (NAVD88, 1' INTERVAL)	L00L00	LIMIT (
	HAUL ROUTE	SF	SILT FE
	PIPELINE ROUTE	SSF	SUPER
	SITE ACCESS ROAD	SCE	STABIL
	STAGING AREA		
EXISTING:			
	TOPOGRAPHIC CONTOUR IN FEET (NAVD88, INTERVAL VARIES BY DRAWING)		
	BATHYMETRIC CONTOUR IN FEET (NAVD88, 1' INTERVAL)		
$(-1)^{2}$	BUILDING/STRUCTURE		
	FLOODPLAIN (100-YEAR)		
	PARCEL (HARFORD CO.)		
	RESTRICTED AREA		
	ROAD/DRIVEWAY (PRIVATE)		
	ROAD (HARFORD CO.)		
C-9 🙆	SEDIMENT SAMPLE LOCATION		
	SHORELINE		
No.	STREAM		

DETAIL AND SECTION REFERENCING:



				REVISIONS	
REV	DATE	BY	APP'D	DESCRIPTION	DESIGNED BY: M. REEMTS
					DRAWN BY: D. HOLMER
					CHECKED BY: R. MOHAN
					APPROVED BY: W. DINICOLA
					SCALE: AS NOTED
					DATE: APRIL 4, 2018

END:

OF DISTURBANCE (LOD)


FENCE

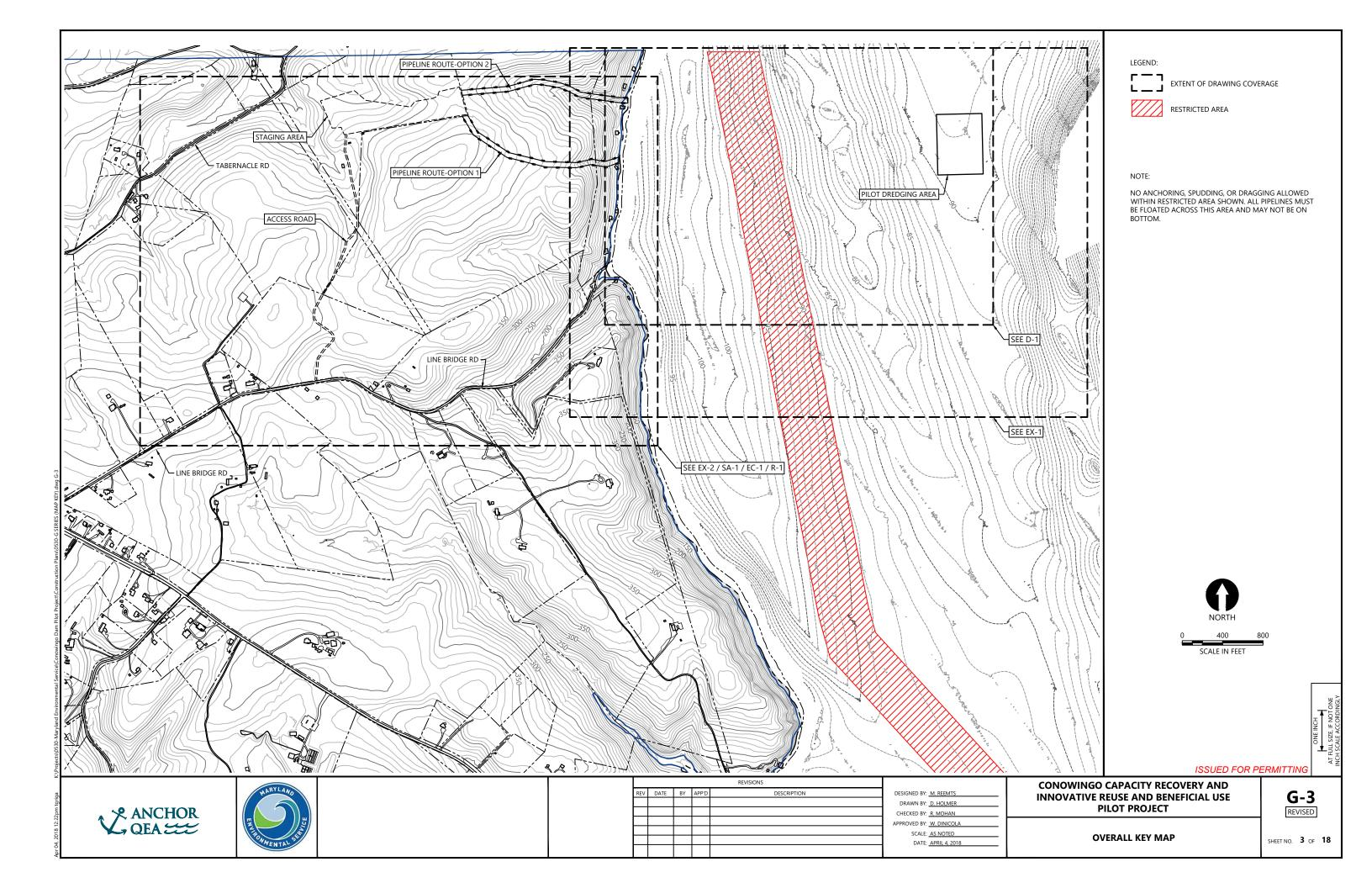
R SILT FENCE

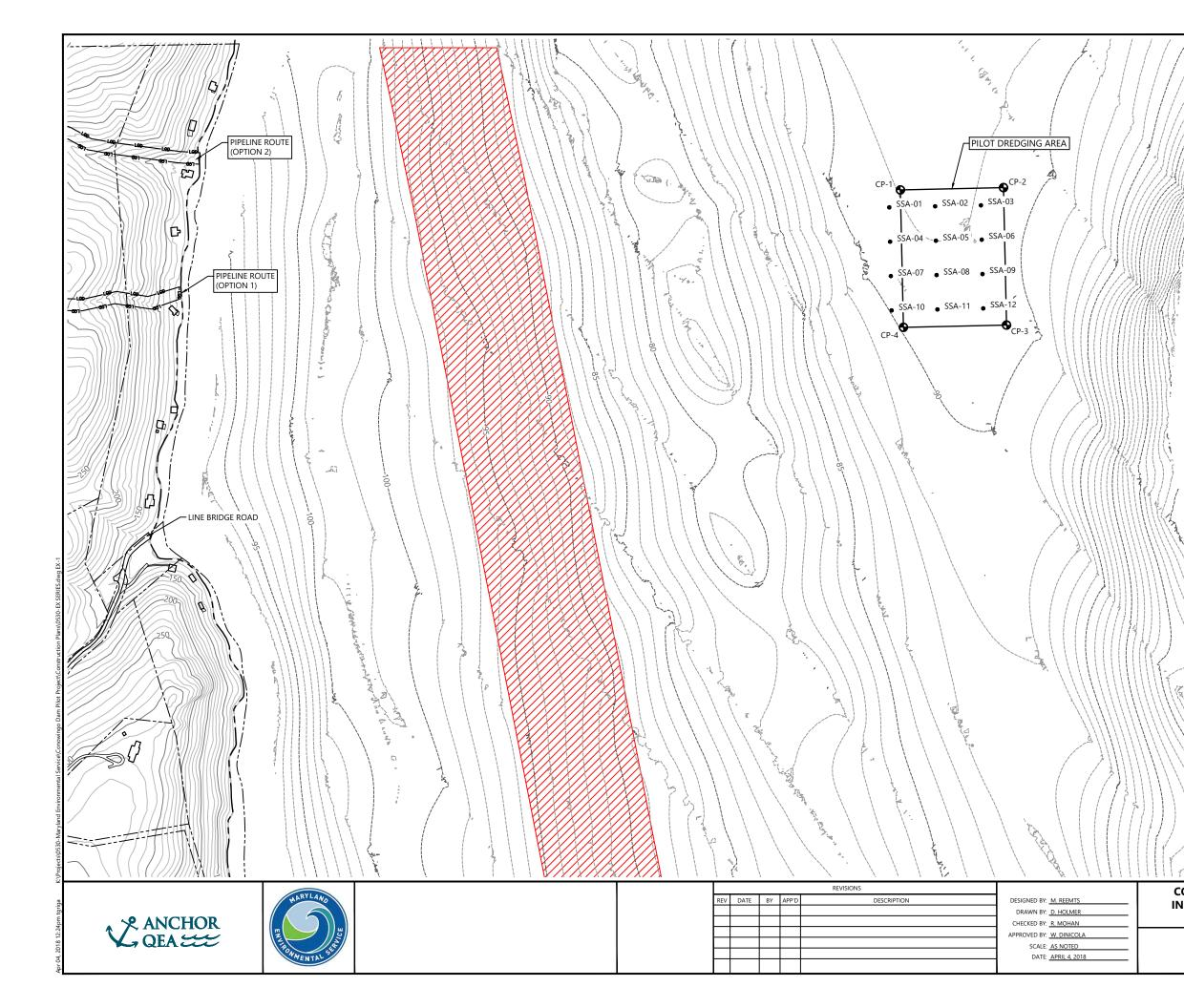
ILIZED CONSTRUCTION ENTRANCE (SCE)

ABBREVIATIONS:

0	AT
Ē	CENTERLINE
Δ	DELTA
	DEGREE
	FEET
	INCHES
AC	ASPHALT CONCRETE
ALIGN	ALIGNMENT
AVE	AVENUE
CB	CATCH BASIN
CONC.	CONCRETE
	CONSTRUCT
CT	COURT
DIA	DIAMETER
DR	DRIVE
DIP	DUCTILE IRON PIPE
	EAST
EL	ELEVATION
XIST.	EXISTING
T	FEET
-	HEIGHT
HMAC	HOT MIX ASPHALT CONCRETE
	HORIZONTAL
D	IDENTIFICATION
.D.	INSIDE DIAMETER
E	INVERT ELEVATION
N	LANE
R	LEFT AND RIGHT
F	LINEAR FEET
MAX.	MAXIMUM
MH	MANHOLE
MIN.	MINIMUM
N	NORTH
NE	NORTH EAST
N.T.S.	NOT TO SCALE
OHWL	ORDINARY HIGH WATER LINE
P.C.	POINT ON CURVE
PKWY.	PARKWAY
PVMT.	
	PAVEMENT
PT	POINT OF TANGENCY
PVC	POINT OF VERTICAL CURVATURE
PVI	POINT OF VERTICAL INTERSECTION
PVT	POINT OF VERTICAL TANGENCY
PC	POINT OF CURVATURE
र	RADIUS
RCP	REINFORCED CONCRETE PIPE
RD	ROAD
RMP	
	REINFORCED METAL PIPE
RT	RIGHT
5	SOUTH OR SLOPE
SDMH	STORM DRAIN MANHOLE
SD	STORM DRAIN
SS	SANITARY SEWER
SSMH	SANITARY SEWER MANHOLE
STA.	STATION
	STORM SEWER
STS.	
ST	STREET
SW	SOUTHWEST
TOP	TOP OF PIPE
TSS	TEMPORARY SIGN SUPPORT
TYP.	TYPICAL
VAR.	VARIES
VERT.	VERTICAL
VC	VERTICAL CURVE
N	WEST







CONTROL POINTS						
POINT #	NORTHING	EASTING				
CP-1	748561.1	1528590.3				
CP-2	748571.1	1529040.1				
CP-3	747971.2	1529053.4				
CP-4	747961.2	1528603.5				

GEC	DTECHNICAL C	ORES					
CORE #	NORTHING	EASTING					
SSA-01	748485.0	1528541.9					
SSA-02	748489.4	1528741.9					
SSA-03	748493.9	1528941.8					
SSA-04	748335.0	1528545.3 1528745.2 1528945.2 1528548.6					
SSA-05	748339.5						
SSA-06	748343.9						
SSA-07	748185.1						
SSA-08	748189.5	1528748.2 1528948.5 1528551.9 1528751.9 1528951.8					
SSA-09	748193.9						
SSA-10	748035.1						
SSA-11	748039.5						
SSA-12	748044.0						

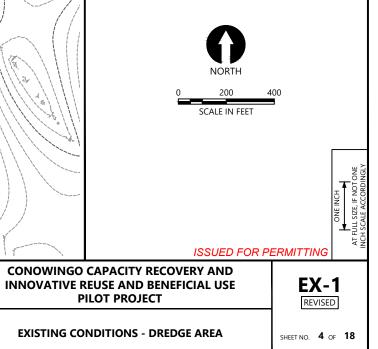
LEGEND:

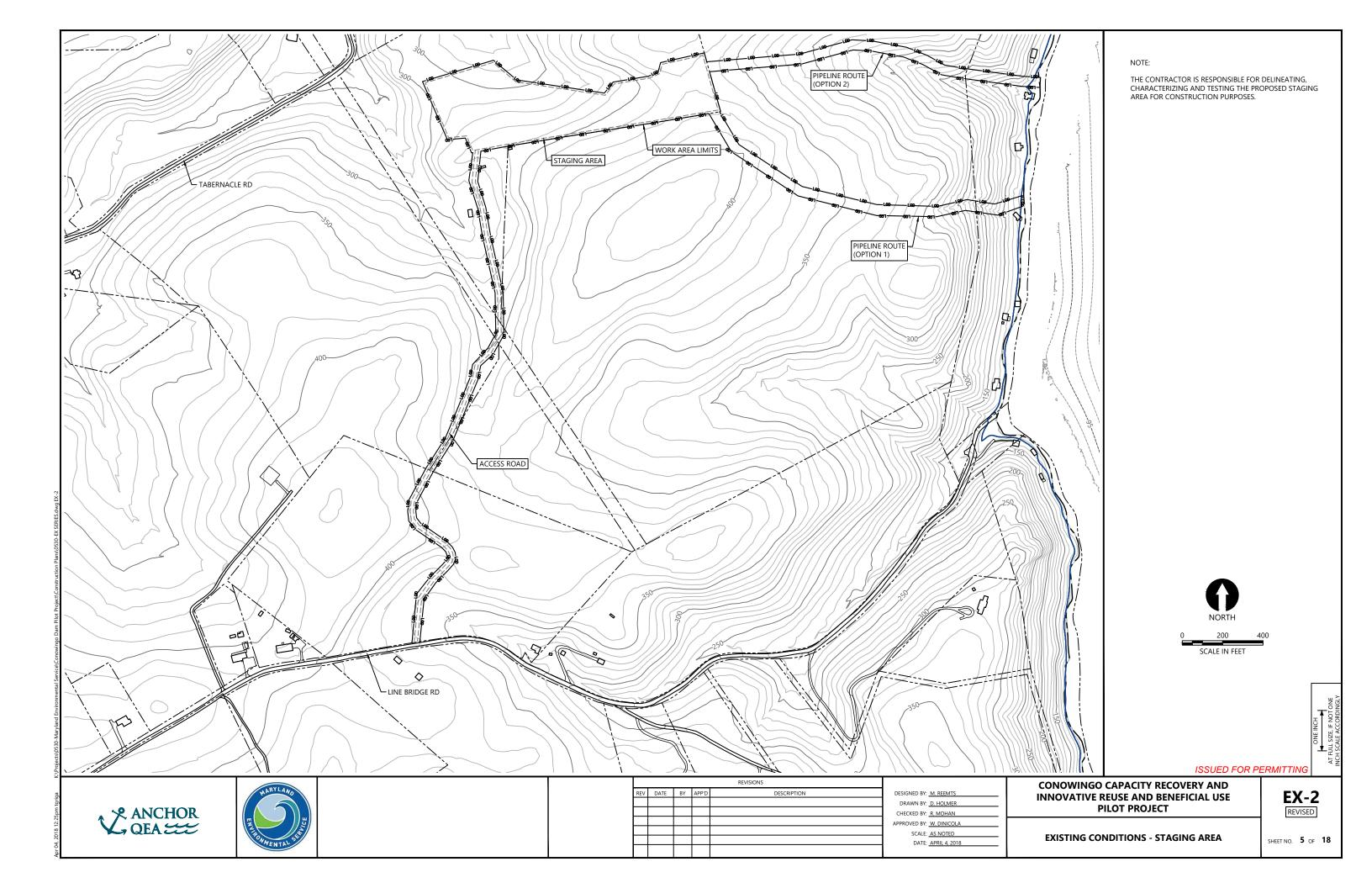


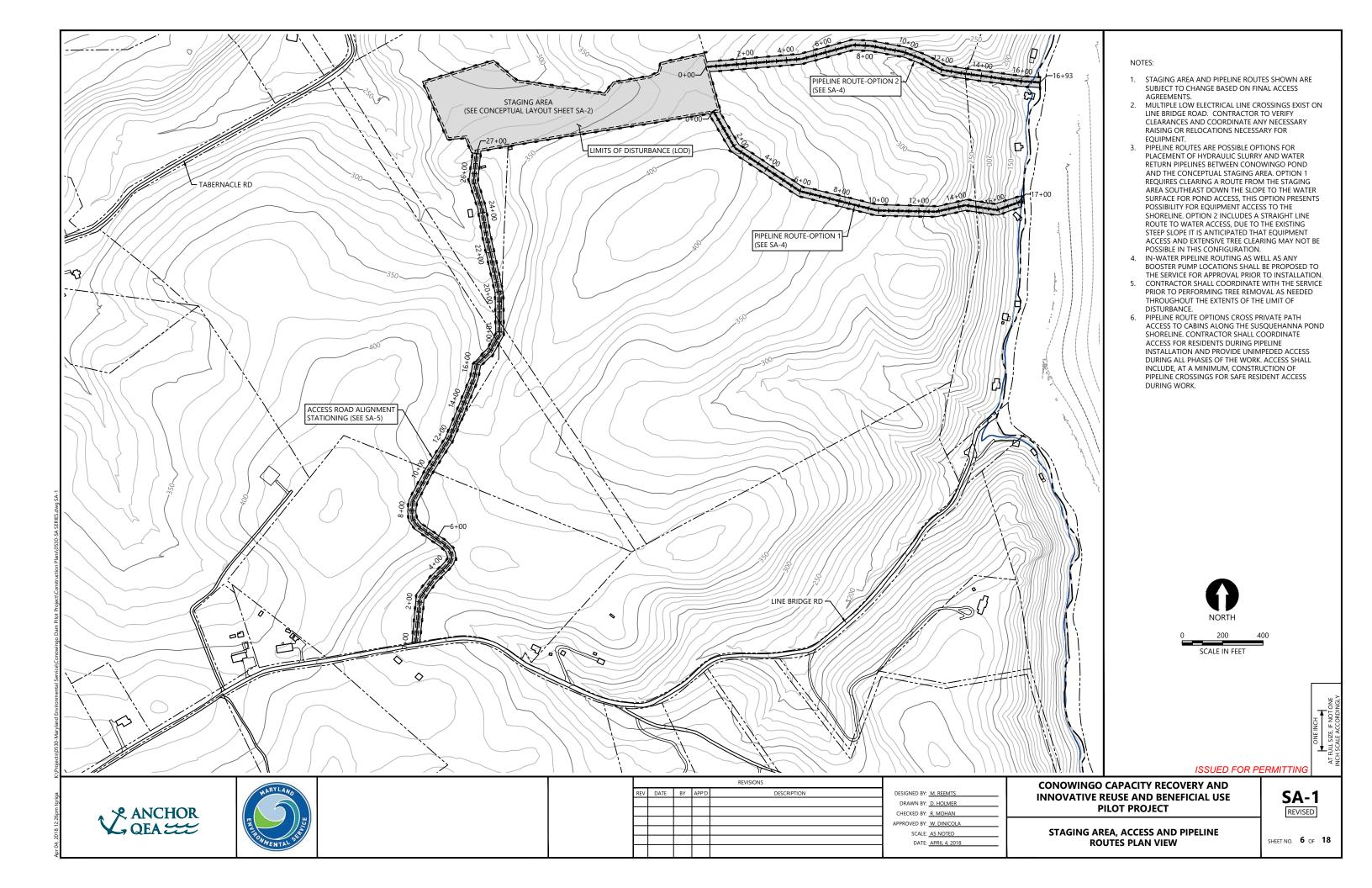
RESTRICTED AREA

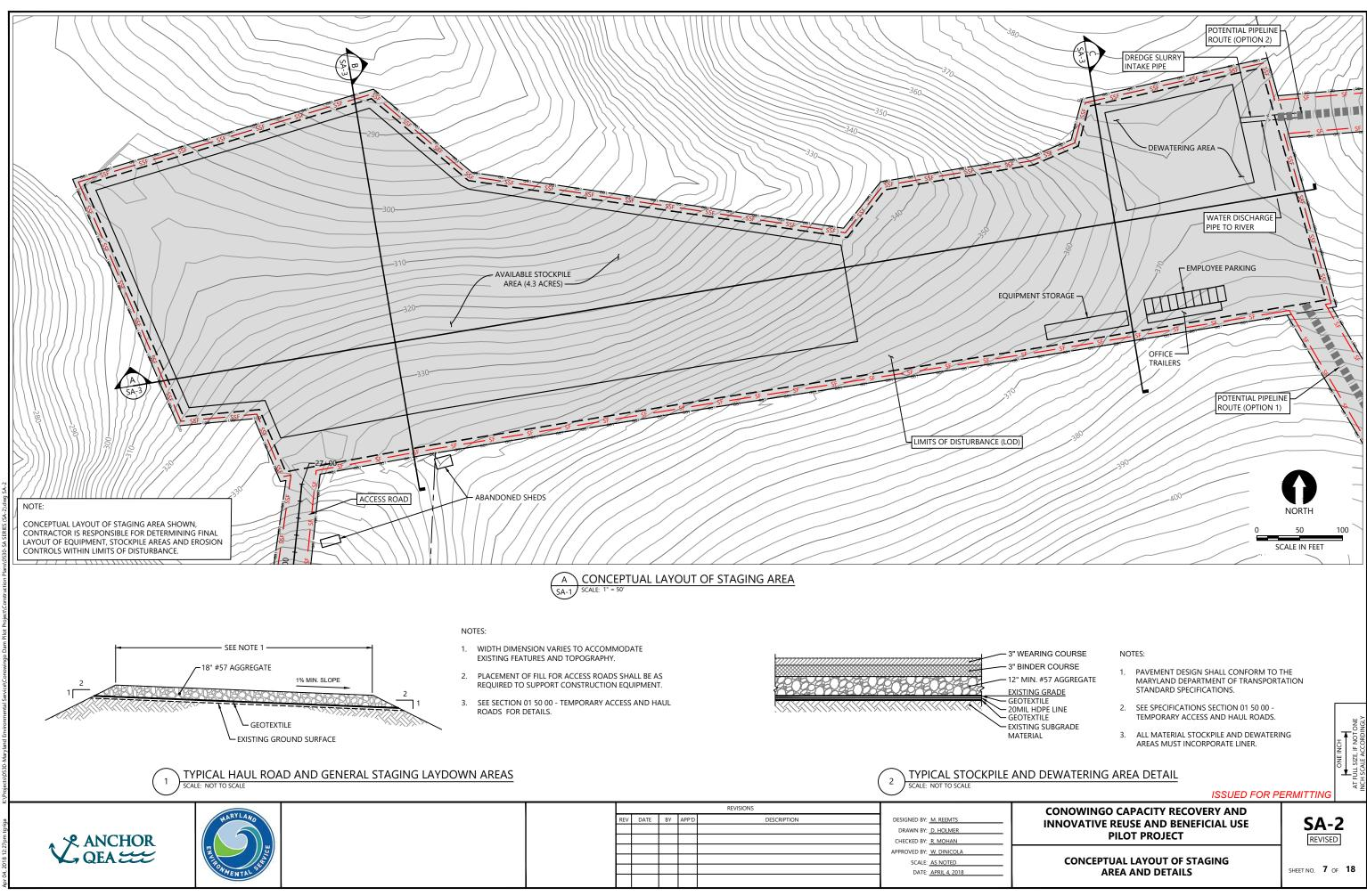
NOTE:

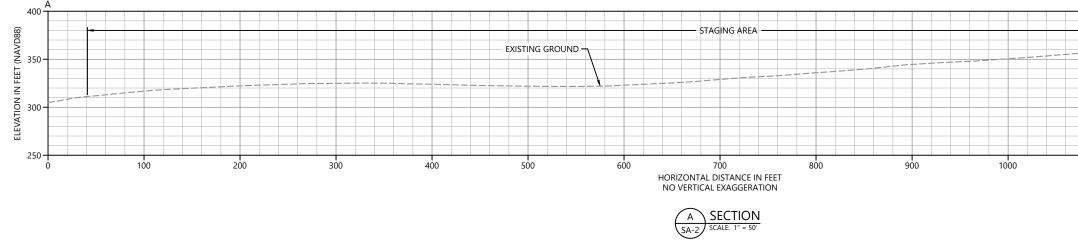
NO ANCHORING, SPUDDING, OR DRAGGING ALLOWED WITHIN RESTRICTED AREA SHOWN. ALL PIPELINES MUST BE FLOATED ACROSS THIS AREA AND MAY NOT BE ON BOTTOM.

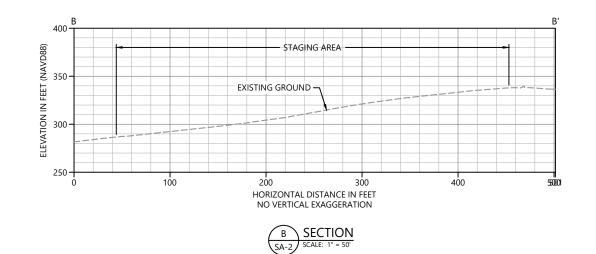









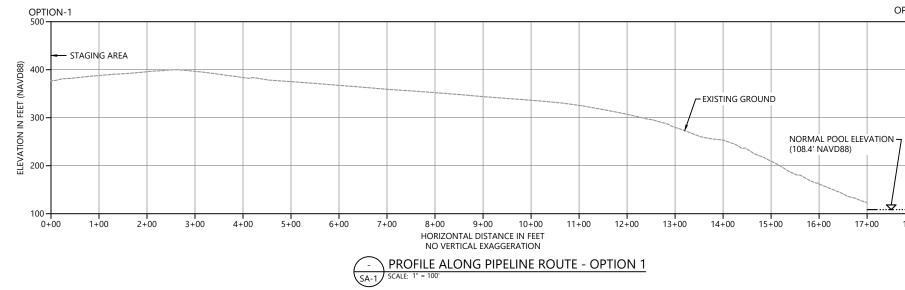


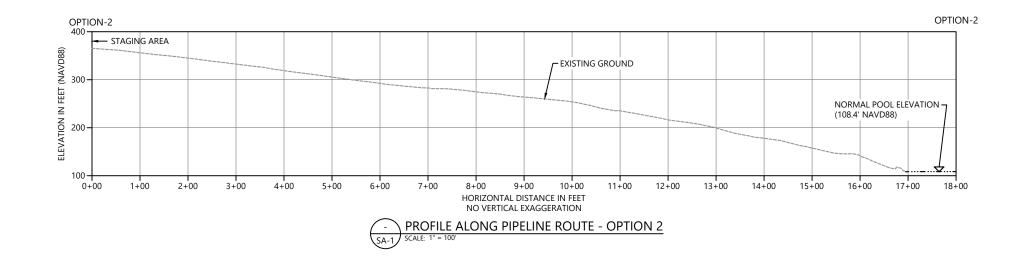




								REVISIONS	
	MARYLANO			REV	DATE	BY	APP'D	DESCRIPTION	DESIGNED BY: M. REEMTS
	THE HOLMENTAL STAT								DRAWN BY: D. HOLMER
A SCHOR									CHECKED BY: R. MOHAN
1 OTA LILL									APPROVED BY: W. DINICOLA
V, QEA						_			SCALE: AS NOTED
						_		DATE: APRIL 4, 2018	

27 pm tgriga K.\Projects(0530-Maryland Environmental Service\Conowingo Dam Pilot Project\Construction Plans(0530-SA SERIES (SA






							REVISIONS	
	MARYLAND		REV	DATE	BY	APP'D	DESCRIPTION	DESIGNED BY: M. REEMTS
								DRAWN BY: D. HOLMER
A SCHOR								CHECKED BY: R. MOHAN
								APPROVED BY: W. DINICOLA
K QEA TIT	The state							SCALE: AS NOTED
	WMENTAL S						DATE: APRIL 4, 2018	



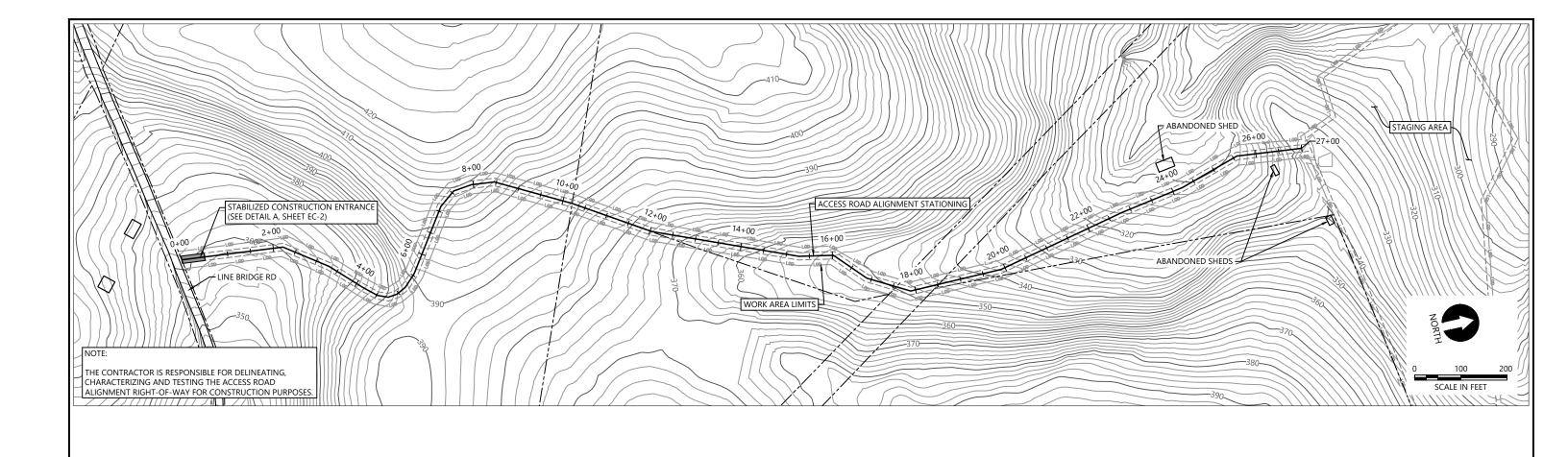
ISSUED FOR PERMITTING

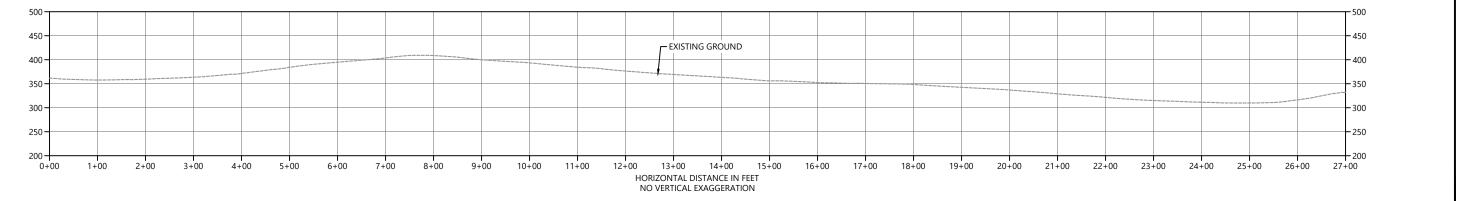
CONOWINGO CAPACITY RECOVERY AND INNOVATIVE REUSE AND BENEFICIAL USE PILOT PROJECT






SHEET NO. 9 OF 18









ŢĮ **1** AT AT

ISSUED FOR PERMITTING



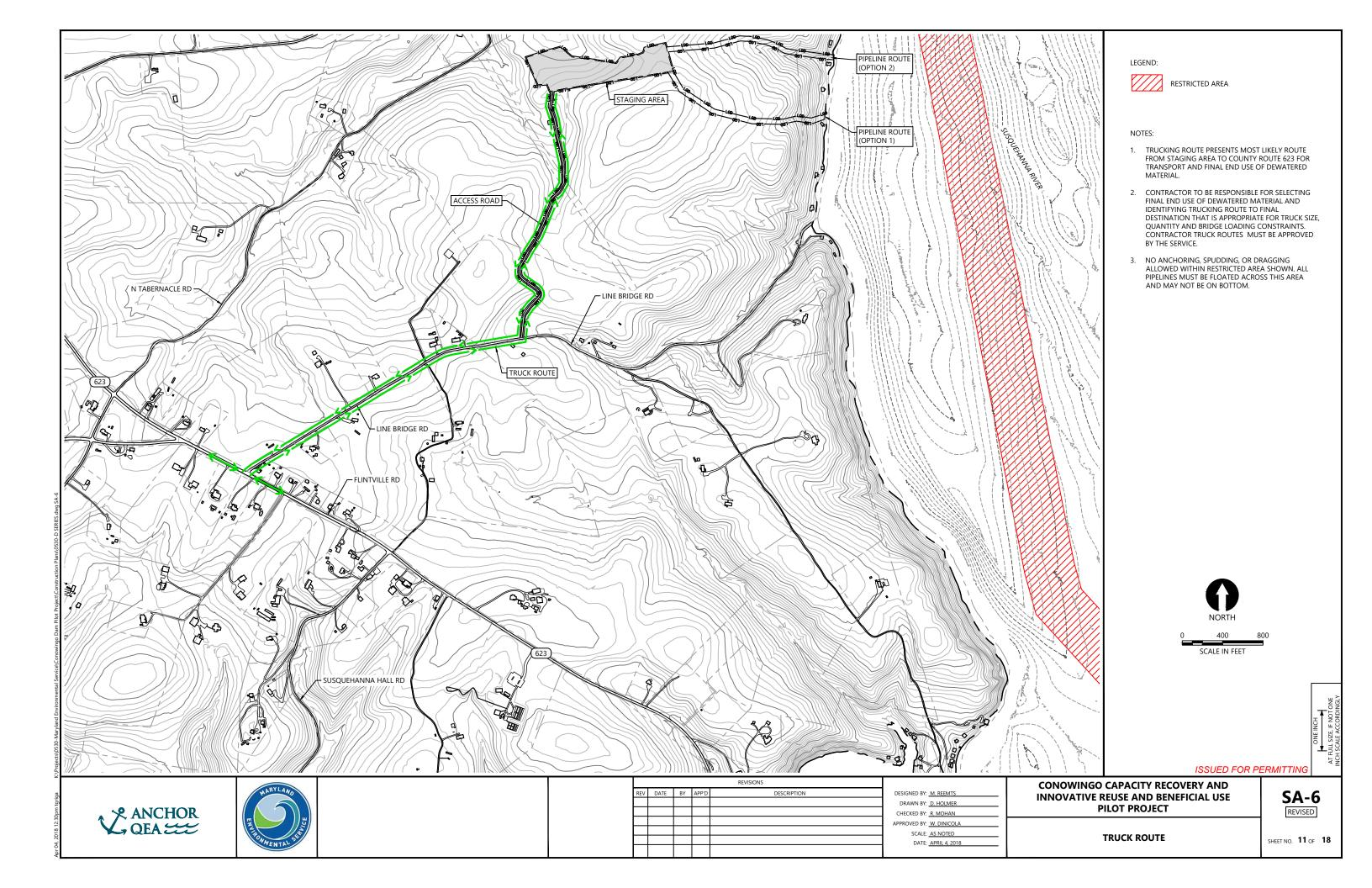
ACCESS ROAD PLAN AND PROFILE

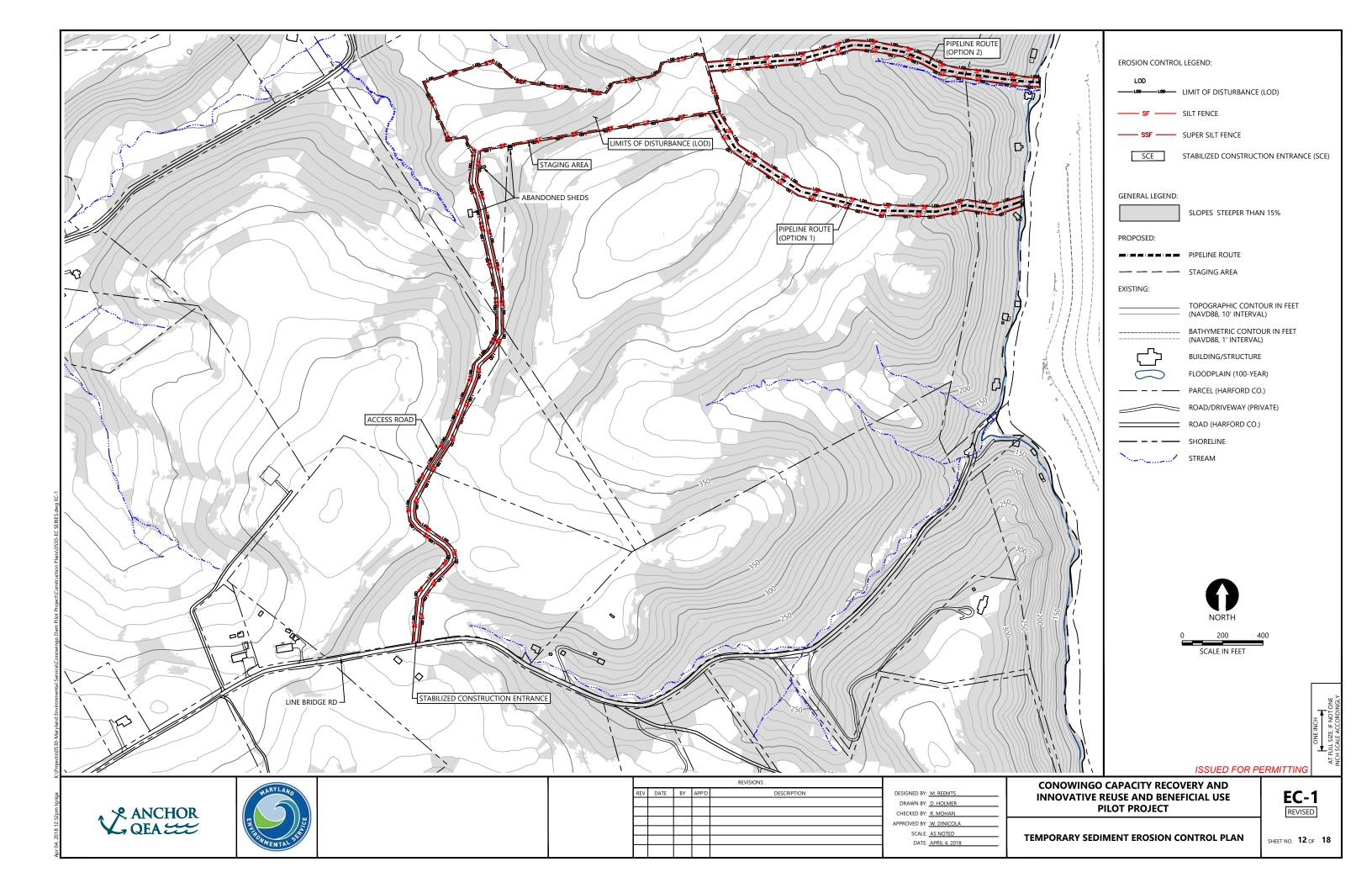
CONOWINGO CAPACITY RECOVERY AND

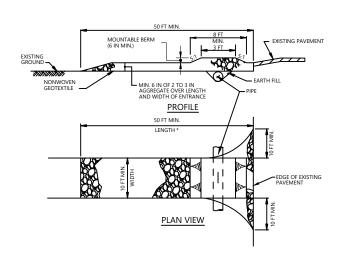
INNOVATIVE REUSE AND BENEFICIAL USE

PILOT PROJECT

SHEET NO. 10 OF 18



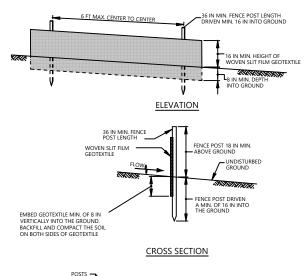


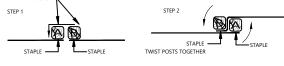


STABILIZED CONSTRUCTION ENTRANCE CONSTRUCTION SPECIFICATIONS

- PLACE STABILIZED CONSTRUCTION ENTRANCE IN ACCORDANCE WITH THE APPROVED PLAN. 1. VEHICLES MUST TRAVELOVER THE ENTIRE LENGTH OF THE SCE. USE MINIMUM LENGTH OF 50 FEET (*30 FEET FOR SINGLE RESIDENCE LOT). USE MINIMUM WIDTH OF 10 FEET. FLARE SCE 10 FEET MINIMUM AT THE EXISTING ROAD TO PROVIDE A TURNING RADIUS.
- 2. PIPE ALL SURFACE WATER FLOWING TO OR DIVERTED TOWARD THE SCE UNDER THE ENTRANCE, MAINTAINING POSITIVE DRAINAGE. PROTECT PIPE INSTALLED THROUGH THE SCE WITH A MOUNTABLE BERM WITH 5:1 SLOPES AND A MINIMUM OF 12 INCHES OF STONE OVER THE PIPE. PROVIDE PIPE AS SPECIFIED ON APPROVED PLAN. WHEN THE SEE IS LOCATED AT A HIGH SPOT AND HAS NO DRAINAGE TO CONVEY, A PIPE IS NOT NECESSARY. A MOUNTABLE BERM IS REQUIRED WHEN SCE IS NOT LOCATED AT A HIGH SPOT.
- PREPARE SUBGRADE AND PLACE NONWOVEN GEOTEXTILE, AS SPECIFIED IN SECTION H-1 MATERIALS.
- 4. PLACE CRUSHED AGGREGATE (2 TO 3 INCHES IN SIZE) OR EQUIVALENT RECYCLED CONCRETE (WITHOUT REBAR) AT LEAST 6 INCHES DEEP OVER THE LENGTH AND WIDTH OF THE SCE.
- 5. MAINTAIN ENTRANCE IN A CONDITION THAT MINIMIZES TRACKING OF SEDIMENT, ADD STONE OR MARE OTHER REPAIRS AS CONDITIONS DEMAND TO MAINTAIN CLEAN SUBJUCENT ADD STOLE OF MARE OTHER REPAIRS AS CONDITIONS DEMAND TO MAINTAIN CLEAN SUBFACE, MOUNTABLE BERM, AND SPECIFIED DIMENSIONS. IMMEDIATELY REMOVE STONE AND/OR SEDIMENT SPILLED, DROPPED, OR TRACKED ONTO ADJACENT ROADWAY BY VACUUMING, SCRAPING, AND/OR SWEEPING. WASHING ROADWAY TO REMOVE MUD TRACKED ONTO PAVEMENT IS NOT ACCEPTABLE UNLESS WASH WATER IS DIRECTED TO AN APPROVED SEDIMENT CONTROL PRACTICE.

STABILIZED CONSTRUCTION ENTRANCE (A)SCALE: NOT TO SCALE







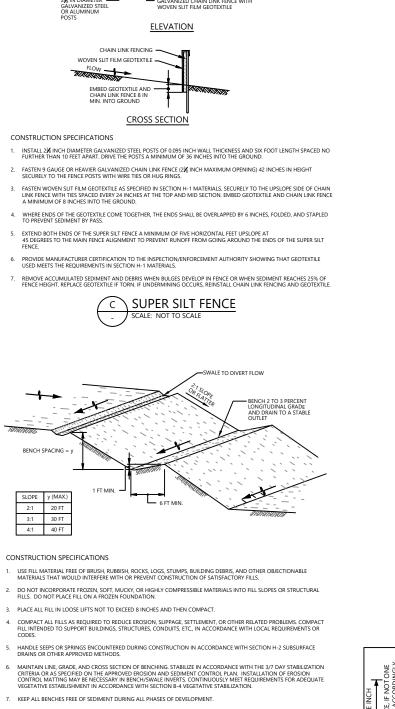
SILT FENCE CONSTRUCTION SPECIFICATIONS

- USE WOOD POSTS 1³/₄ X 1³/₄ ± J⁶ INCH (MINIMUM) SQUARE CUT OF SOUND QUALITY HARDWOOD. AS AN ALTERNATIVE TO WOODEN POST USE STANDARD "T" OR "U" SECTION STEEL POSTS WEIGHING NOT LESS THAN 1 POUND PER LINEAR FOOT.
- 2. USE 36 INCH MINIMUM POSTS DRIVEN 16 INCH MINIMUM INTO GROUND NO MORE THAN 6 FEET APART
- 3. USE WOVEN SLIT FILM GEOTEXTILE AS SPECIFIED IN SECTION H-1 MATERIALS AND FASTEN GEOTEXTILE SECURELY TO UPSLOPE SIDE OF FENCE POSTS WITH WIRE TIES OR STAPLES AT TOP AND MID-SECTION.
- PROVIDE MANUFACTURER CERTIFICATION TO THE AUTHORIZED REPRESENTATIVE OF THE INSPECTION/ENFORCEMENT AUTHORITY SHOWING THAT THE GEOTEXTILE USED MEETS THE REQUIREMENTS IN SECTION H-1 MATERIALS.
- 5. EMBED GEOTEXTILE A MINIMUM OF 8 INCHES VERTICALLY INTO THE GROUND. BACKFILL AND COMPACT THE SOIL ON BOTH SIDES OF FABRIC.
- 6. WHERE TWO SECTIONS OF GEOTEXTILE ADJOIN: OVERLAP, TWIST, AND STAPLE TO POST IN ACCORDANCE WITH THIS DETAIL. EXTEND BOTH ENDS OF THE SILT FENCE A MINIMUM OF FIVE HORIZONTAL FEET UPSLOPE AT 45 DEGREES TO THE MAIN FENCE ALIGNMENT TO PREVENT RUNOFF FROM GOING AROUND THE ENDS OF THE SILT FENCE.
- 8. REMOVE ACCUMULATED SEDIMENT AND DEBRIS WHEN BULGES DEVELOP IN SILT FENCE OR WHEN SEDIMENT REACHES 25% OF FENCE HEIGHT. REPLACE GEOTEXTILE IF TORN. IF UNDERMINING OCCURS, REINSTALL FENCE.





EVISIONS	
DESCRIPTION	DESIGNED BY: M. REEMTS
	DRAWN BY: D. HOLMER
	CHECKED BY: R. MOHAN
	APPROVED BY: W. DINICOLA
	SCALE: AS NOTED
	DATE: APRIL 4, 2018



10 FT MAX

CHAIN LINK FENCE WITH

GROUND SURFACE



ISSUED FOR PERMITTING

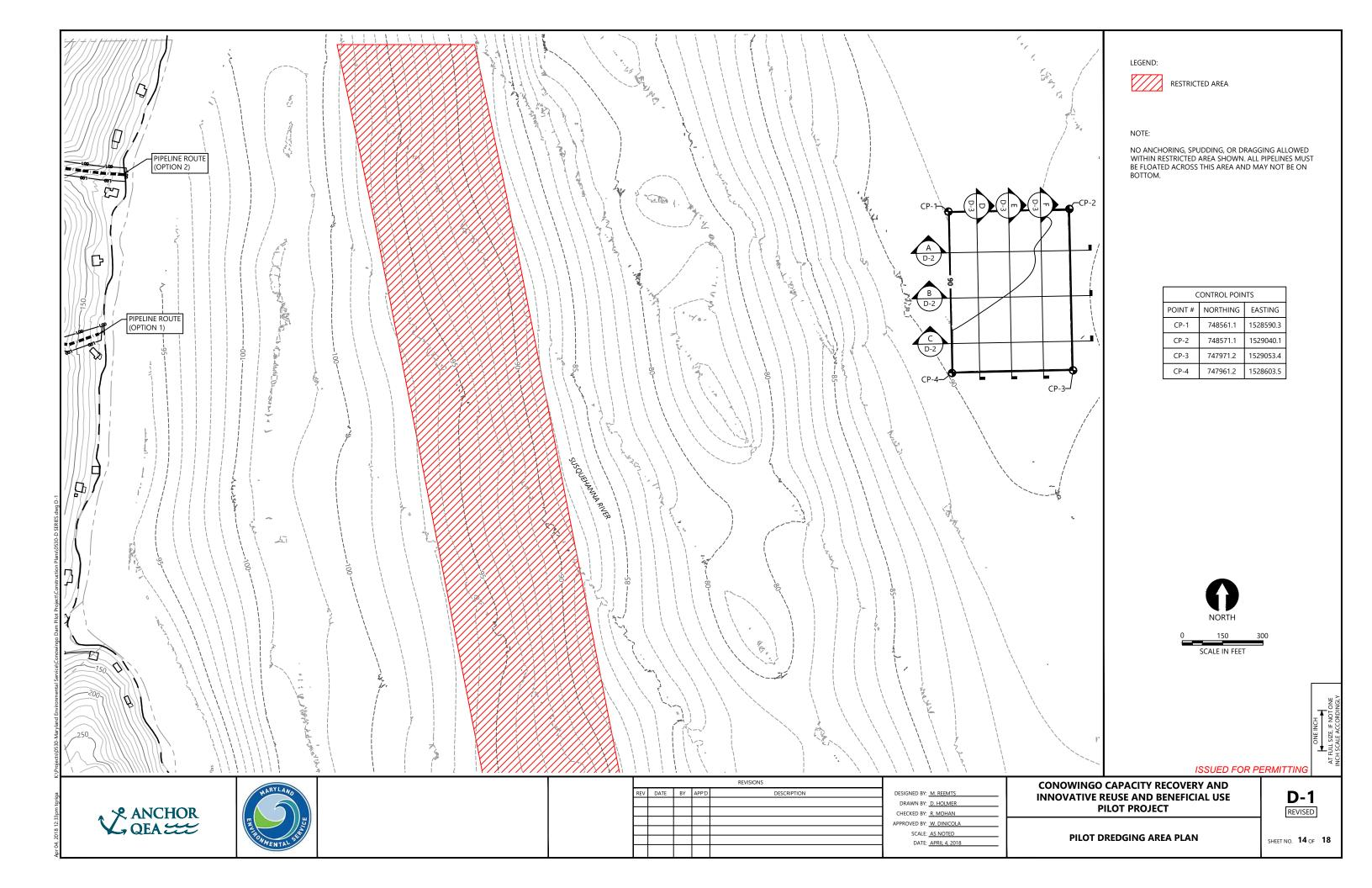
CONOWINGO CAPACITY RECOVERY AND **INNOVATIVE REUSE AND BENEFICIAL USE PILOT PROJECT**

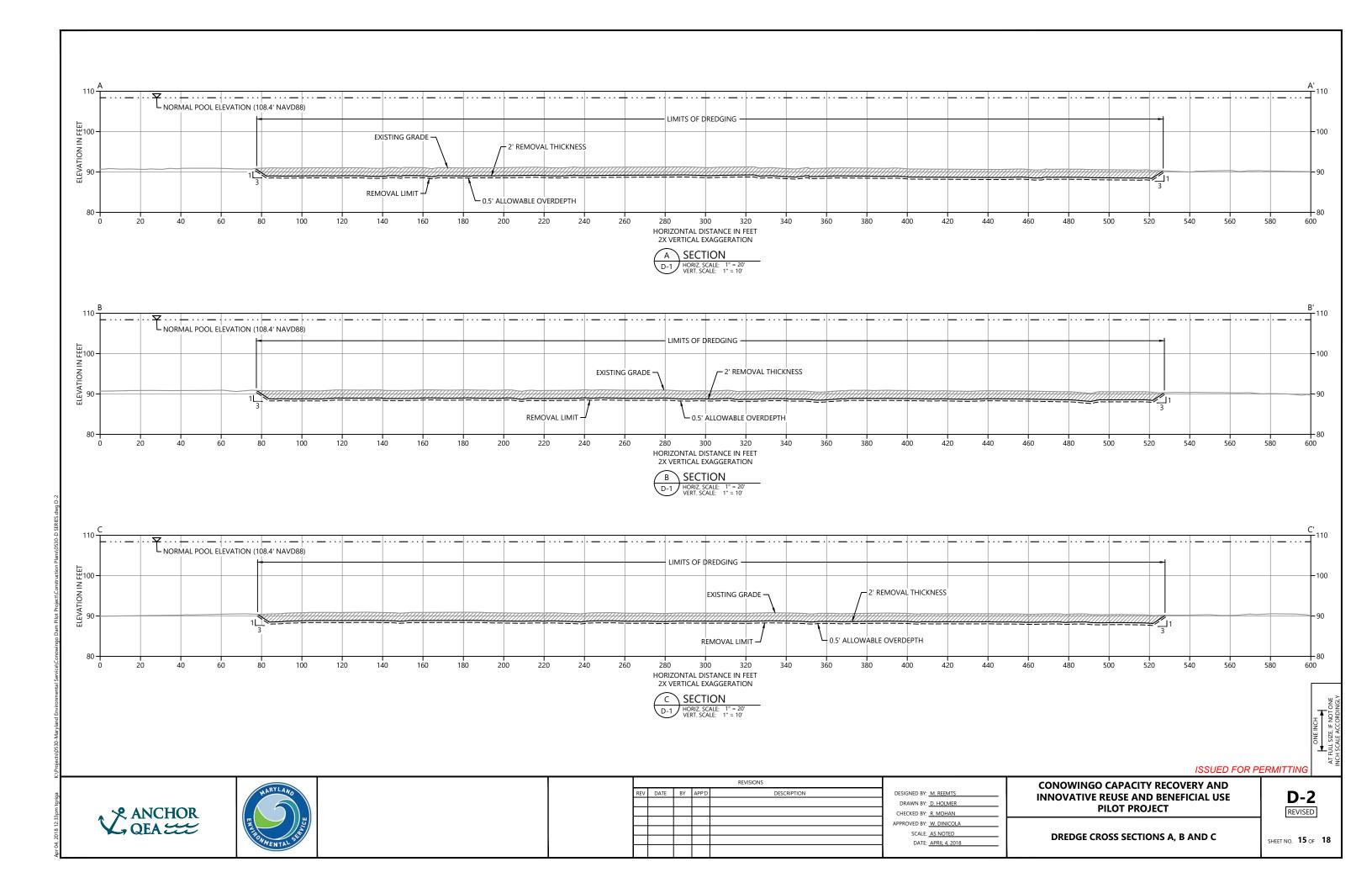
EC-2


ĺ**±**∃

TEMPORARY SEDIMENT EROSION CONTROL DETAILS

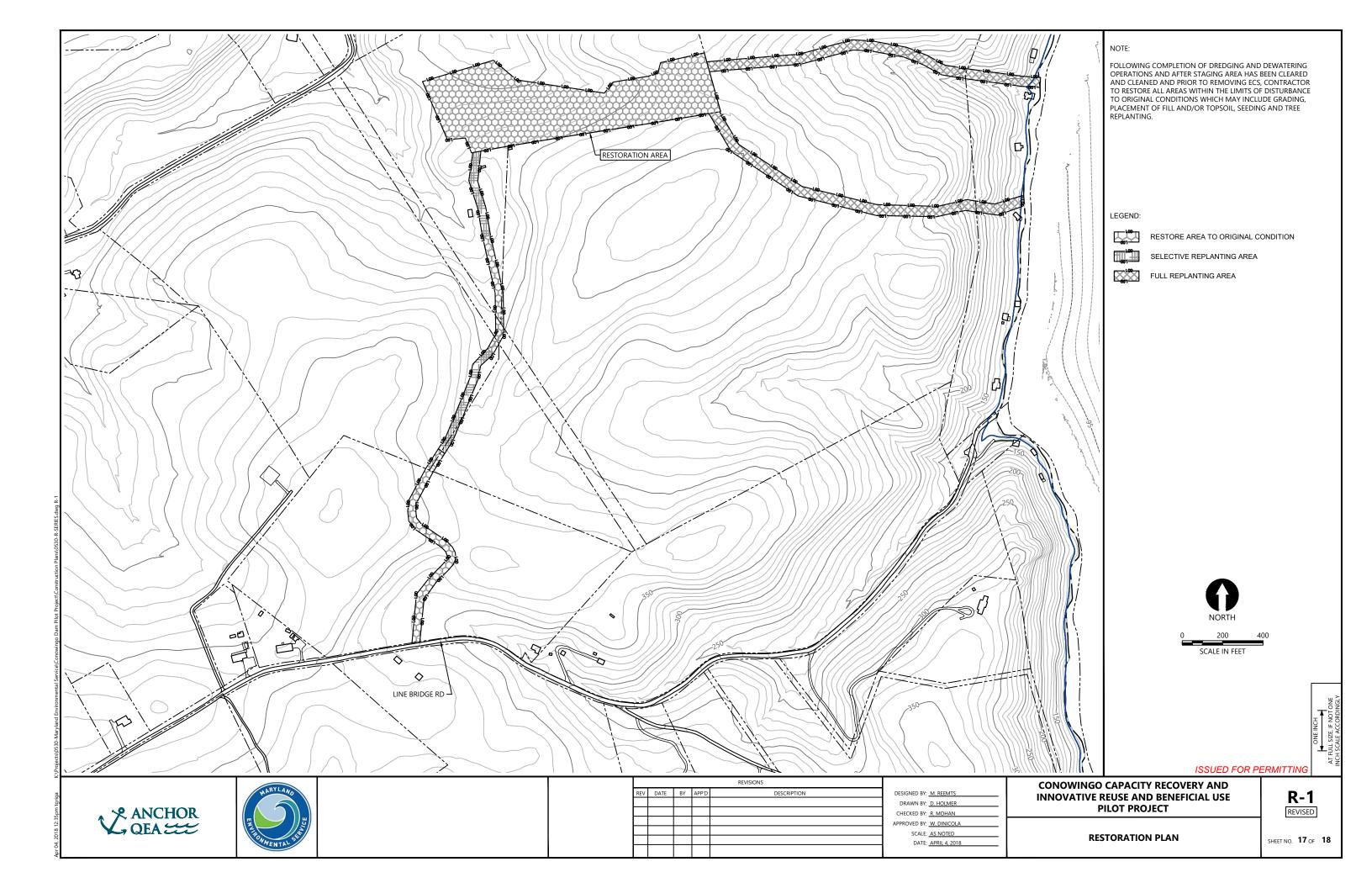
SHEET NO. 13 OF 18

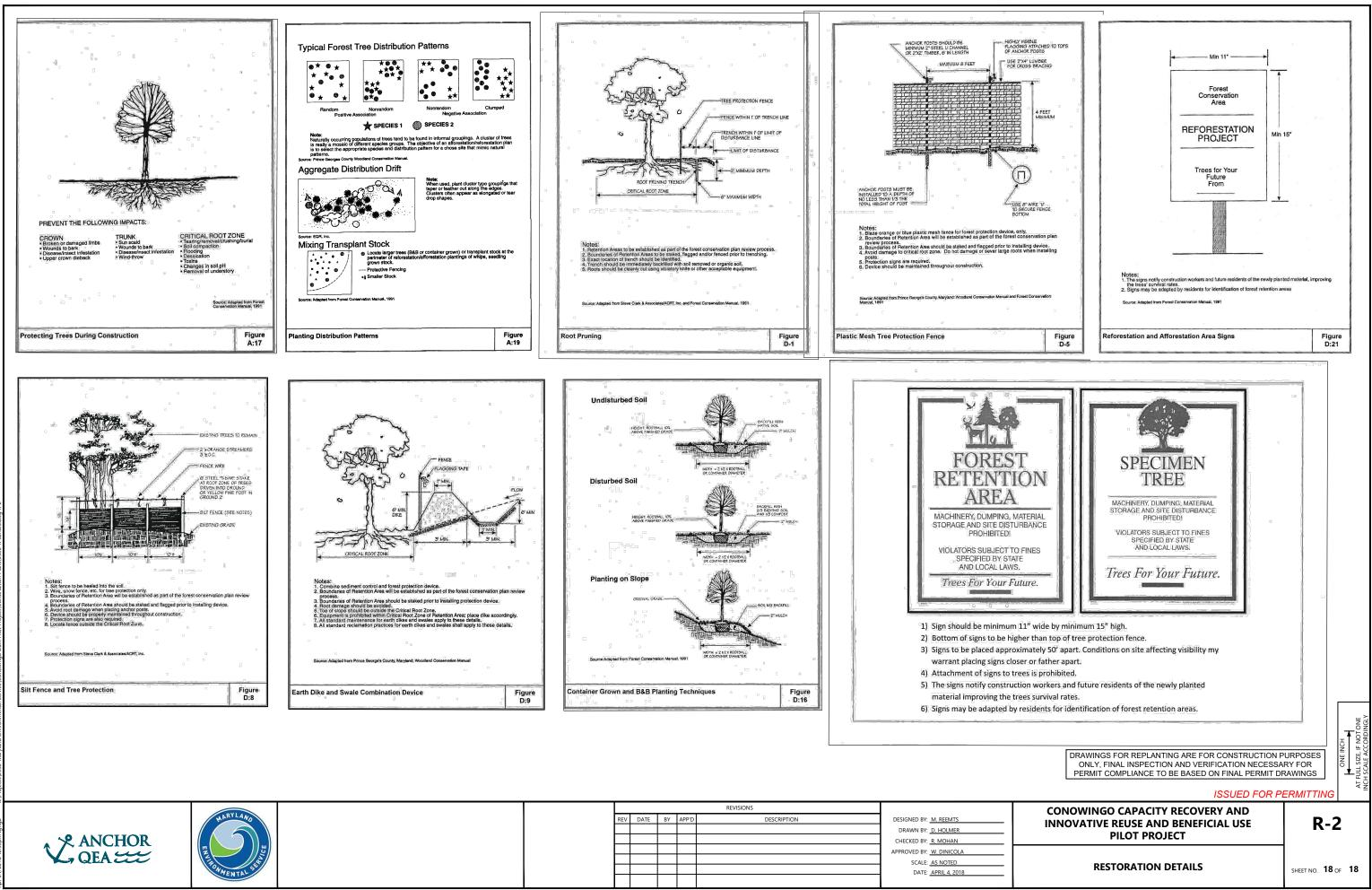












	REVISIONS						REVISIONS		
	MARYLAND			REV	DATE	BY	APP'D	DESCRIPTION	DESIGNED BY: M. REEMTS
									DRAWN BY: D. HOLMER
A SCHOR									CHECKED BY: R. MOHAN
	2								APPROVED BY: W. DINICOLA
V, QEA	TROWNENTAL ST								SCALE: AS NOTED
									DATE: APRIL 4, 2018

Attachment 2:

Dredging, Transport, & Dewatering Summary

Attachment 2: Hydraulic Dredging, Material Transport, and Dewatering Summary

Dredging

For the proposed Pilot Project, hydraulic dredging will be conducted in the Susquehanna River within the dredge area (Attachment 1, Figure EX-1). The dredging depth will be 2.5 feet, which will result in a total dredging volume of 25,000 cubic yards.

Hydraulic dredging uses a floating dredge with a cutterhead or other attachment to loosen the sediment, mixing with site water, and then pumping the combined sediment and water slurry from the dredging location via pipeline to a landside staging area. Hydraulic dredging was selected as the method for dredging because it simplifies the transport and offloading of sediment and minimizes turbidity generation through the hydraulic collection and transport process. The proposed dredge area lies in water ranging from 18 feet to 20 feet and is subject to ongoing downstream current from the river. The combination of water depth, river currents, and sediment transport requires the use of a hydraulic dredge, and the cutterhead will minimize the likelihood of generating turbidity. It is anticipated that potential increases in turbidity will be minor, temporary, and localized at the point of dredging; therefore, turbidity curtains will not be necessary during dredging operations.

Booster Pump

To transport the dredged sediment from the target dredge area, the dredged material pipeline will run from the dredge, across the surface of the Susquehanna River, to the shoreline and up to the staging area for dewatering. Because the land surface slopes substantially toward the Susquehanna River from the staging area, it is anticipated that at least one booster pump will be located on a float in the nearshore area to provide the lift needed to get the material up to the staging area. Additional booster pumps may be required in the Susquehanna River, depending on final contractor plans and selected equipment. All in-water equipment, including the dredge, pipeline, booster pumps, and support vessels, will be marked and lighted at night according to US Coast Guard regulations.

Pipeline Options

There are two potential pipeline route options identified for this project (Attachment 1, Figure ES-2). Pipeline routes would support up to three 12-inch HDPE transport lines, including the dredged material slurry line, the return water line, and a potential secondary water intake line, as well as minor access for small equipment and personnel. Pipelines will be routed through the limit of disturbance (LOD) to avoid existing trees and to limit the extent of tree clearing wherever possible. Option 1 (the southern option) is approximately 1,750 linear feet and does not include any impacts to wetlands or streams. However, Option 1 includes a steep slope (greater than 2.5H:1V) that would severely restrict access for pipeline construction and maintenance. In addition, construction of the pipeline within the Option 1 LOD would have an increased potential for erosion along the steep slopes.

Option 2 (the northern option) is approximately 1,680 linear feet and does not include any impacts to wetlands or streams. This route follows an existing open gully with grades that are more conducive to access for pipeline construction and maintenance. Pipelines will be routed through existing trees as possible to limit tree clearing and the pipeline will be staked in place to prevent shifting or movement. The LOD will avoid an existing ephemeral stream and all work will be outside of the stream buffer. Therefore, because there are no impacts to existing

Attachment 2: Hydraulic Dredging, Material Transport, and Dewatering Summary

resources, the slopes are not steep, and less grading will be required for construction, Option 2 is the preferred pipeline access route.

Staging Area Dewatering Process

Once the dredged material enters the staging area via pipeline, the material runs through a series of steps to separate sediment particles from the transport water in the mixture. The process at the staging area fully contains the water throughout the dewatering process, starting with the initial dredged material mixture until clear water is piped to the Susquehanna River through a separate pipeline. Figure 1 is a flow diagram that summarizes the general processes anticipated for the dewatering of the dredged sediment and handling of process water at the staging area. Exact details of the individual dewatering steps will vary slightly depending on the contractor-selected dewatering methods. Typical mechanical dewatering methods first remove the coarse material (sands and gravels) by screens, hydrocyclone, or other methods. Remaining fines suspended in the slurry are transported to belt filter presses or plate and frame presses for additional solids removal. Remaining water with limited fines would be directed to a clarifier or other settling system for final fines removal prior to discharge. Final discharge would utilize a pump from the clarifier to discharge clear water directly to the Susquehanna River via a separate discharge line following the same pipeline route. The discharge line will be run offshore and supported on floats to avoid bank erosion from the discharged water.

Staging Area Stormwater Management

To manage the dewatered sediments, construction of the staging area will include a constructed pad specifically for dredged material dewatering and material stockpiling that will be lined to collect site water. Supplemental site water, such as precipitation and any remaining free water draining from stockpiled sediments, will be collected from the staging area pad, run through the processing system before also being transported back to the Susquehanna River for discharge. Daily monitoring of turbidity in the discharge water will be conducted at the discharge point.

Attachment 2: Hydraulic Dredging, Material Transport, and Dewatering Summary

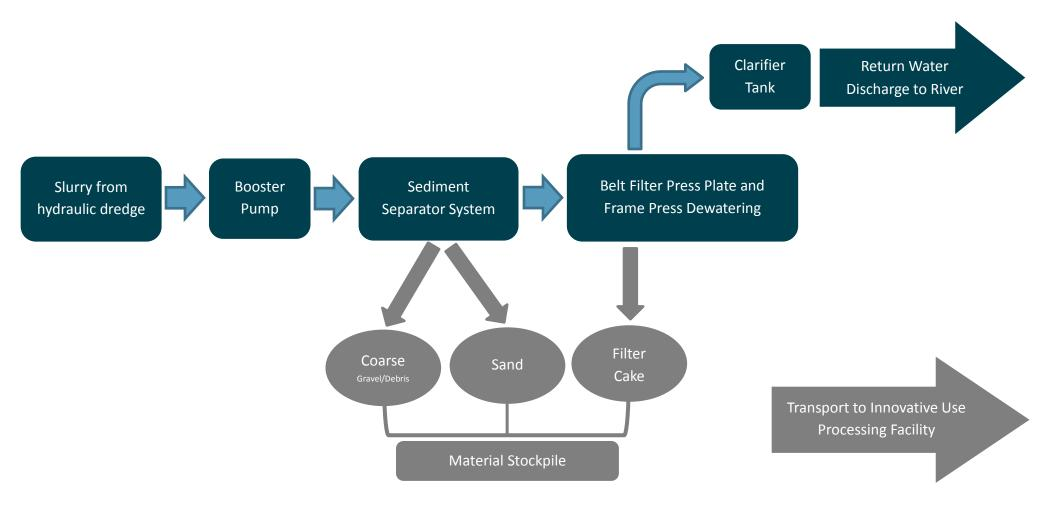


Figure 1. Dewatering process of the dredged material at the staging area

Attachment 3:

Alternative Site Analysis

Attachment 3: Alternative Site Analysis

Dredging Area

Because one of the goals of the Conowingo Pilot Project is to beneficially reuse or innovatively use the dredged material within the State of Maryland, initial site selection for the dredging area focused on identifying a site with predominantly sandy dredged material that could be readily dewatered and processed for innovative reuse and/or beneficial use. The entire extent of the Reservoir located within the State of Maryland was initially reviewed for identification of potential dredging areas. Maryland Geological Survey (MGS) reviewed the results of a bathymetric survey of the Conowingo Reservoir to identify areas with appropriate water depths and surface conditions that indicated the potential for sandy surface materials. Several areas within the northern area of the Reservoir were identified, and MGS conducted field surveys that included hand probing and sediment coring to determine bottom conditions. Once preliminary field investigations indicated one target area that met the project criteria, sediment sampling was conducted in the area that had the greatest proportion of sandy material. Sediment samples were collected from a total of nine locations and submitted for physical and chemical characterization. The dredging area selected for the project is approximately five acres in size and located approximately five miles north of the Conowingo Dam, in the eastern portion of the Conowingo Reservoir (Figure 1).

Staging Area Location

A Geographic Information Systems (GIS)-level analysis was completed to identify potential options for dredged material staging areas. The GIS analysis was an initial analysis that identified parcel owners, land use, and zoning approvals, and also incorporated information about existing wetland area from the National Wetland Inventory (NWI) maps and a list of known cultural resource areas. The boundary used in the GIS analysis included the area between Conowingo Dam and the Maryland–Pennsylvania border on both sides of the Conowingo Reservoir. Several factors were used to identify potential staging area locations within the boundary for additional data gathering before final site selection.

Western Shoreline (Harford County) versus Eastern Shoreline (Cecil County)

Review of the land use data for the western and eastern shorelines of the Reservoir indicated that a railroad line runs along the entire eastern shoreline. Because the Conowingo Pilot Project is a hydraulic dredging project, the dredged material will be transported via hydraulic pipeline from the dredging area to the staging area. The railway is active; therefore the pipeline would not be able to cross the tracks, severely limiting project access to potential staging areas in Cecil County for this project. The only available location for a pipeline route is under the low-clearance bridge at the mouth of Conowingo Creek, located approximately three miles south of the target dredging area. While this area may allow pipeline access to the shoreline, the limited clearance of the bridge (typically less than 5 feet) would restrict access to the pipeline for maintenance. In addition, this shoreline access point is not close to the target dredging area and would limit the accessibility to upland areas for staging. Because installing the hydraulic pipeline over an active railroad is not a feasible option, potential sites for a staging area within Cecil County were not considered for the Conowingo Pilot Project.

Distance from the Dredging Area

Shorter pipeline routes, both in-water and across the land, are beneficial to the efficient and cost-effective pipeline operation. In addition, having the staging area located close to the

Attachment 3: Alternative Site Analysis

dredging area will shorten the in-water pipeline distance and reduce potential use conflicts with recreational users of the reservoir during dredging. On the landside, an additional consideration was keeping the staging area located close to the shoreline to reduce the number of individually owned parcels that the dredging pipeline crossed. This was prioritized in order to reduce potential project impacts to existing resources. Based on prior experiences with hydraulic dredging projects, included in the costs associated with pipeline construction, operation, and maintenance, the project team refined the boundary for the GIS analysis to limit the analysis to areas located within approximately one mile of the shoreline.

Physical Site Characteristics

The physical site requirements for the staging area needed to support the Conowingo Pilot Project included a minimum of five acres of available land with a flat topography and minimal vegetation. These physical site characteristics were identified as priorities because they would provide adequate site access for construction equipment and sufficient space for dredged material management, while minimizing potential site impacts, including optimizing the site footprint and reducing the amount of grading and tree and/or vegetation clearing during staging area construction. Sites that had flat topography that were already cleared or mostly cleared were prioritized in the preliminary site identification.

Final Staging Area Site Selection

The GIS analysis indicated that seventeen parcels met the initial criteria for distance from the dredging area, distance from the shoreline, minimum site size, and physical site characteristics for the Conowingo Pilot Project staging area. Using this list, Maryland Environmental Service contacted property owners to obtain additional information about the potential availability of specific parcels and for site access to conduct initial field surveys, where applicable, to assess actual site conditions.

Based on the GIS analysis, coordination with property owners, and initial field evaluations, Site 01 (Figure 2) was identified as the parcel that met the criteria of available size in a relatively flat, cleared area that was located within approximately one mile of the shoreline and could be constructed with minimal impacts to existing resources. After coordination with the existing property owners, Site 01 was determined to be the most feasible staging area alternative option and was selected for the design process.

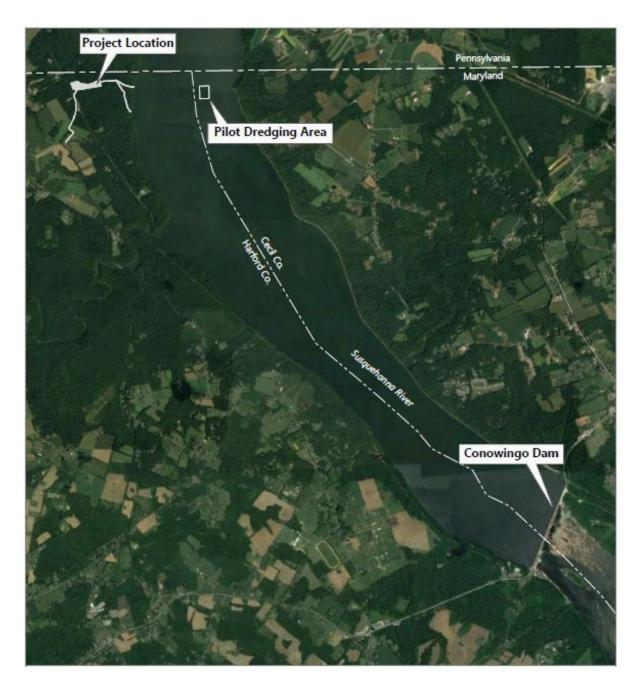


Figure 1. Location of the Area to be Dredged and Project Staging Area

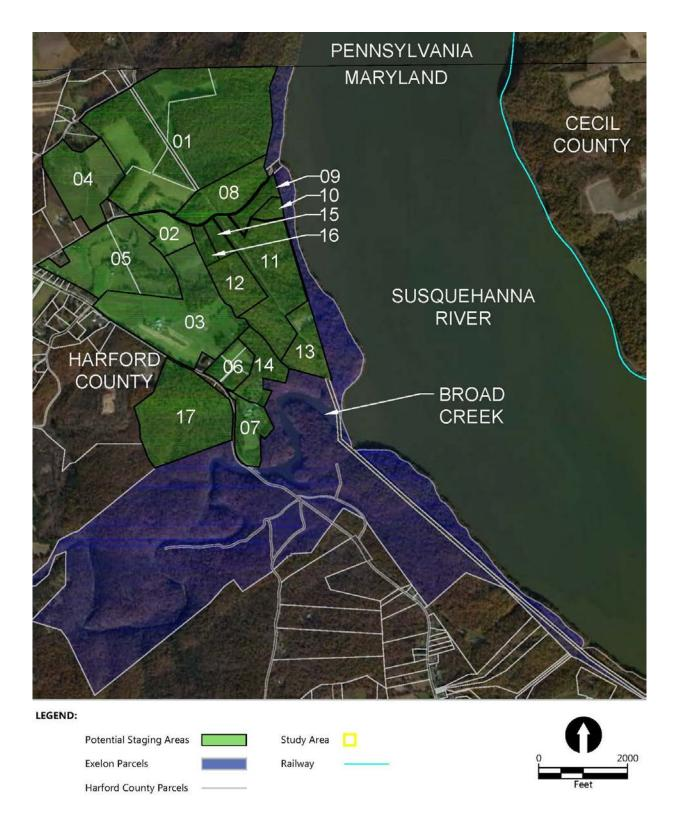


Figure 2. Results of GIS Analysis of Preliminary Staging Area Alternatives

Attachment 4:

Approvals Needed-Granted

Attachment 4: Other Approvals Needed/Granted

Federal Energy Regulatory Commission (FERC) and Exelon:

Coordination with both FERC and Exelon has been performed throughout the project. In order to perform the Conowingo Pilot Project, Exelon's FERC license must be modified to include this non-project activity. MES will seek approval for this project in coordination with Exelon.

A separate authorization that allows submittal of the Joint Application Permit was received from Exelon on April 11, 2018 and is included in Attachment 6.

State and Federal Rare, Threatened, and Endangered Species Coordination:

A formal request for consultation with Maryland Department of Natural Resources (MD DNR) and US Fish and Wildlife Service (USFWS) for potential impacts to federal and state rare, threatened, and endangered species was initiated in September 2017. It was determined that proposed project activities were not likely to adversely affect listed species.

On December 14, 2018 updated project information was provided to both MD DNR and USFWS. Again, it was determined that proposed project activities were not likely to adversely affect listed species. Responses can be found in A4-Attachments 1 and 2.

A letter was received on February 5, 2018 from the Susquehanna River Anadromous Fish Restoration Cooperative (members include representatives from USFWS, MD DNR, the Pennsylvania Fish and Boat Commission, the New York Department of Environmental Conservation, and the Susquehanna River Basin Commission) regarding project pilot activities. They voiced support to the proposed timeframe of the project, stating that the project should have minimal impacts to current fish passage studies. They did request to keep the schedule, and not begin dredging before June 4, 2018 in order to avoid impacts to Exelon's and Brookfield's FERC required fish studies. Susquehanna River Anadromous Fish Restoration Cooperative's response can be found in A4-Attachment 3.

Historical Properties Coordination:

A formal project review was requested from Maryland Historical Trust (MHT) in August 2017 to assess potential effects on historic properties in the vicinity of the Conowingo Pilot Project. MHT required updated plans once more information was known, as the potential area noted was too broad to make a determination.

On December 14, 2018 updated project information was provided to MHT. Upon review of the updated project plans, MHT determined that the Conowingo Pilot Project would have no effect on historic properties. MHT's response can be found in A4-Attachment 4.



Larry Hogan, Governor Boyd Rutherford, Lt. Governor Mark Belton, Secretary Joanne Throwe, Deputy Secretary

February 2, 2018

Ms. Maura Morris Maryland Environmental Service 259 Najoles Road Millersville, MD 21108

RE: Environmental Review for Conowingo Capacity Recovery and Innovative Reuse and Beneficial Use Pilot Project - staging and dredging areas updates, Harford and Cecil Counties, Maryland.

Dear Ms. Morris:

Thank you for providing us with the revised project details and maps. For the proposed staging areas and access routes on Tax Map 6, Parcels 26, 13, 15, and Tax Map 12, Parcel 31, the Wildlife and Heritage Service has no official records of state or federal rare, threatened or endangered plant or animal species in these areas. As a result, we have no specific concerns regarding impacts or recommendations for protection measures at this time.

However, the state-listed endangered Northern Map Turtle (*Graptemys geographica*) is known to generally occur in and near the Susquehanna River, including from Conowingo Dam northward to the Pennsylvania line. This species uses deep riverine pools and impoundments as hibernacula during the winter months, and uses soft sand/soil areas exposed to full sunlight within a few meters of the shoreline for nesting during spring and summer months. Additional research on this species is being funded by Exelon and is due to be conducted in 2018. Therefore, we may have additional comments related to the protection of this species during future planning phases of the project, based on the research results or other additional information.

It is important to note that northern Harford County is within the range of the state- and federally-listed Bog Turtle (*Glyptemys muhlenbergii*), and it could potentially occur on this part of the project site in areas of appropriate habitat. Bog turtles live in fens, bogs, wet meadow-alder complexes, and freshwater marshes, often below spring seeps or in rivulets adjacent to streams. If such wetland types occur on this property, we would recommend a Phase I Bog Turtle habitat assessment be conducted by a Qualified Bog Turtle Observer; see attachments for more information on this process.

The proposed dredge site in the Susquehanna River is within a known historic waterfowl concentration area. We would not have any concerns for this waterfowl concentration area from the work as described in this project, unless there is construction of water dependent facilities proposed. There are also records for the state-listed threatened Chesapeake Logperch (*Percina bimaculata*) in this portion of the Susquehanna, and while we do not have concerns for impacts to this species from this pilot project, future expansion of these efforts may warrant a closer evaluation of impacts to the Logperch.

Page 2

We would appreciate the opportunity to review any additional project details as they are developed, including proposed use of dredge spoils for possible turtle habitat. If you should have any further questions regarding this information, please contact me at (410) 260-8573.

Sincerely,

Rou'a. Bym

Lori A. Byrne, Environmental Review Coordinator Wildlife and Heritage Service MD Dept. of Natural Resources

ER# 2017.1919.ce/ha Cc: S. A. Smith, DNR D. Brinker, DNR R. Limpert, DNR Attachments (2)



United States Department of the Interior



FISH AND WILDLIFE SERVICE

Chesapeake Bay Field Office 177 Admiral Cochrane Drive Annapolis, Maryland 21401 http://www.fws.gov/chesapeakebay

January 10, 2018

State of Maryland 259 Najoles Road Millersville, MD 21108

RE: Conowingo Capacity Recovery and Innovative Reuse and Beneficial Use Pilot Pro

Dear Kristen Keene:

This responds to your letter, received, December 12, 2017, requesting information on the presence of species which are federally listed or proposed for listing as endangered or threatened within the vicinity of the above referenced project area. We have reviewed the information you enclosed and are providing comments in accordance with section 7 of the Endangered Species Act (87 Stat. 884, as amended; 16 U.S.C. 1531 *et seq.*).

This project as proposed is "not likely to adversely affect" the endangered, threatened, or candidate species listed on your IPaC species list because while the project is within the range of the species, it is unlikely that the species would occur within the project area that was submitted. Therefore, no Biological Assessment or further section 7 Consultation with the U.S. Fish and Wildlife Service is required. Should project plans change, or if additional information on the distribution of listed or proposed species becomes available, this determination may be reconsidered.

This response relates only to federally protected threatened or endangered species under our jurisdiction. For information on the presence of other rare species, you should contact Lori Byrne of the Maryland Wildlife and Heritage Division at (410) 260-8573.

An additional concern of the Service is wetlands protection. Federal and state partners of the Chesapeake Bay Program have adopted an interim goal of no overall net loss of the Chesapeake Bay's remaining wetlands, and the long term goal of increasing the quality and quantity of the Chesapeake Bay's wetlands resource base. Because of this policy and the functions and values wetlands perform, the Service recommends avoiding wetland impacts. All wetlands within the project area should be identified, and if construction in wetlands is proposed, the U.S. Army Corps of Engineers, Baltimore District, should be contacted for permit requirements. They can be reached at (410) 962-3670.



A4-Attachement 2 Page 1

We appreciate the opportunity to provide information relative to fish and wildlife issues, and thank you for your interests in these resources. If you have any questions or need further assistance, please contact Trevor Clark at (410) 573-4527.

Sincerely,

J. La Rouche

Genevieve LaRouche Supervisor



United States Department of the Interior

FISH AND WILDLIFE SERVICE Mid-Atlantic Fish and Wildlife Conservation Office 177 Admiral Cochrane Drive Annapolis, MD 21401



February 5, 2018

Melissa Slatnick Maryland Environmental Service mslat@menv.com

RE: Timing of 2018 Pilot Dredging Project in Conowingo Pond

Ms. Slatnick,

On behalf of the Susquehanna River Anadromous Fish Restoration Cooperative, we would like to submit a comment with respect to the upcoming pilot dredging project in Conowingo Pond. The Susquehanna River Anadromous Fish Restoration Cooperative consists of state and federal fishery management agencies working to restore migratory fish to the Susquehanna River since the 1970s. The Cooperative consists of representatives from the U.S. Fish and Wildlife Service, the Maryland Department of Natural Resources, the Pennsylvania Fish and Boat Commission, the New York Department of Environmental Conservation, and the Susquehanna River Basin Commission.

Our agencies have been working closely with the hydroelectric company owners through the Federal Energy Regulatory Commission's (FERC) relicensing process to ensure that adequate fish passage is provided at the main stem dams for both upstream and downstream migration through the lower Susquehanna River. As part of the efforts to improve fish passage, we (through our respective agency authorities) require the hydroelectric companies to conduct evaluations of their fish passage projects and these studies are also included in their FERC license conditions. Several studies evaluating upstream and downstream fish passage are scheduled to occur during 2018 at both the Holtwood Dam and Muddy Run Pumped Storage Facility.

It is our understanding that the pilot dredging work will commence in June or July of 2018 and continue for about 100 days. We support this time frame, which should have minimal impact on currently scheduled studies. However, two studies in particular could be directly impacted by dredging in Conowingo Pond if the commencement of in-water work occurs earlier in 2018. The two studies will evaluate upstream American shad passage at the Muddy Run Pumped Storage Facility and the Holtwood Dam. Fish for the studies will be released from Conowingo Dam in

April and May 2018, and they will need to swim freely past the proposed dredging area to reach the upstream projects. For the success of the upstream radio telemetry studies, it is critical that the dredging work not commence before June 4, 2018.

We request that if the timeframe for dredging should occur in April or May 2018 that you immediately notify the agencies in the Susquehanna River Anadromous Fish Restoration Cooperative as well as Exelon and Brookfield, whose FERC required studies could be impacted by dredging activities.

Thank you for your consideration,

Shih Ef

Sheila Eyler Secretary, Susquehanna River Anadromous Fish Restoration Cooperative

cc:

Joshua Tryninewski, Pennsylvania Fish and Boat Commission David Lemon, New York Department of Environmental Protection Genine McClair, Maryland Department of Natural Resources Aaron Henning, Susquehanna River Basin Commission Andrea Danucalov, Exelon Kathleen Lester, Brookfield Jeremy Miller, Pennsylvania Department of Environmental Protection Scott Williamson, Pennsylvania Department of Environmental Protection Richard McCorkle, U.S. Fish and Wildlife Service MARYLAND DEPARTMENT OF



Larry Hogan, Governor Boyd Rutherford, Lt. Governor Robert S. McCord, Acting Secretary

E and a

IAN 24 2018

January 17, 2018

Mr. Joseph P. DaVia Chief, Maryland Section Northern Regulatory Branch, Baltimore District U.S. Army Corps of Engineers 10 S. Howard Street Baltimore, MD 21201

Re: Updated MHT Review of Conowingo Capacity Recovery and Beneficial Reuse Pilot Project Harford County, Maryland

Dear Mr. DaVia:

In response to a request from the Maryland Environmental Service, the Maryland Historical Trust (MHT) is reviewing the above-referenced project to assess potential effects on historic properties in accordance with Section 106 of the National Historic Preservation Act and the Maryland Historical Trust Act, §§ 5A-325 and 5A-326 of the State Finance and Procurement Article. We understand that the proposed project will involve the hydraulic dredging of 25,000 cubic yards of material from behind the Conowingo Dam and dewatering and stockpiling the material at a temporary staging area. These activities will require a joint permit from the Corps and MDE and will therefore be subject to state and federal historic preservation law.

Following our initial pre-application review of the proposed project, MHT staff noted in a November 17, 2017 letter that the 5-acre pilot dredging study area is unlikely to contain significant submerged resources and that no underwater cultural resources investigations are recommended for this portion of the undertaking. We also noted, however, that the staging area had not yet been identified and that MHT would need to be provided with site plans illustrating the location and boundaries of all proposed impact areas associated with the staging, dewatering, and stockpiling activities. On December 14, 2017, the Maryland Environmental Service provided MHT with more detailed site plans and several figures illustrating the boundaries of the staging area (located along Line Bridge Road), pipeline routes, and access roads associated with the undertaking. We have reviewed this additional information and would like to offer the following updated comments and recommendations regarding potential effects on historic properties.

Following our review of the site plans relating to the proposed staging area, pipelines, and access roads, it is our opinion that the proposed pilot project will have NO EFFECT on historic properties. Therefore, cultural resources investigations are *not* warranted for this particular undertaking. This recommendation concludes the Section 106 review of this project.

Maryland Historical Trust • 100 Community Place • Crownsville • Maryland • 21032 Tel: 410.697.9591 • toll free 877.767.6272 • TTY users: Maryland Relay • MHT.Maryland.gov A4-Attachment 4 Page 1 Thank you for providing us with this opportunity to comment. If you have any questions or need further information, please do not hesitate to contact me at <u>dixie.henry@maryland.gov</u> or 410-697-9553.

Sincerely

if henry

Dixie L. Henry, Ph.D. V Preservation Officer Maryland Historical Trust

DLH/201706742

cc: Abbie Hopkins (COE)

Amanda Sigillito (MDE) Kristen Keene (Maryland Environmental Service) Maura Morris (Maryland Environmental Service) Attachment 5:

Adjacent Property Owners Notification

Attachment 5: Adjacent Property Owners Notification

Due to the large amount of public interest, outreach has been an important component of the Conowingo Pilot Project. To date, Maryland Environmental Service has held one meet and greet (October 23, 2017) and two community meetings (November 2, 2017 and January 25, 2018). Continued updates will be provided to adjacent property owners as well as community members and other interested parties throughout the life of the project.

The following adjacent property owners have been notified of the project.

Mary Ritchie	Alexander and Tammy Miller
	2190 Line Bridge Rd
2209 Tabernacle Rd	Whiteford, MD 21160
Whiteford, MD 21160	,
2213 Tabernacle Rd	
Whiteford, MD 21160	
Bryan Winesett	George and Jeffrey Merryman
	2135 Line Bridge Rd
2130 Line Bridge Rd	Whiteford, MD 21160
Whiteford, MD 21160	
2138 Line Bridge Rd	
Whiteford, MD 21160	
2140 Line Bridge Rd	
Whiteford, MD 21160	
Scott and Renee Cullum	Fred Schwer
Line Bridge Rd (No street address)	Exelon Corporation
Whiteford, MD 21160	3 Lincoln Center
	Oakbrook Terrace, IL 60181
Mailing address:	
17163 Fairfield Rd	
Stewartstown, PA 17363	
Eric Rumer	Kenneth Gemmill
899 Cooper Road	Harford County Department of Public Works
Delta, PA 17314	1807 N Fountain Green Road
	Bel Air, MD 21014

Attachment 6:

Additional Letters



April 11, 2018

Roy McGrath, Director/CEO Maryland Environmental Service 250 Najoles Road Millersville, MD 21108

Re: MES' Application for Permit/Pilot Dredging Project

Dear Mr. McGrath:

Exelon Generation Co. LLC is the Licensee of the Conowingo Hydroelectric Project, which includes portions of the Susquehanna River north of the Conowingo Dam and adjacent shoreline areas. Exelon Generation Co. LLC is familiar with the Maryland Environmental Service's Joint Federal/State Application for the Alteration of Any Floodplain, Waterway, Tidal or Nontidal Wetland In Maryland related to a proposed pilot dredging project which involves portions of the Susquehanna River north of the Conowingo Dam and adjacent shoreline areas for which Exelon Generation Co. LLC is the Licensee.

The Licensee does not object to the work described in the Joint Federal/State Application of Maryland Environmental Service to the Army Corps of Engineers and the Maryland Department of the Environment. If you have any questions regarding this submittal, please contact Andrea Danucalov at (267) 533-1125 or by email at <u>andrea.danucalov@exeloncorp.com</u>.

Sincerely,

colleen troks

Colleen E. Hicks Manager Regulatory and Licensing, Hydro Exelon Power 300 Exelon Way Kennett Square, PA 19348 Tel: (610)765-6791 Email: colleen.hicks@exeloncorp.com

Authorization to File Application for Permit

We, the undersigned, are record owners of properties subject to this Joint Federal/State Application for the Alteration of Any Floodplain, Waterway, Tidal or Nontidal Wetlands In Maryland. The work described in the Application will include activities on three properties owned by the undersigned.

We, Stephen T. Cooper and Lori A. Cooper, individually, are the record owners of one of the properties subject to this Application (the "Cooper Property"). We, Stephen T. Cooper and Lori A. Cooper, hereby consent to the work described in the Application, authorize Maryland Environmental Service to make application for a permit, and certify that the person signing the Application on behalf of the Maryland Environmental Service has our full authority and authorization to do so.

We, Stephen T. Cooper, and Paula Carter, are Trustees for the Stephen T. Cooper 2012 Trust. The Stephen T. Cooper 2012 Trust; Lois M. Cooper, Trustee of the Residuary Trust created under the Last Will and Testament of Levi A. Cooper dated August 10, 1999; and Lois M. Cooper, individually, are tenants in common record owners of two additional properties subject to the Application (the "Tabernacle Road Property" and the "Line Bridge Road Property"). We, Stephen T. Cooper, Trustee, Paula Carter, Trustee, Lois M. Cooper, Trustee, and Lois M. Cooper, Individually, hereby consent to the work described in the Application, authorize Maryland Environmental Service to submit the Application for the permit.

This authorization is executed this $\underline{\mathcal{I}}^{\text{th}}$ day of $\underline{\mathcal{A}}_{\mathcal{F}^{\text{th}}}(\underline{\mathcal{A}}_{\mathcal{F}})$, 2018.

WITNESS the hands and seals of the parties hereto as to the date first written above.

WITNESSS:


By: Aty T. Com [Seal]



STEPHEN

As witness my hand and Notary's Seal.





My Commission Expires <u>12-3-2-1</u>

NOTARY CERTIFICATE

State of Maryland City/County of <u>Fredverick</u> I Hereby Certify that on this <u>9th</u> day of <u>April</u>, 2018, before me in and for the state and county aforesaid personally appeared PAULA CARTER, Trustee, known to me (or satisfactorily proven) to be the person whose name is subscribed to this Lease, who did acknowledge that she, as Trustee of the Stephen T. Cooper 2012 Trust, being authorized to do so, executed the within instrument in the capacity and for the purpose therein contained.

As witness my hand and Notary's Seal.





My Commission Expires 12-18/18

NOTARY CERTIFICATE

State of Maryland

City/County of $\underline{\mathcal{H}_{0.1}}_{\underline{\mathcal{H}_{1.1}}}$ I Hereby Certify that on this $\underline{\mathcal{H}_{1.1}}_{\underline{\mathcal{H}_{1.1}}}$ day of $\underline{\mathcal{H}_{0.11}}_{\underline{\mathcal{H}_{1.1}}}$, 2018, before me in and for the state and county aforesaid personally appeared LOIS M. COOPER, Trustee, known to me (or satisfactorily proven) to be the person whose name is subscribed to this Lease, who did acknowledge that she, as Trustee of the Residuary Trust u/w/o Levi A. Cooper, being As witness my hand and Notary's Seal.

1 Mille

Notary Public

My Commission Expires /2-3-2-1

NOTARY CERTIFICATE State of Maryland City/County of <u>Harfund</u> I Hereby Certify that on this $\underline{\gamma^{H}}$ day of <u>Harfund</u>, 2018, before me in and for the state and county aforesaid personally appeared LORI A. COOPER, individually, known to me (or satisfactorily proven) to be the person whose name is subscribed to this Lease, who did acknowledge the foregoing instrument to be her act.

As witness my hand and Notary's Seal.

Notary Public

My Commission Expires <u>12.3.2.1</u>

NOTARY CERTIFICATE State of Maryland City/County of <u>Hare fund</u> I Hereby Certify that on this <u>Jacobian</u> day of <u>April</u>, 2018, before me in and for the state and county aforesaid personally appeared STEPHEN T. COOPER, Trustee, known to me (or satisfactorily proven) to be the person whose name is subscribed to this Lease, who did acknowledge that he, as Trustee of the Stephen T. Cooper 2012 Trust, being authorized to do so, executed the within instrument in the capacity and for the purpose therein contained. T. COOPER, Individual

[Seal] By

COOPER, Individual

[Seal] By:

T. COOPER, Trustee

By: Paula Carte [Seal]

CARTER, Trustee

	and the second se	
By:		[Seal]

COOPER, Individual

By: New M. Cor [Seal]

COOPER, Trustee

NOTARY CERTIFICATE State of Maryland City/County of $\underline{H_{ac} + \underline{h_{ac}} d}$ I Hereby Certify that on this $\underline{\gamma^{+}}$ day of $\underline{\beta_{pr_{1}}}$, 2018, before me in and for the state and county aforesaid personally appeared STEPHEN T. COOPER, individually, known to me (or satisfactorily proven) to be the person whose name is subscribed to this Lease, who did acknowledge the foregoing instrument to be his act.



authorized to do so, executed the within instrument in the capacity and for the purpose therein contained.

As witness my hand and Notary's Seal.

E. Mulin

Notary Public

My Commission Expires 12.3.2.1

NOTARY CERTIFICATE State of Maryland City/County of <u>#a.fpd</u> I Hereby Certify that on this <u>The</u> day of <u>Mars</u>, 2018, before me in and for the state and county aforesaid personally appeared LOIS M. COOPER, individually, known to me (or satisfactorily proven) to be the person whose name is subscribed to this Lease, who did acknowledge the foregoing instrument to be her act.

As witness my hand and Notary's Seal.

Notary Public

My Commission Expires <u>17-3-21</u>

SERVICE

 [Seal]

By:

Roy McGrath, Director/CEO

Approved for legal sufficiency this_____day of _____, 2018

Assistant Attorney General

NOTARY CERTIFICATE

State of Maryland

I Hereby Certify that on this $\frac{f_{\rm b}}{f_{\rm b}}$ day of $\frac{f_{\rm b}}{f_{\rm b}}$, 2018, before me in and for the state and county aforesaid personally appeared STEPHEN T. COOPER, individually, known to me (or satisfactorily proven) to be the person whose name is subscribed to this Lease, who did acknowledge the foregoing instrument to be his act.

As witness my hand and Notary's Seal.

Notary Public

My Commission Expires <u>72.3.2.1</u>

NOTARY CERTIFICATE

State of Maryland City/County of Hartavi

I Hereby Certify that on this $\frac{1}{2}$ day of $\frac{1}{2}$, 2018, before me in and for the state and county aforesaid personally appeared LORI A. COOPER, individually, known to me (or satisfactorily proven) to be the person whose name is subscribed to this Lease, who did acknowledge the foregoing instrument to be her act.

FRANK E. Miller

As witness my hand and Notary's Seal.

Attachment 7:

Wetland Delineation Report

Wetland Delineation Report

For:

<u>Conowingo Capacity Recovery and</u> <u>Innovative Reuse and Beneficial Use Pilot</u> <u>Project</u>

Harford County, Maryland

Tax Map: 0006, Parcel: 0013, Grid: 0004D Tax Map: 0006, Parcel: 0015, Grid: 0004D Tax Map: 0006, Parcel: 0026, Grid: 0004E Tax Map: 0012, Parcel: 0031, Grid: 0003D

Prepared By:

Maryland Environmental Service 259 Najoles Blvd. Millersville, MD 21108



April 2018

TABLE OF CONTENTS

I.	Site Location and Existing Conditions	. 3
П.	Methodology	. 3
III.	Research of Available Documents	. 4
Α	Location Maps	4
В	Soil Survey	4
С	USFWS and DNR Wetland Maps	5
D	. FEMA Panel Maps/Hydrology	5
E.		
F.	Rare, Threatened, and Endangered Species	
IV.	On-Site Assessment	. 7
V.	Conclusions	. 8

LIST OF TABLES

Table 1:	Soil characteristics associated with the LOD of the staging area property
Table 2:	Impacts to the 100-year flood plain and Susquehanna River associated with the project.

LIST OF APPENDICES

Appendix <u>Title</u>

- A. State Department of Assessments & Taxation Parcel Map and Real Property Data
- B. Maryland Environmental Service Vicinity Map
- C. Aerial Photograph
- D. Natural Resources Conservation Service Soil Map
- E. National Wetland Inventory/ Maryland's Environmental Resources and Land Information Network Maps
- F. Federal Emergency Management Agency Panel Maps
- G. United States Geological Survey Topographic Map
- H. Maryland Department of Natural Resources Wildlife and Heritage Service Letter: Rare, Threatened, and Endangered Species
- I. Wetland Delineation Plan

I. SITE LOCATION AND EXISTING CONDITIONS

Maryland Environmental Service (MES) conducted an on-site evaluation for wetlands in the areas adjacent to the Susquehanna River where the Conowingo Capacity Recovery and Innovative Reuse and Beneficial Use Pilot Project is anticipated to occur. The Conowingo Dam was constructed in 1928 and the associated reservoir serves as a source of drinking water for Baltimore City, Harford County, and the Chester Water Authority. Although the critical function is water storage, the reservoir has also served as a significant trap for sediment and consequently nutrients (nitrogen and phosphorus) which is an important aspect of the Chesapeake Bay Total Maximum Daily Load; however, the amount of sediment behind the dam may be reaching its capacity for storage.

The purpose of this pilot project is to evaluate whether large-scale dredging of the sediment and associated nutrients behind the Conowingo Dam will help improve the health of the Chesapeake Bay. The pilot project involves the following components: 1) hydraulically dredging 25,000 cubic yards of material from behind the dam; 2) pumping the sediment from the dredging location to a project staging area; 3) dewatering the material at the staging location; 4) temporarily stockpiling the material at the staging area; and 5) beneficially using or innovatively reusing the dredged material.

The potential 5-acre staging area is on private property, with a majority of the Limits of Disturbance (LOD) being open, non-forested, agricultural land. Finalization of the staging area is dependent on the procurement of a lease agreement with a private landowner.

The anticipated staging area and pipe line routes (project site) are located in the northeast portion of Harford County, Maryland and borders the Maryland/Pennsylvania state line. The project site is located on private property that is immediately bordered by the Susquehanna River to the east and private residential lots, farm land and forested areas in all other directions. The project site does not have a physical address, but is located between 2140 and 2190 Linebridge Road, Whiteford, Maryland. The project site and LOD span over four parcels; three of which have the same property owner (Tax Map: 0006, Parcel: 0013, Grid: 0004D; Tax Map: 0006, Parcel: 0015, Grid: 0004D; and Tax Map: 0006, Parcel: 0026, Grid: 0004E), the fourth parcel is owned by PECO, an Exelon Company (Tax Map: 0012, Parcel: 0031, Grid: 0003D). See Appendix A for State Department of Assessments and Taxation parcel maps and real property data information.

The LOD is 16.3 acres which contains two possible pipeline route options. As the project progresses the contractor selected to perform the work will choose one of the two pipeline route options. Currently the project site is zoned Agricultural (AG).

II. METHODOLOGY

The entire area of the four parcels was not investigated for Waters of the United States. For this study, MES evaluated the areas within and adjacent to the proposed LOD for Waters of the

United States. The site was evaluated for wetlands on December 13, 2017 and January 8, 2018 using the U.S. Army Corps of Engineers Wetland Delineation Manual (Environmental Laboratory, 1987) and the Regional Supplement to the Corps of Engineers Wetland Delineation Manual: Atlantic and Gulf Coastal Plain Region and the Eastern Mountains and Piedmont Region (Environmental Laboratory, 2010). Both regional supplements were used because the site bordered both regions. The methods described in the manual were used as a guide for the field delineation of the wetland/upland boundary. The State of Maryland requires the positive identification of three parameters to confirm or deny the presence of non-tidal wetlands; these consist of hydric soils, hydrology, and a dominance of hydrophytic vegetation. The 2010 U.S. Army Corps of Engineers regional supplement also suggests that other indicators should be taken into account in making a wetland determination. In addition to confirming or denying the presence of wetlands on the property, other regulated Waters of the United States were considered as well. These waters included aquatic sites such as ponds, lakes, streams, and rivers. Should any of these other regulated Waters of the United States be found to exist on the property, they would be incorporated into the delineation of non-tidal wetlands and labeled accordingly.

The following narrative describes the delineation of the Waters of the United States encountered during the on-site evaluation.

III. RESEARCH OF AVAILABLE DOCUMENTS

A. Location Maps

The site is located in Harford County, Maryland. Refer to Appendix B for a vicinity map. An aerial image of the staging area property, including the approximate LOD and the two pipeline routes (Option 1 and Option 2) shown in yellow, is included as Appendix C.

B. Soil Survey

Soil was investigated using the Natural Resources Conservation Service's (NRCS) soil survey online mapping tool, available at http://websoilsurvey.nrcs.usda.gov/app/WebSoilSurvey.aspx. NRCS soil characteristics for the project site are listed in Table 1 and illustrated in Appendix D. Only the soil types located in the anticipated LOD are listed. The most predominant soil type located within the LOD is McD2 - Manor channery loam, 15 to 25 percent slopes, moderately eroded.

Hydrologic groups describe the runoff potential and infiltration rates of the soil. Group A soils have low runoff potential and high infiltration rates. As the letter increases, the runoff potential increases and the infiltration rate decreases. All hydrologic groups are classified as B, which indicates there is a low to moderate runoff potential at the project site. There are no hydric soils at the project site.

Values of K range from 0.02 to 0.69. The higher the value, the more susceptible the soil is to sheet and rill erosion by water. K factor values within the LOD of the on-site soils range from 0.15 to 0.32; therefore, the erosion potential is low to moderate.

Soil Symbol	Soil Description	Hydrologic Group	Hydric	K Factor
CgB2	Chester gravelly silt loam, 3–8 percent slopes, moderately eroded	В	No	0.28
CgC2	Chester gravelly silt loam, 8–15 percent slopes, moderately eroded	В	No	0.28
GgC2	Glenelg gravelly loam, 8–15 percent slopes, moderately eroded.	В	No	0.17
McB2	Manor channery loam, 3–8 percent slopes, moderately eroded	В	No	0.15
McD2	Manor channery loam, 15–25 percent slopes, moderately eroded	В	No	0.17
MdE	Manor very stony loam, 25–45 percent slopes	В	No	0.20
MfE	Manor soils, 25–45 percent slopes	В	No	0.17
St	Stony land, steep	В	No	0.32

Table 1: Soil characteristics associated with the LOD of the staging area property.

C. USFWS and DNR Wetland Maps

The National Wetland Inventory (NWI) is a United States Fish and Wildlife Service (USFWS) database that has attempted to map wetland locations and types through the use of aerial photographs in conjunction with limited field analysis. Each wetland is given a wetland classification. The maps indicate wetland classifications according to a methodology described in the USFWS Classification of Wetlands and Deepwater Habitats of the United States. The classifications given are not valid until they are verified via field analysis. The NWI mapping tool is available at: https://www.fws.gov/wetlands/data/mapper.html. The Maryland's Environmental Resources and Land Information Network (MERLIN) is a Maryland Department of Natural Resources (DNR) web-based program that serves a similar function as the NWI. The MERLIN mapping tool is available at: https://www.fws.gov/wetlands/data/mapper.html. The Maryland's Environmental Resources and Land Information Network (MERLIN) is a Maryland Department of Natural Resources (DNR) web-based program that serves a similar function as the NWI. The MERLIN mapping tool is available at: https://gisapps.dnr.state.md.us/MERLIN/index.html. The NWI and DNR MERLIN maps show the only wetland present near the project site is the Susquehanna River, and it is classified as a lacustrine wetland discussed below. Refer to Appendix E for the maps generated by NWI and MERLIN.

D. FEMA Panel Maps/Hydrology

The entire project site drains into the Susquehanna River and is located in the Chesapeake Bay Watershed (HUC 02050306220). The Lower Susquehanna River Area is given a Maryland stream use designation of Use I-P (water contact recreation and protection of aquatic life). There are two Federal Emergency Management Agency (FEMA) Panel Maps associated with the project site. The majority of the site falls within an area of minimal flood hazard as indicated on

the FEMA Panel Map 24025C0060E. A small portion of the project site adjacent to the Susquehanna River is located within the 100-year flood plain and is shown on FEMA Panel Map 24025C0080E. Refer to Appendix F for both FEMA Panel Maps.

E. <u>United States Geological Survey Topographic Maps</u>

The topography of the site was investigated using the United States Geological Survey (USGS) US Topo mapping tool, which is available at <u>http://nationalmap.gov/ustopo/index.html</u>. Site topography is depicted in Appendix G. The areas within the LOD exhibit a wide range of slopes. The majority of the project site has a slight grade ranging from 3% to 15%. The slopes in the pipeline route options become very steep as they approach the river.

F. <u>Rare, Threatened, and Endangered Species</u>

Per a letter dated February 2, 2018, sent by Lori A. Byrne, Maryland Department of Natural Resources (DNR), Wildlife and Heritage Service, there are no official records of state or federal rare, threatened or endangered plant or animal species in these areas. As a result, we have no specific concerns regarding impacts or recommendations for protection measures at this time. This letter is Appendix H.

However, the DNR Wildlife and Heritage Service noted that the state-listed endangered Northern Map Turtle (*Graptemys geographica*) is known to generally occur in and near the Susquehanna River, including from Conowingo Dam northward to the Pennsylvania line. This species uses deep riverine pools and impoundments as hibernacula during the winter months, and uses soft sand/soil areas exposed to full sunlight within a few meters of the shoreline for nesting during spring and summer months. Additional research on this species is being funded by Exelon and is due to be conducted in 2018. Therefore, DNR Wildlife and Heritage Service may have additional comments related to the protection of this species during future planning phases of the project, based on the research results or other additional information.

The DNR Wildlife and Heritage Service also noted that northern Harford County is within the range of the state- and federally-listed Bog Turtle (*Glyptemys muhlenbergii*), and it could potentially occur on this part of the project site in areas of appropriate habitat. Bog turtles live in fens, bogs, wet meadow-alder complexes, and freshwater marshes, often below spring seeps or in rivulets adjacent to streams. If such wetland types occur on this property, DNR Wildlife and Heritage Service recommends a Phase I Bog Turtle habitat assessment be conducted by a Qualified Bog Turtle Observer.

The proposed dredge site in the Susquehanna River is within a known historic waterfowl concentration area. DNR Wildlife and Heritage Service would not have any concerns for this waterfowl concentration area from the work as described in this project, unless there is construction of water dependent facilities proposed which are not proposed. There are also records for the state-listed threatened Chesapeake Logperch (*Percina bimaculata*) in this portion of the Susquehanna River, and while we do not have concerns for impacts to this species from this pilot project, future expansion of these efforts may warrant a closer evaluation of impacts to the Logperch.

IV. ON-SITE ASSESSMENT

MES evaluated the areas within the proposed LOD for Waters of the United States on December 13, 2017 and January 8, 2018. Based on field observations there were no wetlands observed; therefore, no wetland determination data forms were completed. During both field days the ground was frozen. There were no areas of standing water/ice present or areas where it appeared the soil maybe be waterlogged in warmer months. There were no areas with water marks or stained leaves. Since the site evaluation occurred in the winter, there were very little herbaceous plants observed with the exception of some ferns. The tree, sapling/shrub and woody vine stratums mainly comprised of species that were classified as facultative upland (FACU, usually occur in non-wetlands, 67%–99% probability in non-wetlands) and obligate upland (UPL, occur in uplands almost always, >99% probability in non-wetlands). The Wetland Delineation Plan and Impact Plates are provided in Appendix I.

The Susquehanna River directly borders the project site to the east. The Conowingo Dam is approximately five miles south of this portion of the Susquehanna River. The Dam alters the river's ecology by impounding the water, replacing the free-flowing section with a reservoir/lake. This portion of the Susquehanna River is classified by both NWI and DNR as a lacustrine wetland with the classification code of L1UB1Hx: Lacustrine, limnetic, unconsolidated bottom, permanently flooded, diked/impounded. As a result of a meeting on March 6, 2018 with Maryland Department of the Environment (MDE) wetland buffer impacts are not included. The dredging impacts to the Susquehanna River associated with the pilot project will be 25,000 cubic yards (CY) or 600 feet x 450 feet x 2.5 feet.

There are two streams with associated stream banks located adjacent to the LOD. There is a perennial stream (625.42 LF / 14,565.75 SF / 0.3344 AC) located just south of Pipeline Route Option 2. There was a spring head observed where the perennial stream begins. Below the spring head water was constantly flowing to the Susquehanna River. The intermittent stream (1064.55 LF / 17,176.05 SF / 0.3943 AC) is located to the west of the staging area. There would be no impacts to the streams located onsite. Table 2 shows the impacts to the 100-year floodplain and Susquehanna River associated with the project.

	Susquehanna River Dredging Impact	100-Year Floodplain Impact Area
Pipeline Option 1	NA	259.01 SF 0.0059 AC
Pipeline Option 2	NA	167.38 SF 0.0038 AC
Dredging area	(600' x 450' x 2.5')	NA
TOTAL CY	25,000	NA
TOTAL SF	NA	426.39
TOTAL AC	NA	0.0097

Table 2: Impacts to the 100-year flood plain and Susquehanna River associated with the project.

CY – Cubic Yards

 $SF-Square \ Feet$

AC – Acres

NA – Not applicable

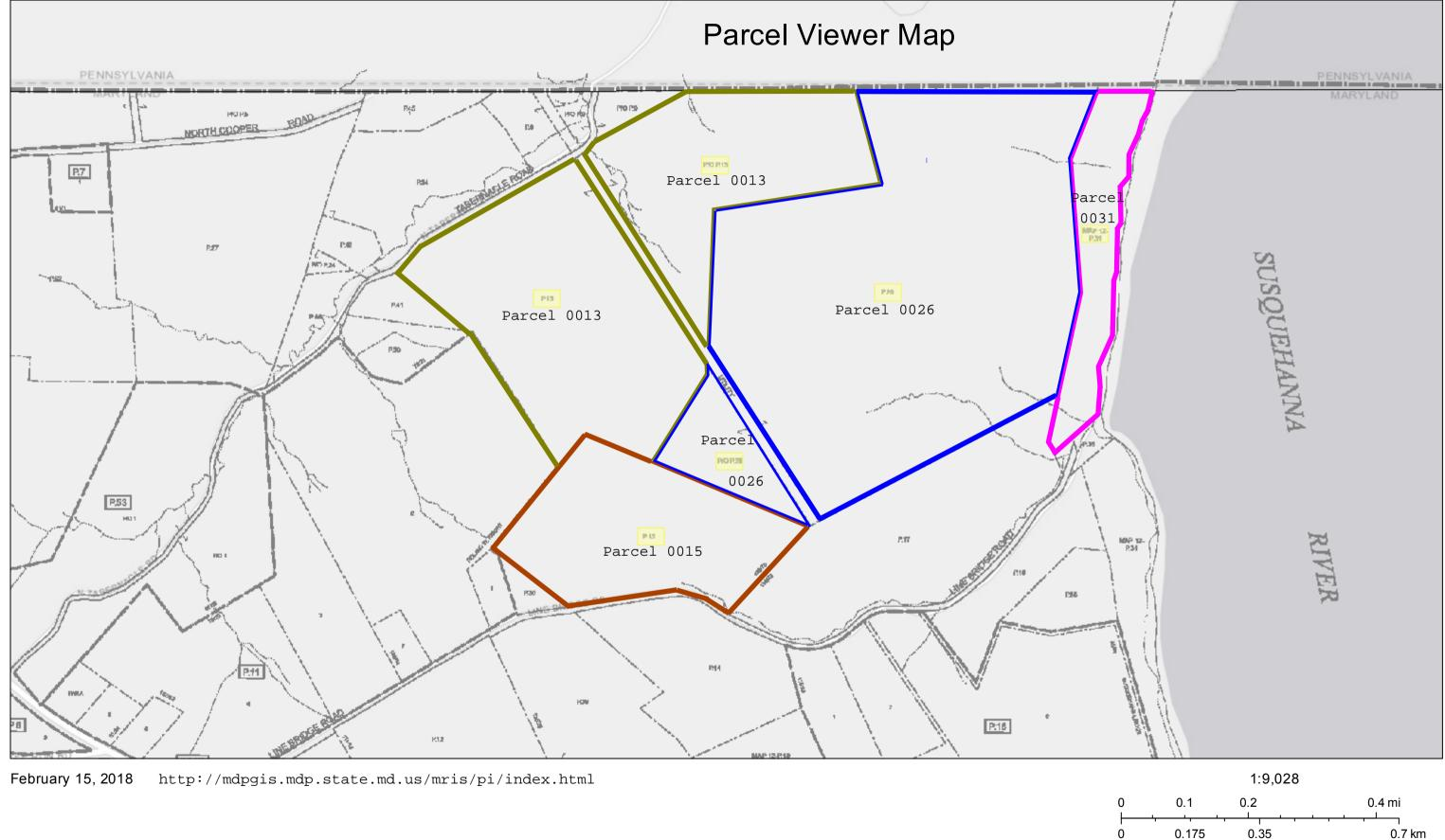
V. CONCLUSIONS

It is MES' professional opinion that there are Waters of the United States within the boundary of the proposed site; however, there are no impacts associated to these waters. Nevertheless, this determination should be confirmed by the appropriate agencies, and cannot be considered complete until written confirmation is obtained.

APPENDIX A

State Department of Assessments & Taxation Parcel Maps and Real Property Data

Maryland Department of Planning



Sources: Esri, HERE, DeLorme, Intermap, increment P Corp., GEBCO, USGS, FAO, NPS, NRCAN, GeoBase, IGN, Kadaster NL, Ordnance Survey, Esri Japan, METI, Esri China (Hong Kong), swisstopo, MapmyIndia, © OpenStreetMap contributors, and the GIS User Community

Account	Identifier:		Distri	ct - 05 Account I	Number - 018 ner Informatio							
Owner N	ame:		COOF	PER STEPHEN T		Use:			AGRICUL	TURAL		
			COOPER LORI A			Principal Residence:			NO			
Mailing A	ddress:		-	FLINTVILLE RD EFORD MD 2116	0-1614	Deed Re	ference:		/09038/ 00	/09038/ 00269 30.33 ACRES N S LINE BRIDGE RI LD HENRY PT 136/7 ment Plat NONE And Area County Major Renovation ments As of 07/01/2018 119,700 4,700 e: \$400,000 d2: e: \$0 d2: e:		
			VIIII		Structure Info	rmation						
Premises	Address:			BRIDGE RD EFORD 21160-00	000	Legal De	scription:		N S LINE	BRIDGE		
Мар:	Grid:	Parcel:	Sub District:	Subdivision:	Section:	Block:	Lot:	Assess Year:	sment			
0006	0004D	0015		0000				2016			136/ 73	
Specia	I Tax Area	s:			Town:				NONE			
					Ad Valorer	n:						
					Tax Class:							
Primar	y Structure	e Built	Above Grade	e Living Area	Finished Ba	sement A		operty 0.3300 A	L and Area C	Cou	nty Use	
Stories	s Ba	sement	Туре	Exterior	Full/Half Bat	:h	Garage	Las	st Major Re	novatio	า	
				Val	ue Informatior	1						
			Base	Value	Value		Phase-i	n Asses	sments			
					As of		As of	17				
Land:			119,70	0	01/01/2016 119,700		07/01/20)17	07/	01/2018		
Improv	ements		0		0							
Total:			119,70	00	119,700		119,700		119	,700		
Prefere	ntial Land	:	4,700									
				Tran	sfer Informatio	on						
Seller:	HENRY EF	RNEST D .	JR	Date:	01/31/2011			Pri	i ce: \$400,00	00		
Type: A	ARMS LEN	GTH MUL	TIPLE	Deed1	: /09038/ 002	69		De	ed2:			
Seller:	HENRY N	ELLIE M		Date:	10/19/1982			Pri	i ce: \$0			
Type: N	NON-ARMS	S LENGTH	OTHER	Deed1	: /00024/ 001	20		De	ed2:			
Seller:				Date:				Pri	ice:			
Туре:				Deed1	:			De	ed2:			
D					ption Informat				07/01/07			
	kempt Ass	essments				07/01/20	17		07/01/201	8		
County: State:			000 000			0.00 0.00						
Municipa	d:		000			0.00 0.00)		0.00 0.00			
Tax Ex	empt:			Special Tax Re	ecapture:	-			-			
	t Class:			AGRICULTUR	-	R TAX						
Homosta	ad Applied	tion State	IE: No Applicat		Application In	formation						
nomeste	au Applica	nion Statt	us: No Applicat ⊢	ion Iomeowners' Tax	Credit Applica	tion Inform	ation					
				ionieuwneis idx	Sieur Applica		allon					

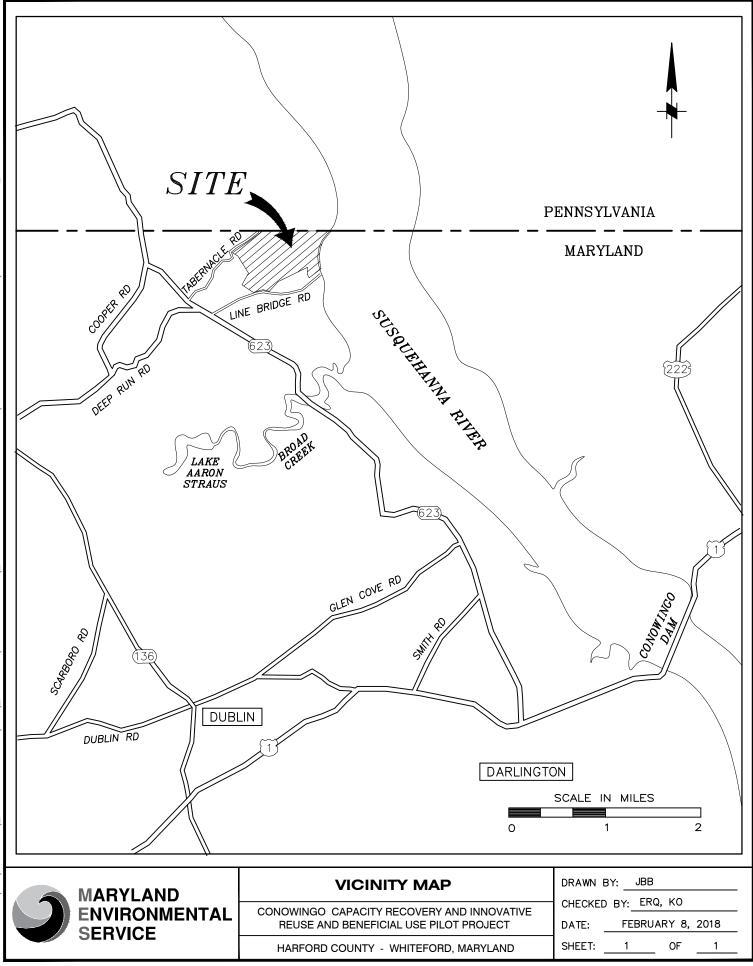
View N	lap	Vie	ew GroundR	ent Redempt	tion		View Gro	undRent Regi	stration
Account	Identifier:		District	- 05 Accoun	t Number - 00803	34			
				0	wner Information				
Owner Name:					Use: Principa	al Residence	AGRICU NO	AGRICULTURAL NO	
Mailing A	Address:		-	INTVILLE RE ORD MD 21		Deed Ro	eference:	/10064/ (00195
				Location	& Structure Inform	mation			
Premise	s Address:		TABERNACLE RD WHITEFORD 2116		0000	Legal Description:		90 ACRES S S TABERNACLE ROA CARDIFF	
Мар:	Grid:	Parcel:	Sub District:	Subdivis	ion: Section:	Block	: Lot:	Assessment Year:	Plat No:
0006	0004D	0013		0000				2016	Plat Ref:
Specia	I Tax Areas	s:			Town:			NONE	Ξ
					Ad Valorem Tax Class:	:			
Primar	y Structure	e A	bove Grade	Livina	Finished Bas	ement	Prop	erty Land	County
Built			Area		Area	Area 90.000		-	Use
Stories	s Bas	ement	Туре	Exterior	Full/Half Bath	n (Garage	Last Major R	enovation
				N	/alue Information		•	•	
			Base V		Value		Phase-in A	ssessments	
			Duoo	uluo	As of 01/01/2016		As of 07/01/2017	As	of /01/2018
Land:			24,700		24,700				
Improv	rements		1,100		1,100				
Total:		25,800		25,800	25,800 25				
Prefere	ential Land		24,700					24	,700
				Tra	ansfer Information	١			
		LOIS M TRU			te: 01/11/2013			Price	
Type: I	NON-ARMS	S LENGTH (DTHER	Dee	ed1: /10064/ 0019	95		Deed	2:
Seller:	COOPER I	LOIS M TRU	JSTEE	Dat	t e: 06/19/2009			Price	: \$0
Type: NON-ARMS LENGTH OTHER			Dee	Deed1: /08215/ 00085			Deed2:		
Seller:	COOPER I	LEVI A		Dat	te: 06/24/2004			Price	: \$0
Type:	NON-ARMS	LENGTH	OTHER	Dee	ed1: /05455/ 0069	98		Deed	2:
_				Exe	emption Information				
	xempt Ass	essments:	Class			07/01/20)17	07/01/20)18
County: State:			000			0.00			
State: Municipa	al:		000 000			0.00 0.00 0.0	0	0.00 0.00	0
Tax Ex				Special Tax	Recapture:				
	ot Class:			-	JRAL TRANSFER	R TAX			
					ad Application Info	ormation			
Homeste	ad Applica	tion Status	: No Applicat						
			Ho	meowners' Ta	ax Credit Applicati	on Inform	ation		

View N	lap	V	iew GroundR	ent Redempt	ion		View Gro	undRent Regi	stration	
Account	Identifier:		District	- 05 Account	t Number - 00804	42				
				0	wner Information					
Owner Name:		COOPER LOIS M TRUSTEE U COOPER STEPHEN T TRUSTEE F				l Residence		AGRICULTURAL NO		
Mailing A	Address:		-	INTVILLE RD FORD MD 211		Deed Re	ference:	/10064/	00195	
				Location	& Structure Inform	mation				
Premises	s Address:		LINE BRIDGE RD WHITEFORD 21160		0000	Legal Description:		109 ACRES N S LINE BRIDGE RO CARDIFF		
Мар:	Grid:	Parcel:	Sub District:	Subdivisi	ion: Section:	Block:	Lot:	Assessment Year:	Plat No:	
0006	0004E	0026		0000				2016	Plat Ref:	
Specia	I Tax Area	s:			Town:			NONE	Ξ	
					Ad Valorem	:				
					Tax Class:					
Primary Structure Built			Above Grade Area	Living	Finished Bas Area	ement	Prope Area	Property Land County Area Use		
							109.0	000 AC		
Stories	s Bas	sement	Туре	Exterior	Full/Half Bath	n G	arage	Last Major R	enovation	
				V	alue Information					
			Base V	alue	Value		Phase-in A	ssessments		
					As of 01/01/2016		As of 07/01/2017		of /01/2018	
Land:			32,000		32,000					
-	ements		0		0		32,000			
Total: Preferential Land:		32,000		32,000	32,000			32,000 32,000		
Fielele		•	32,000	Tr	ansfer Information			32	,000	
Sollor						1		Price	۰ ۴ ۰	
	COOPER I NON-ARMS				e: 01/11/2013 e d1: /10064/ 0019	15		Deed		
	COOPER I				e: 06/19/2009	-		Price		
Type: 1	NON-ARMS	LENGTH	UTHER	Dee	ed1: /08215/ 0008	55		Deed	2:	
	COOPER				e: 06/24/2004			Price		
Type: N	NON-ARMS	6 LENGTH	OTHER		ed1: /05455/ 0069			Deed	2:	
Dential E	vomet Ar-		01	Exe	mption Informatio		47	07/04/07	24.0	
County:	xempt Ass	essments	: Class 000			07/01/20 0.00	17	07/01/20	אוע	
State:			000			0.00				
Municipa	al:		000			0.00 0.00)	0.00 0.0	0	
Tax Ex	empt:			Special Tax	Recapture:					
	t Class:			-	JRAL TRANSFER	R TAX				
				Homestea	d Application Info	rmation				
Homeste	ad Applica	ation Statu	s: No Applicat	ion						
			Ho	meowners' Ta	x Credit Application	on Informa	tion			

	View Gro	oundRent R	edemption			View Gro	undRent Regis	stration	
ier:	Dis	trict - 05 Ac	count Num	ber - 037948					
			Owne	r Information					
Owner Name: PE							INDUSTF e: NO	INDUSTRIAL NO	
5:	3 LI OAI	NCOLN CTI KBROOK TE	R		Deed R	eference:	/00171/ 0	0405	
		L	ocation & S	tructure Inform	ation				
ess:					Legal D	escription:		ACRES JRESVILLE ROAI NGO DAM	
Pa			ubdivision:	Section:	Block	: Lot:	Assessment Year:	Plat No:	
D 00	31	00	000				2016	Plat Ref:	
reas:				Town:			NONE	E	
				Ad Valorem: Tax Class:					
ture	Above Area	Grade Livin	3		ement	Prope Area	erty Land	County Use	
	138351					4222.	4300 AC		
Baseme	nt Typ	e Exte	erior F	ull/Half Bath	G	arage	Last Major Ro	enovation	
			Value	Information					
Base Value				Value As of				s As of	
								01/2018	
	5,6	634,500	5,	634,500					
6									
Total:				3,409,700)0 123,				
and:	0						0		
			Transfe	er Information					
JEHANN	IA POWER C	OMPANY	Date: 03	3/27/2009			Price	: \$0	
RMS LEN	IGTH OTHER	ł	Deed1:	/00171/ 00405	5		Deed	2:	
			Date:				Price		
			Deed1:				Deed	2:	
			Date:				Price		
			Deed1:				Deed	2:	
			⊨xempti	on Information	07/01/20	017	07/01/201	18	
	Cla	55							
					0.00				
	Cla 000 000				0.00 0.00				
	000					0	0.00 0.00		
	000 000		Specia	I Tax Recaptu	0.00 0.00 0.0	0	0.00 0.00		
	D 003 reas: cture Baseme s and: UEHANN	ier: Dis PEC S: C/C 3 LI OAI 601 Pess: 259 DAF : Parcel: Sub Distr D 0031 reas: Cture Above of Area 138351 Basement Typ Ba Basement Typ Ba Basement C	ier: District - 05 Ac PECO ENERGY S: C/O FRED SCH 3 LINCOLN CT OAKBROOK TE 60181-4204 Less: 2592 SHURESY DARLINGTON : Parcel: Sub District: 00 C D 0031 00 reas: : Above Grade Livin Area 138351 Basement Type Exter Base Value 5,634,500 117,807,700 123,442,200	Owner PECO ENERGY POWER C S: C/O FRED SCHWER 3 LINCOLN CTR OAKBROOK TERRACE IL 60181-4204 Location & Si Dass: 2592 SHURESVILLE RD DARLINGTON 21034-0000 : Parcel: Sub District: D 0031 0000 : Parcel: Sub District: D 0031 0000 reas: I38351 Basement Type Exterior Value Value Value Value Intrastructure Setterior 5,634,500 5,6 s 117,807,700 11 123,442,200 12 and: 0 Transfe JEHANNA POWER COMPANY Date: 03 RMS LENGTH OTHER Deed1: Date: Date: Date: Date:	ier: District - 05 Account Number - 037948 Owner Information PECO ENERGY POWER COMPANY s: C/O FRED SCHWER 3 LINCOLN CTR OAKBROOK TERRACE IL 60181-4204 Location & Structure Inform 2592 SHURESVILLE RD DARLINGTON 21034-0000 : Parcel: Sub District: D 0031 0000 reas: Town: Ad Valorem: Tax Class: : ture Above Grade Living Area 138351 Basement Type Exterior Full/Half Bath Value Information Base Value Value As of 01/01/2016 5,634,500 5,634,500 s 117,807,700 117,775,200 123,442,200 123,409,700 and: 0 Transfer Information JEHANNA POWER COMPANY Date: 03/27/2009 RMS LENGTH OTHER Deed1: /00171/ 00405 Date: Date:	ier: District - 05 Account Number - 037948 Owner Information PECO ENERGY POWER COMPANY Use: Princip S: C/O FRED SCHWER 3 LINCOLN CTR OAKBROOK TERRACE IL 60181-4204 Location & Structure Information 2592 SHURESVILLE RD DARLINGTON 21034-0000 E Parcel: Sub District: D 0031 0000 E Parcel: Sub District: D 0031 0000 E Parcel: Sub District: C Town: Ad Valorem: Tax Class: Eture Above Grade Living Area 138351 Basement Type Exterior Full/Half Bath C Value Information Area 138351 Base Value Value As of O1/01/2016 S S117,807,700 S S S117,807,700 S S123,402,200 S S S S S S S S S S S S S S S S S S	ier: District - 05 Account Number - 037948 Owner Information PECO ENERGY POWER COMPANY Use: Principal Residence SILINCOLN CTR OAKBROOK TERRACE IL 60181-4204 Location & Structure Information DARLINGTON 21034-0000 Legal Description: DARLINGTON 210171/00405 Legal Description: Date: DARLINGTON 2101 DATE:	ier: District - 05 Account Number - 037948 Owner Information PECO ENERGY POWER COMPANY S: C/O FRED SCHWER 3 LINCOLN CTR OAKBROOK TERRACE IL 60181-4204 DARLINGTON 21034-0000 COXOW CONOW CONOW CONOW CONOW CONOW CONOW CONOW CONOW CONOW CONOW CONOW CONOW CONOW CONOW CONOW CONOW CONOW CONOW CONOW CONOW CONOW CONOW CONOW CONOW CONOW CONOW CONOW CONOW CONOW CONOW CONOW CONOW CONOW CONOW CONOW CONOW CONOW CONOW CONOW CONOW CONOW CONOW CONOW CONOW CONOW CONOW CONOW CONOW CONOW CONOW CONOW CONOW CONOW CONOW CONOW CONOW CONOW CONOW CONOW CONOW CONOW CONOW CONOW CONOW CONOW CONOW CONOW CONOW CONOW CONOW CONOW CONOW CONOW CONOW CONOW CONOW CONOW CONOW CONOW CONOW CONOW CONOW CONOW CONOW CONOW CONOW CONOW CONOW CONOW CONOW CONOW CONOW CONOW CONOW CONOW CONOW CONOW CONOW CONOW CONOW CONOW CONOW CONOW CONOW CONOW CONOW CONOW CONOW CONOW CONOW CONOW CONOW CONOW CONOW CONOW CONOW CONOW CONOW CONOW CONOW CONOW CONOW CONOW CONOW CONOW CONOW CONOW CONOW CONOW CONOW CONOW CONOW CONOW CONOW CONOW CONOW CONOW CONOW CONOW CONOW CONOW CONOW CONOW CONOW CONOW CONOW CONOW CONOW CONOW CONOW CONOW CONOW CONOW CONOW CONOW CONOW CONOW CONOW CONOW CONOW CONOW CONOW CONOW CONOW CONOW CONOW CONOW CONOW CONOW CONOW CONOW CONOW CONOW CONOW CONOW CONOW CONOW CONOW CONOW CONOW CONOW CONOW CONOW CONOW CONOW CONOW CONOW CONOW CONOW CONOW CONOW CONOW CONOW CONOW CONOW CONOW CONOW CONOW CONOW CONOW CONOW CONOW CONOW CONOW CONOW CONOW CONOW CONOW CONOW CONOW CONOW CONOW CONOW CONOW CONOW CONOW CONOW CONOW CONOW CONOW CONOW CONOW CONOW CONOW CONOW CONOW CONOW CONOW CONOW CONOW CONOW CONOW CONOW CONOW CONOW CONOW CONOW CONOW CONOW CONOW CONOW CONOW CONOW CONOW CONOW CONOW CONOW CONOW CONOW CONOW CONOW CONOW CONOW CONOW CONOW CONOW CONOW CONOW CONOW CONOW CONOW CONOW CONOW CONOW CONOW CON	

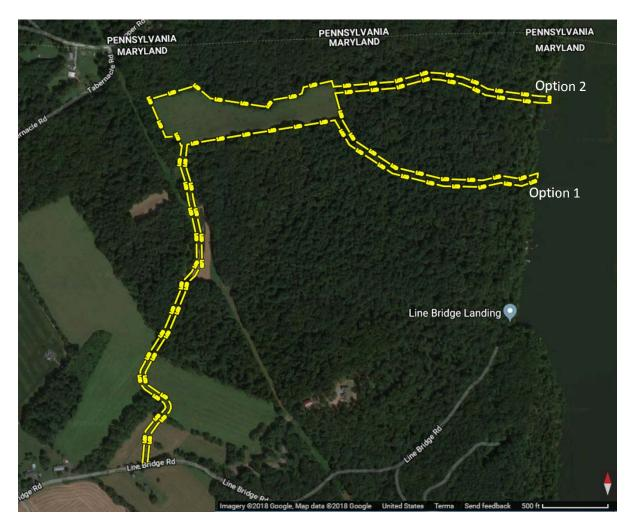
APPENDIX B

Maryland Environmental Service Vicinity Map



APPENDIX C

Aerial Photograph



Aerial Photograph and LOD

Aerial image of the staging area property. The proposed approximate LOD, including pipeline routes Option 1 and Option 2, are shown in yellow.

Appendix C

APPENDIX D

Natural Resources Conservation Service Soil Map

Appendix D



NRCS Soil Map and LOD

NRCS soil characteristics map of the staging area property. The proposed approximate LOD, including pipeline routes Option 1 and Option 2, are shown in yellow.

APPENDIX E

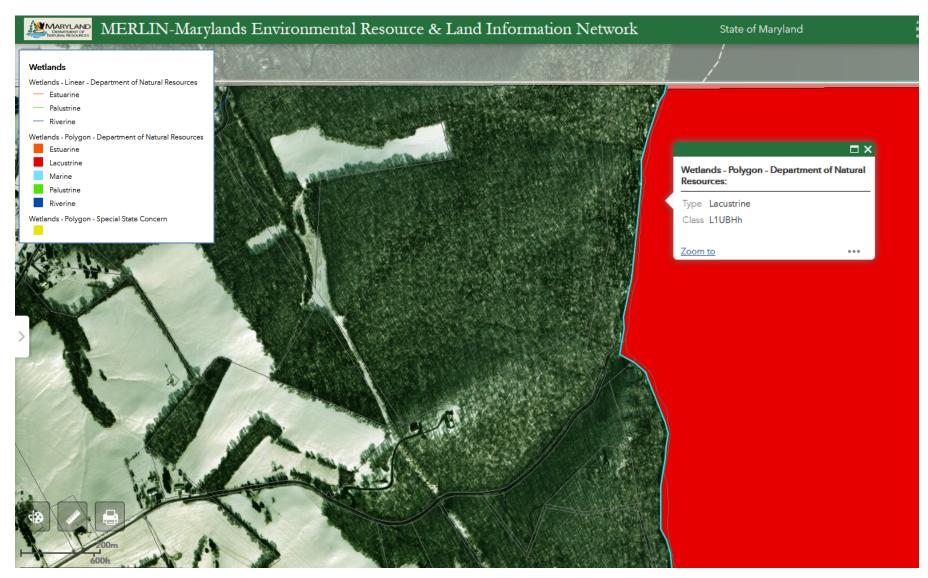
National Wetland Inventory and Maryland's Environmental Resources and Land Information Network Maps



Figure 1. U. S. Fish and Wildlife Service National Wetlands Inventory

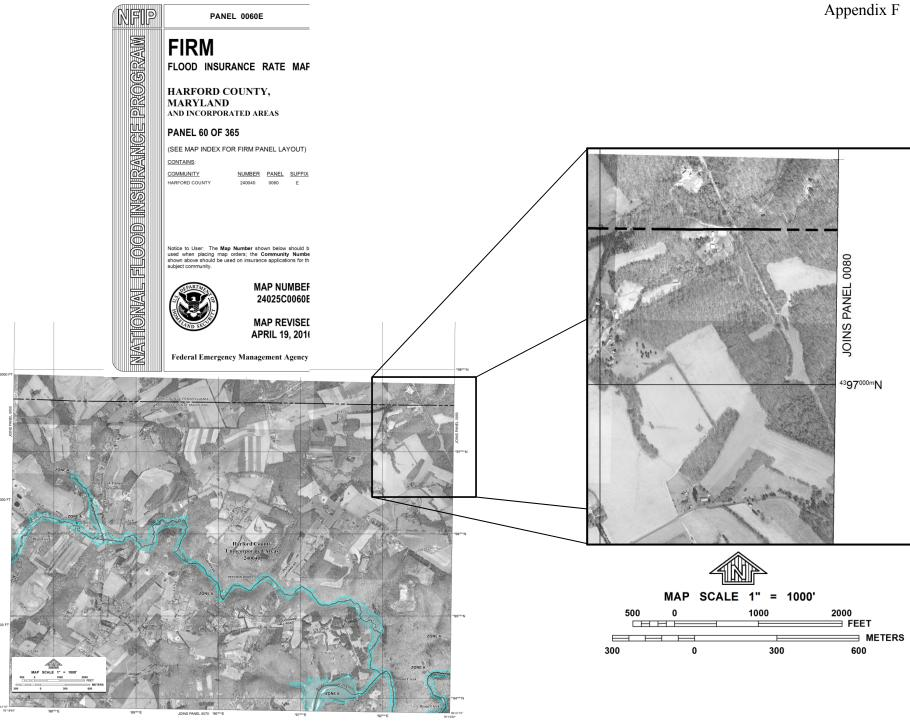
Appendix E

Figure 2. Maryland DNR Wetlands, from MERLIN

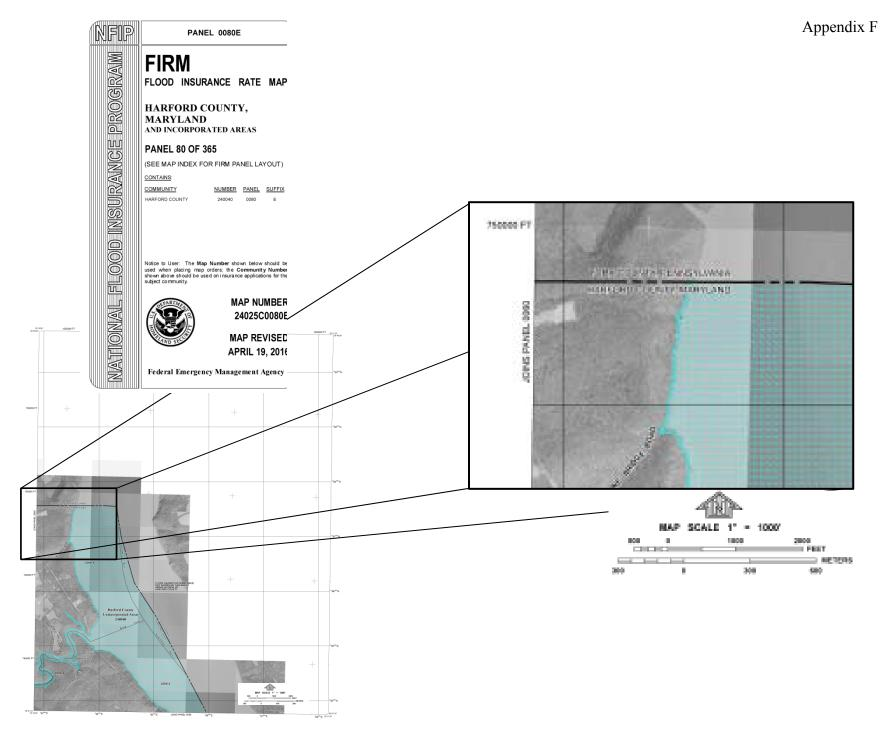


APPENDIX F

Federal Emergency Management Agency Panel Maps



Page 1 of 2



APPENDIX G

United States Geological Survey Topographic Map

Appendix G



USGS Topographic Map and LOD

US Topo map showing staging area property topography. The proposed approximate LOD, including pipeline routes Option 1 and Option 2, are shown in red.

APPENDIX H

Maryland Department of Natural Resources Wildlife and Heritage Service Letter: Rare, Threatened, and Endangered Species



Larry Hogan, Governor Boyd Rutherford, Lt. Governor Mark Belton, Secretary Joanne Throwe, Deputy Secretary

February 2, 2018

Ms. Maura Morris Maryland Environmental Service 259 Najoles Road Millersville, MD 21108

RE: Environmental Review for Conowingo Capacity Recovery and Innovative Reuse and Beneficial Use Pilot Project - staging and dredging areas updates, Harford and Cecil Counties, Maryland.

Dear Ms. Morris:

Thank you for providing us with the revised project details and maps. For the proposed staging areas and access routes on Tax Map 6, Parcels 26, 13, 15, and Tax Map 12, Parcel 31, the Wildlife and Heritage Service has no official records of state or federal rare, threatened or endangered plant or animal species in these areas. As a result, we have no specific concerns regarding impacts or recommendations for protection measures at this time.

However, the state-listed endangered Northern Map Turtle (*Graptemys geographica*) is known to generally occur in and near the Susquehanna River, including from Conowingo Dam northward to the Pennsylvania line. This species uses deep riverine pools and impoundments as hibernacula during the winter months, and uses soft sand/soil areas exposed to full sunlight within a few meters of the shoreline for nesting during spring and summer months. Additional research on this species is being funded by Exelon and is due to be conducted in 2018. Therefore, we may have additional comments related to the protection of this species during future planning phases of the project, based on the research results or other additional information.

It is important to note that northern Harford County is within the range of the state- and federally-listed Bog Turtle (*Glyptemys muhlenbergii*), and it could potentially occur on this part of the project site in areas of appropriate habitat. Bog turtles live in fens, bogs, wet meadow-alder complexes, and freshwater marshes, often below spring seeps or in rivulets adjacent to streams. If such wetland types occur on this property, we would recommend a Phase I Bog Turtle habitat assessment be conducted by a Qualified Bog Turtle Observer; see attachments for more information on this process.

The proposed dredge site in the Susquehanna River is within a known historic waterfowl concentration area. We would not have any concerns for this waterfowl concentration area from the work as described in this project, unless there is construction of water dependent facilities proposed. There are also records for the state-listed threatened Chesapeake Logperch (*Percina bimaculata*) in this portion of the Susquehanna, and while we do not have concerns for impacts to this species from this pilot project, future expansion of these efforts may warrant a closer evaluation of impacts to the Logperch.

Page 2

We would appreciate the opportunity to review any additional project details as they are developed, including proposed use of dredge spoils for possible turtle habitat. If you should have any further questions regarding this information, please contact me at (410) 260-8573.

Sincerely,

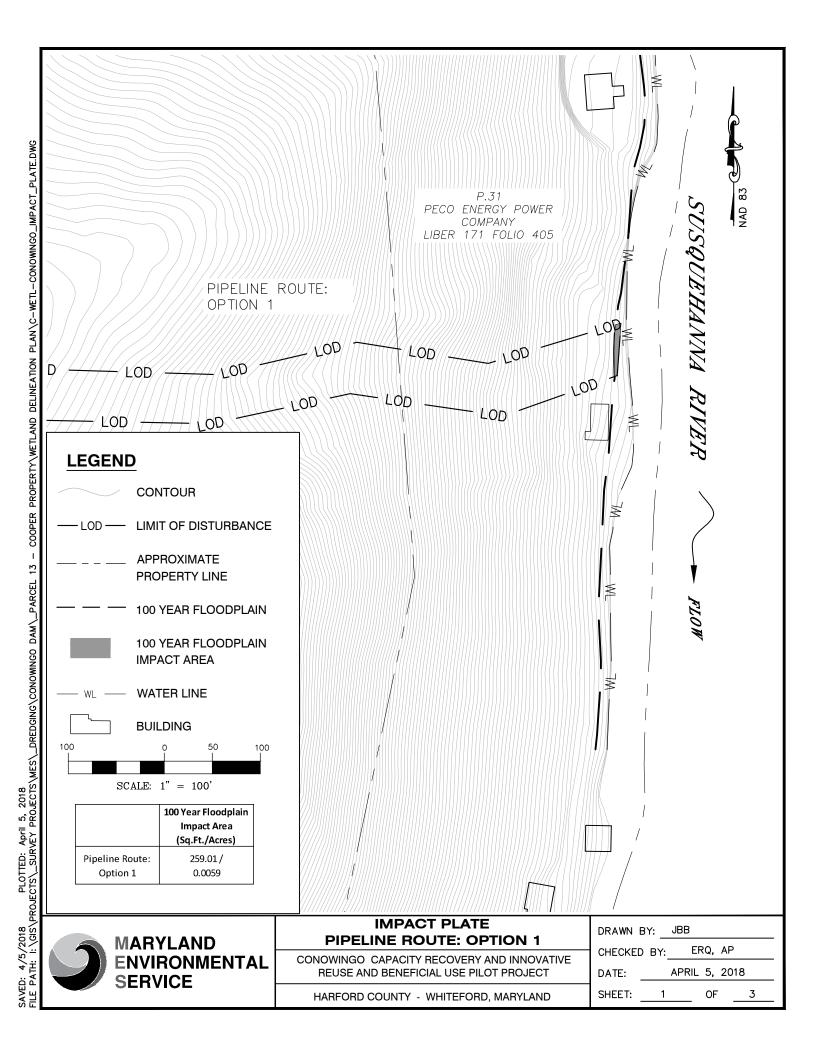
Rou'a. Bym

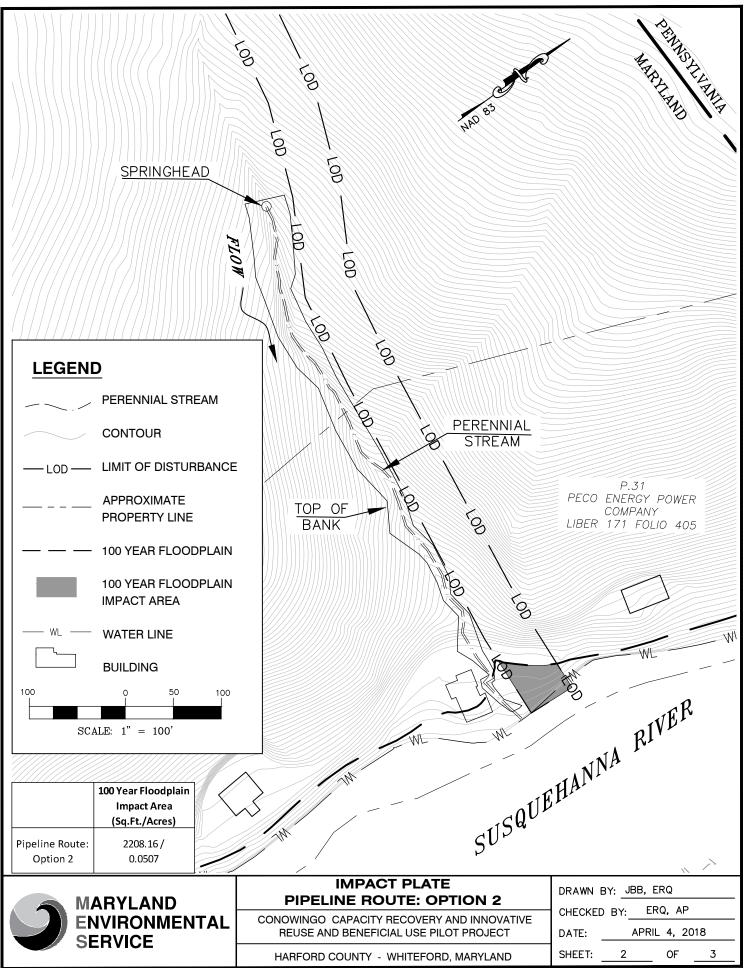
Lori A. Byrne, Environmental Review Coordinator Wildlife and Heritage Service MD Dept. of Natural Resources

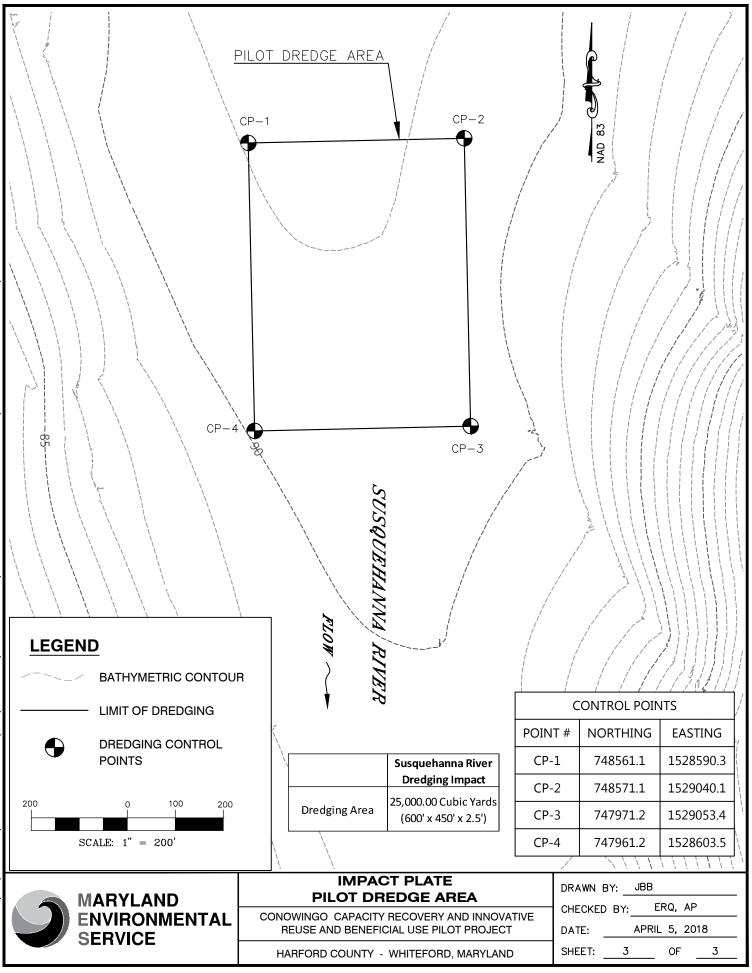
ER# 2017.1919.ce/ha Cc: S. A. Smith, DNR D. Brinker, DNR R. Limpert, DNR Attachments (2)

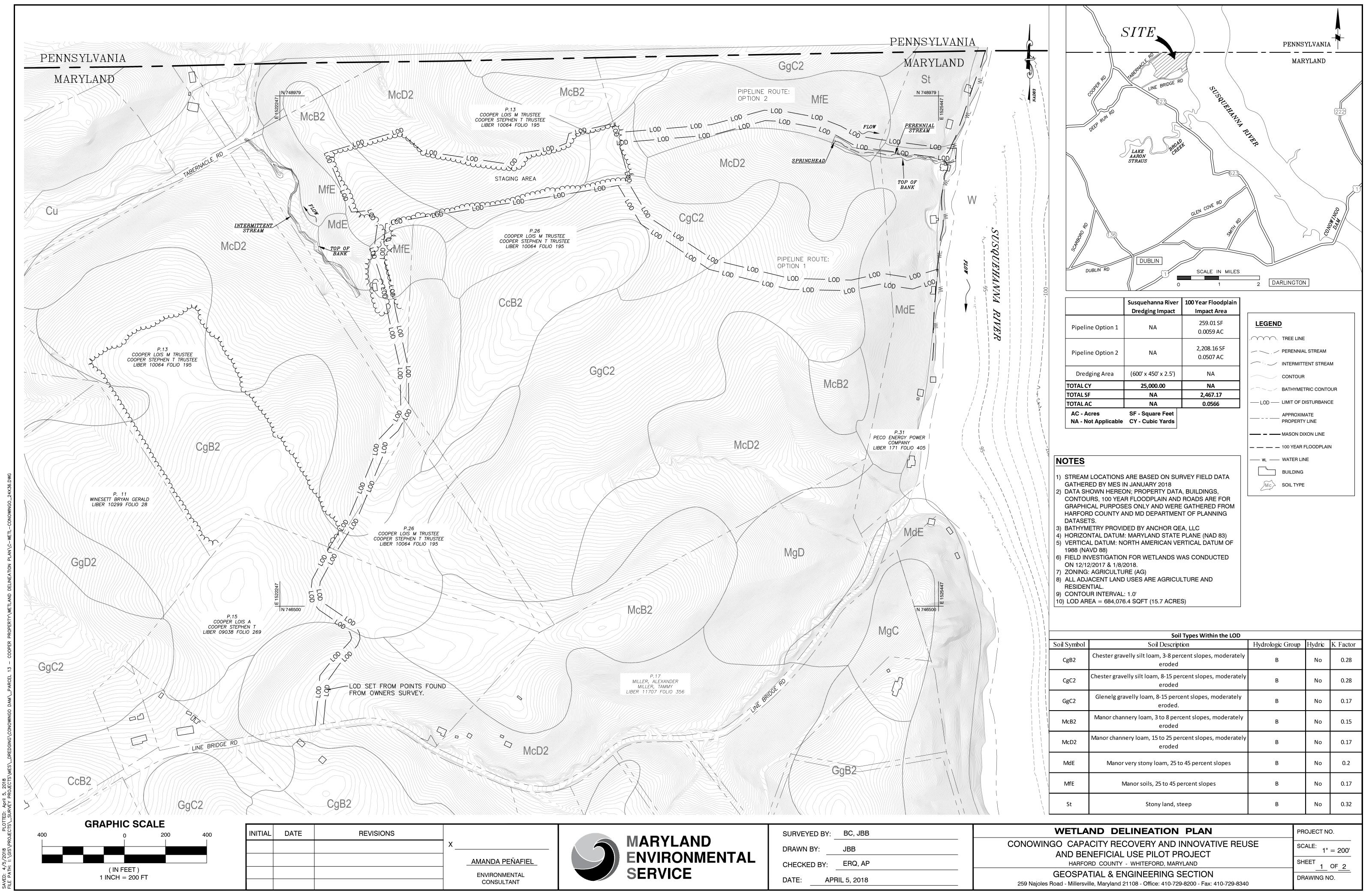
APPENDIX I

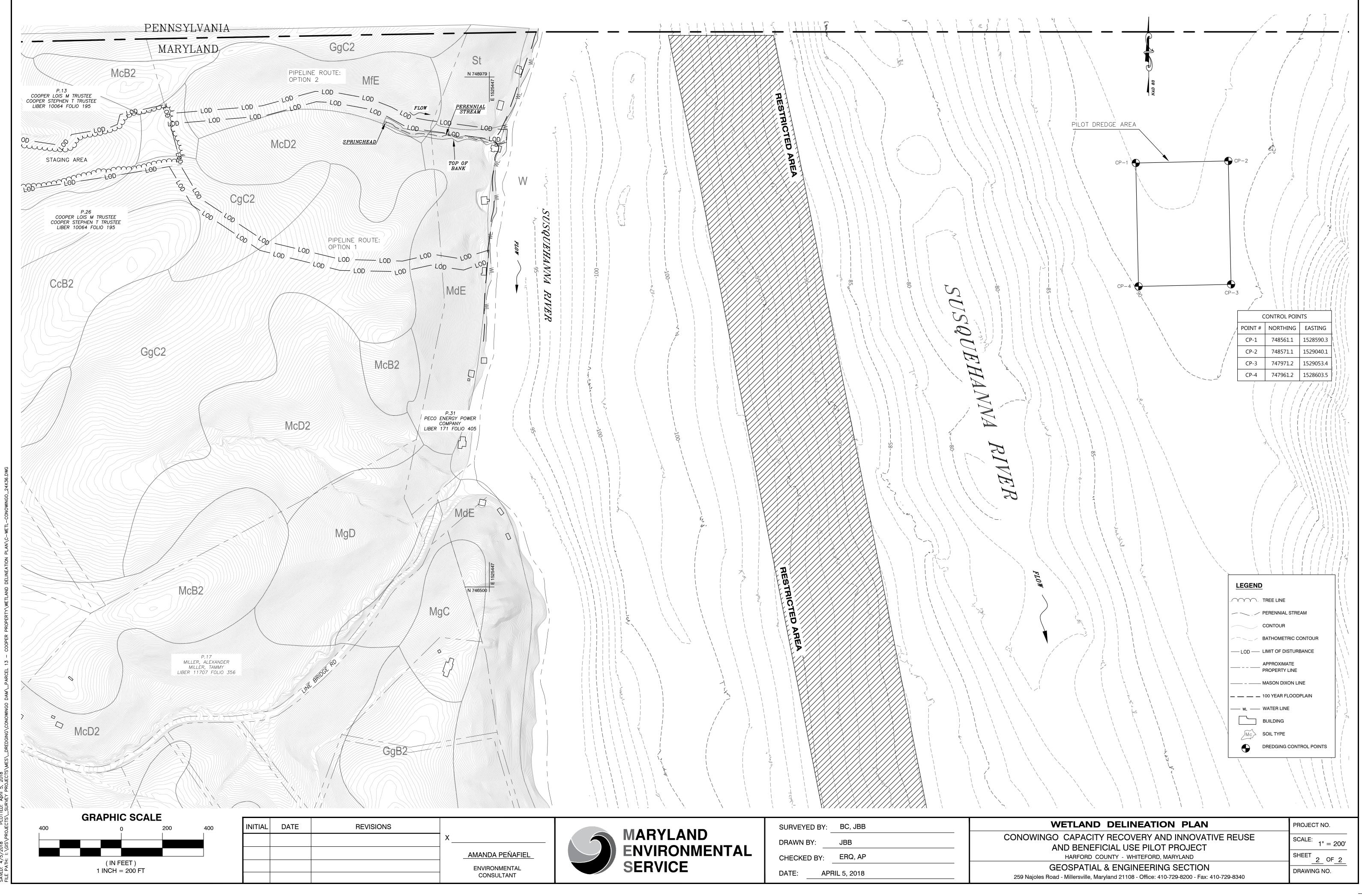
Wetland Delineation Plan











Attachment 8:

Sediment Core Analysis

Department of Natural Resources Resource Assessment Service MARYLAND GEOLOGICAL SURVEY Richard A. Ortt, Jr., Director

COASTAL AND ENVIRONMENTAL GEOLOGY FILE REPORT NO. 17-13

Conowingo Pond Dredging Secondary Site A Project: Coring Methodology and Results

By

Stephen Van Ryswick, Elizabeth Sylvia, and Anna Gillmor

October 2017



Lawrence J. Hogan, Jr. Governor

Boyd K. Rutherford Lieutenant Governor



Mark J. Belton Secretary

MARYLAND DEPARTMENT OF NATURAL RESOURCES Resource Assessment Service Tawes State Office Building 580 Taylor Avenue Annapolis, MD 21401 Toll Free Number: 1-(877) 620-8DNR Out of State call: (410) 260-8021 www.dnr.state.md.us

MARYLAND GEOLOGICAL SURVEY 2300 Saint Paul Street Baltimore, Maryland 21218 410-554-5500 www.mgs.md.gov Richard A. Ortt, Jr., Director

The facilities and services of the Maryland Department of Natural Resources are available to all without regard to race, color, religion, sex, sexual orientation, age, national origin or physical or mental disability. This document is available in an alternative format upon request from a qualified individual with a disability.

Executive Summary

The Maryland Geological Survey (MGS) was asked to collect an additional twelve cores in a 600-foot by 600-foot square (8.26 acres) within Maryland's limits of the Susquehanna River, above Conowingo Dam, after determining the original 475-foot by 475-foot square (5.12 acres) was unsuitable for dredging.

Sediment cores were collected, extruded, homogenized, sampled, and sent to laboratories for testing and physical and chemical analysis.

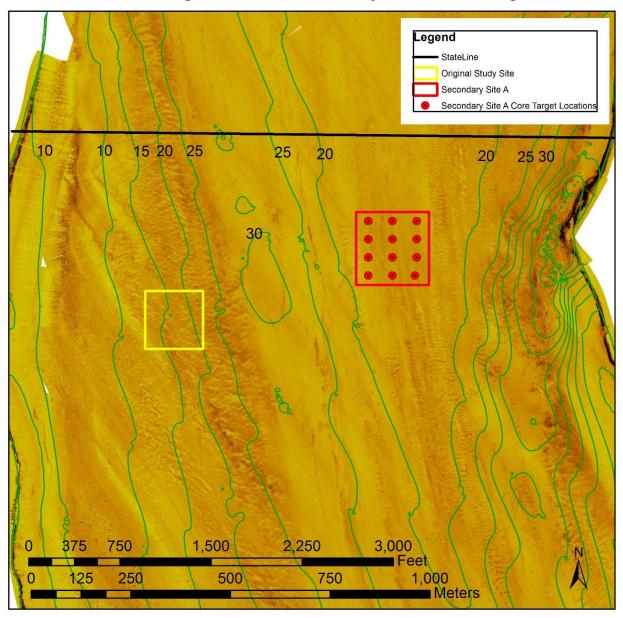
The cores were collected in September 2017. They ranged in thickness from 49 cm (1.6 ft) to 96 cm (3.1 ft). In order for an adequate amount of sediment to be collected for chemical analysis, two cores were collected at each of the twelve sites, for a total of 24 cores, ensuring enough volume of sample would be collected at each site.

Sediment samples were collected from the cores so that these sediments could be characterized via a broad suite of physical, chemical and nutrient analyses. These analyses correspond to those listed in Appendix A2 (Tables 1, 2 and 3) of the *Innovative Reuse and Beneficial Use Dredged Material Draft Guidance Document* prepared by Maryland Department of the Environment (MDE) in March 2017.

Methodology

Core Collection

Due to unforeseen circumstances, the original pilot study location was determined to be unsuitable to dredge for sediment reuse purposes (Figure 1). Therefore sediments were collected from an alternative location; Secondary Site A, the results of which are detailed in this report. Utilizing the location of the test cores taken during the initial pilot study, MGS collected cores from a 600-by-600 foot square within the State of Maryland, where the depth of the water is no less than 10 feet and where the sediment is sandy in texture. Utilizing bathymetry and side-scan sonar data previously collected in October 2014 by MGS for the Conowingo Pond, MGS located areas of interest that would be more suitable for sampling. Bathymetry, side-scan sonar data and evaluation of earlier test cores were used during the planning and placement of the Secondary Site A (Figure 2). These locations are in agreement with those provided in the *Conowingo Capacity Recovery and Innovative Reuse and Beneficial Use Pilot Project - Sampling Recommendations* memo provided from Anchor QEA to MES and MGS dated September 20, 2017.



Conowingo Pond Secondary Site A Coring

Figure 1. Conowingo Pond 475-foot pilot project study box (yellow) and the secondary study site box (red) with core locations. Imagery from 2014 side-scan sonar data with bathymetric contours labeled in feet.

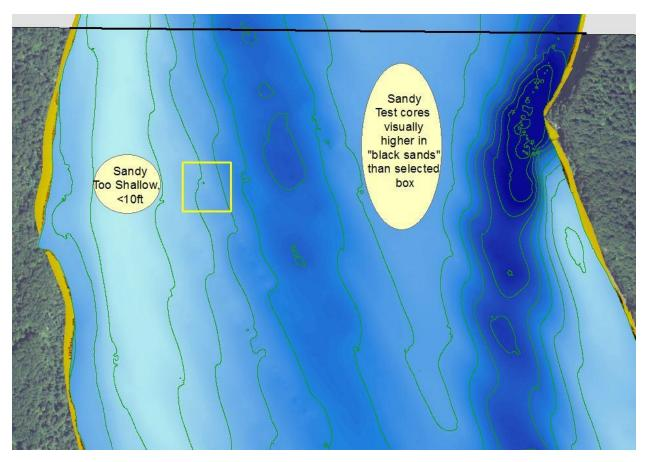


Figure 2. Summary of knowledge gained during test core collection. The yellow box indicates the original study site. The black line denotes the Maryland-Pennsylvania border.

Grain-size and visual observations gained by advancing test cores aided in preparation with selecting Secondary Site A. Using the test core sites and the Side Scan Sonar imagery, a 600-by-600 foot box was placed in a location that showed to have a high sand content relative to finer sediments accumulated in areas with greater water depth. Once an appropriate area was determined (Figure 3), coordinates for the corners of the square were noted and each of the twelve site locations for the cores were calculated based on equal spaced intervals within the square box (Figure 4). Coordinates for the corners and each of the collected cores were calculated with ArcGIS. The projected coordinate system is UTM-NAD 83 Zone 18 in meters. Target locations were input into the Carlson SurvPC software to get all cores spaced out evenly over the study box (Figure 4). The outer core locations were placed about 100 feet inside of the study box extents. Due to sample volume concerns for lab analysis, two cores were collected at each site which were differentiated by 'A' and 'B' after the core number. Separate coordinates were recorded for both 'A' and 'B' cores, as close to the target locations as possible.

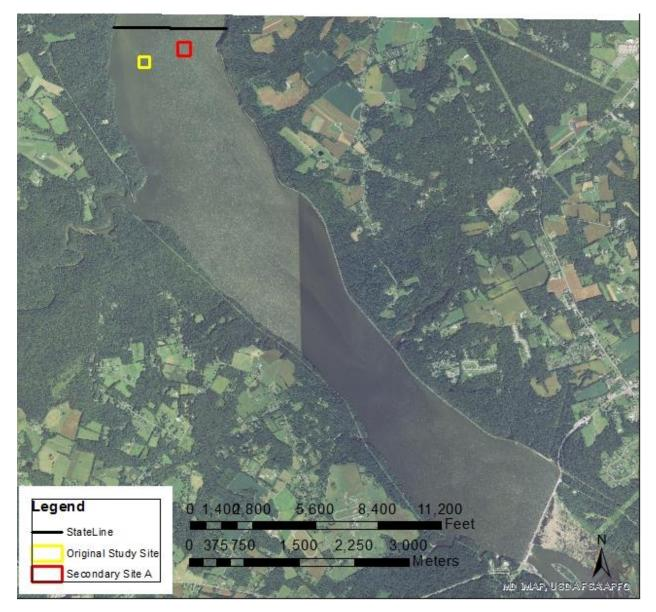


Figure 3. Maryland's portion of the Susquehanna River, above Conowingo Dam. The yellow box outlines the area of the original study stie. The red box illustrates the 600-foot square box used for Secondary Site A.




Figure 4. Target core locations mapped within the secondary study box, with 'A' and 'B' variations for each core site mapped at their extraction location. Background is 2014 side-scan imagery.

Sediment cores were collected in cellulose acetate butyrate (CAB) liners with a Benthos gravity corer with 60 kg (132 lbs) of lead weights to collect as much core as possible. Using the gravity corer system, the recovery thickness is determined by the coarseness and density of the accumulated sediments. Coarser, denser, sandy sediments limit the recovery thickness due to the internal friction within the core tube. The coarser surficial sediments are denoted in the side scan imagery as darker shades of yellow/brown (higher acoustic reflectivity) and finer surficial sediments are denoted as brighter shades of yellow (lower acoustic reflectivity) (Figures 1 and 4). The side scan imagery shows the surficial sediment characteristics at the time of acoustic data collection in October 2014. The accumulation 8-12 cm of finer silty sediments on the surface of all cores is indicative of a lower energy depositional environment during the period leading up to the coring dates. This can also been seen in the many alternating episodic layers

throughout all cores whereas the fines are winnowed out and coarser sands deposited during high flow events versus the deposition of fines during low flow periods (Appendix A). The secondary site study box was placed on a relatively flat, predominately sandy bar deposit that extends beyond the box to the south towards the dam. In addition to core locations, water depth below the vessel transducer was also recorded (Table 1). The transducer was approximately 1 foot below the water surface. Cores were capped onsite and stored on ice to be transported to the laboratory.

Core ID	Target Northing (UTM)	Target Easting (UTM)
SSA Core 1	4397325.2	394453.1
SSA Core 2	4397325.2	394514.1
SSA Core 3	4397325.2	394575.0
SSA Core 4	4397279.5	394453.1
SSA Core 5	4397279.5	394514.1
SSA Core 6	4397279.5	394575.0
SSA Core 7	4397233.8	394453.1
SSA Core 8	4397233.8	394511.0
SSA Core 9	4397233.8	394575.0
SSA Core 10	4397188.1	394453.1
SSA Core 11	4397188.1	394514.1
SSA Core 12	4397188.2	394570.5

Table 1. Target coordinates for each core.

Table 2. Actual collection coordinates for each core. Water depth is depth below transducer. Time is in DST.

Core ID	Actual Northing (UTM)	Actual Easting (UTM)	Water Depth (ft)	Collection Date	Collection Time
SSA Core 1A	4397324.9	394453.1	15	0/25/17	11:19 AM
SSA Core 1B	4397325.3	394452.6	- 15	9/25/17	11:42 AM
SSA Core 2A	4397325.4	394514.3	15	0/25/17	11:51 AM
SSA Core 2B	4397325.3	394514.3	- 15	9/25/17	12:15 AM
SSA Core 3A	4397324.3	394575.4	15	0/25/17	12:45 PM
SSA Core 3B	4397324.2	394575.2	- 15	9/25/17	12:43 PM
SSA Core 4A	4397279.3	394453.3	16.5	0/25/17	2:49 PM
SSA Core 4B	4397278.7	394453.9	10.5	9/25/17	3:03 PM
SSA Core 5A	4397279.5	394514.5	15.5	0/25/17	1:31 PM
SSA Core 5B	4397279.2	394514.1	15.5	9/25/17	1:42 PM
SSA Core 6A	4397279.5	394574.9	15.8	9/25/17	1:02 PM
SSA Core 6B	4397279.6	394574.4	15.8	9/23/17	1:08 PM
SSA Core 7A	4397233.6	394453.5	16.6	9/25/17	3:18 PM
SSA Core 7B	4397233.2	394452.3	10.0	9/23/17	3:33 PM
SSA Core 8A	4397233.3	394512.9	16.5	9/25/17	3:44 PM
SSA Core 8B	4397233.7	394513.2	10.5	9/23/17	3:57 PM
SSA Core 9A	4397233.5	394575.2	16.9	9/25/17	4:20 PM
SSA Core 9B	4397233.9	394575.1	- 16.8	9/23/17	4:29 PM
SSA Core 10A	4397189.0	394453.5	- 16	0/26/17	8:44 AM
SSA Core 10B	4397188.7	394453.9	10	9/26/17	8:59 AM
SSA Core 11A	4397188.1	394514.9	15.0	0/26/17	9:07 AM
SSA Core 11B	4397187.4	394514.7	- 15.8	9/26/17	9:15 AM
SSA Core 12A	4397187.6	394569.5	- 16.1	9/26/17	10:45 AM
SSA Core 12B	4397187.4	394569.6	10.1	9/20/1/	11:30 AM

Core Processing Methodology

Cores were taken back to the laboratory and placed in a refrigerator at 4°C until they were opened. One site at time, the longer of the two cores was removed from the fridge, cut open using a circular saw and laid on the lab bench. If necessary for sampling volume for the shorter cores (Cores 2, 5 and 8), the second of the two cores was also opened and the two cores laid side by side for processing. Pictures and sediment description logs were recorded to document pertinent observations regarding each core (Appendix A).

The longer of the two cores were placed on the lab bench to be sampled, while both 'A' and 'B' cores for Cores 2, 5 and 8 were placed next to each other to be sampled due to their shorter length. For Secondary Site A, Maryland Environmental Service and Maryland Department of the Environment chose to have MGS composite sample each of the cores over its length, and for Cores 2, 5, and 8, to composite sample the pair. The core sediments were homogenized, representatively sampled and placed into labeled glass jars.

Prior to sampling processes, the performance of a screening tool photo-ionization detector (PID) was evaluated via a bump-test. The PID detected 103.6 ppmv (parts per million by volume) in a 100 ppmv isobutylene standard gas, and detected 25% of the lower explosive limit (LEL) in a 25% LEL standard gas, indicating satisfactory performance. PID screening values ranged from 0.0 to 1.7 parts ppmv, only trace amounts, and no strong odors were observed. The sample for volatiles analysis was collected prior to homogenization from the approximate mid-point of length using a Terracore sampler and placed into vials with deionized (DI) water and/or methanol (MeOH) preservation. All remaining analytical samples were collected from a composite of the entire 30-36" length of the core. Composites were obtained by collecting sample mass distributed representatively from the entire 30-36" length of recovered core and homogenizing. Sample mass was placed into pre-labelled containers using clean, dedicated plastic scoops. Samples for acid volatile sulfide/simultaneously extracted materials (AVS/SEM) and total petroleum hydrocarbons – gasoline range organics (TPH-GRO) were sampled as completely filled containers with zero head space in accordance with the preservation requirements of their respective methods.

A broad suite of various geotechnical, environmental and agricultural analyses were performed on the sediment samples. An index file listing which sediment samples were submitted for which analysis is provided in Table 3.

In broadest overview, most samples were submitted for every analysis.

Additional specifics regarding the samples selected to complete the scope of work are as follows:

- Four out of 12 sediment samples (*i.e.* 33%) were analyzed for Dioxins. Dioxins were analyzed for in the sediments collected from Cores 3, 4, 9 and 11.
- Two out of 12 sediment samples (*i.e.* 16%) were analyzed for Volatiles. Volatiles were analyzed for in the sediments collected from Cores 4 and 11.
- All sediment samples were submitted as "extract and hold" for Toxicity Characteristic Leaching Potential Analysis (TCLP) in order to facilitate later selection of full list analysis on a subset of these samples. Following receipt and evaluation of the total concentrations data and spatial coverage, a subset of three samples were then chosen for full TCLP. These were Cores 3, 5 and 9.
- In exception, all sediment samples were analyzed for TCLP volatiles since no extract and hold option is feasible for this analysis.
- All remaining samples were submitted for all remaining analyses.

Sediment samples were shipped overnight air to TestAmerica (Pittsburgh PA) where they were received at proper temperature the following morning. Some analyses were performed at sister TestAmerica facilities (*e.g.* TestAmerica Burlington VT, Edison NJ, Knoxville TN and Canton OH). Sediment samples for agricultural analyses were sent to Agro Lab (Harrington DE) via coordination with MES.

Analytical results from the sediment samples are provided in table form (Appendix B). Analytical results are grouped by compound class and are divided into fifteen tables.

Table 3. List of analyses performed on each core.

Index Conowingo SSA Sediments			TCLP			Metals and Inorganics			Organics				Nutrients and Agricultural							
September 2017	7	ASTMs: 422, 854, 2216, 4318 and 2487	Full TCLP Metals, SVOCs, VOCs, Pest, Herb + PCB	PPL Metals inc. Hg + P, K, Mg, Ca	Hexavalent Chromium	AVS /SEM	Total Sulfides	Total Sulfates	Cyanide, Total and Free	На	Total Organic Carbon (Lloyd Kahn)	VOCs - Select List	SVOCs -TCL inc. PAHs	Organochlorine Pesticides	PCBs inc. Arochlors	Dioxins / Furans	TPH-DRO and GRO	Nutrients: P, NH3-N and TKN	Nutrients: P, K, Mg and Ca	Soluble Salts (Electrical Cond. 1:2, V:V)
				ſ									I				T	1		
CONOWINGO SSA-1 9/2	/27/2017	Х		Х	Х	Х	Х	Х	Х	Х	Х		Х	Х	Х		Х	Х	Х	Х
	/28/2017	Х		Х	Х	Х	Х	Х	Х	Х	Х		Х	Х	Х		Х	Х	Х	Х
CONOWINGO SSA-2 9/2	20/2011																			
	/27/2017	X	Х	х	х	Х	Х	Х	Х	Х	Х		Х	Х	Х	Х	Х	Х	Х	Х
CONOWINGO SSA-3 9/2			Х	X X	X X	X X	X X	X X	X X	X X	X X	Х	X X	X X	X X	X X	X X	X X	X X	X X
CONOWINGO SSA-3 9/2 CONOWINGO SSA-4 9/2	/27/2017	х	X X									X	-				-		X X	X X
CONOWINGO SSA-3 9/2 CONOWINGO SSA-4 9/2 CONOWINGO SSA-5 9/2	/27/2017 /27/2017	X X		Х	Х	Х	Х	Х	Х	Х	Х	X	Х	Х	Х		Х	х	Х	X X X
CONOWINGO SSA-3 9/: CONOWINGO SSA-4 9/: CONOWINGO SSA-5 9/: CONOWINGO SSA-6 9/:	/27/2017 /27/2017 /28/2017	X X X		X X	X X	X X	X X	X X	X X	X X	X X	X	X X	X X	X X		X X	X X	X X	X X X X
CONOWINGO SSA-3 9/: CONOWINGO SSA-4 9/: CONOWINGO SSA-5 9/: CONOWINGO SSA-6 9/: CONOWINGO SSA-7 9/:	/27/2017 /27/2017 /28/2017 /27/2017	X X X X		X X X	X X X	X X X	X X X	X X X	X X X	X X X	X X X	X	X X X	X X X	X X X		X X X	X X X	X X X	X X X X X X
CONOWINGO SSA-3 9/3 CONOWINGO SSA-4 9/3 CONOWINGO SSA-5 9/3 CONOWINGO SSA-6 9/3 CONOWINGO SSA-7 9/3 CONOWINGO SSA-8 9/3	/27/2017 /27/2017 /28/2017 /27/2017 /27/2017	X X X X X X		X X X X	X X X X	X X X X	X X X X	X X X X	X X X X	X X X X	X X X X	X	X X X X	X X X X	X X X X		X X X X	X X X X	X X X X	X X X X X X X
CONOWINGO SSA-3 9/: CONOWINGO SSA-4 9/: CONOWINGO SSA-5 9/: CONOWINGO SSA-6 9/: CONOWINGO SSA-7 9/: CONOWINGO SSA-8 9/: CONOWINGO SSA-9 9/:	/27/2017 /27/2017 /28/2017 /27/2017 /27/2017 /28/2017	X X X X X X X	X	X X X X X	X X X X X	X X X X X X	X X X X X	X X X X X X	X X X X X	X X X X X	X X X X X X	X	X X X X X	X X X X X	X X X X X X	X	X X X X X X	X X X X X X	X X X X X	X X X X X X
CONOWINGO SSA-3 9// CONOWINGO SSA-4 9// CONOWINGO SSA-5 9// CONOWINGO SSA-6 9// CONOWINGO SSA-7 9// CONOWINGO SSA-8 9// CONOWINGO SSA-8 9// CONOWINGO SSA-9 9// CONOWINGO SSA-9 9// CONOWINGO SSA-9 9// CONOWINGO SSA-10 9//	/27/2017 /27/2017 /28/2017 /27/2017 /27/2017 /28/2017 /27/2017	X X X X X X X X	X	X X X X X X	X X X X X X	X X X X X X	X X X X X X X	X X X X X X X	X X X X X X	X X X X X X	X X X X X X X	X	X X X X X X X	X X X X X X	X X X X X X	X	X X X X X X X	X X X X X X X	X X X X X X	X X X X X X X

Appendix A

Core Logs

This page is intentionally left blank.

Conowingo SSA Core # Water Depth – 15 ft Date collected – 9/25/2		l length of A – 89 cm 9/27/17, PID = 1.3 ppmv
Photograph	Interval (cm)	Description
17 -	0-8	5Y 4/1 Olive Gray, soft, soupy, watery mud
The loss of	8-13	Firm, gritty, silty black sand
6	13-23	5Y 4/1 Olive Gray, soft, soupy, watery silty mud
	23-28	Firmer than above section, silty sand
	28-36	5Y 4/1 Olive Gray, soft, soupy, watery, silty mud
	36-42	Firm, silty sand
	42-50	5Y 4/1 Olive Gray, soft, silty mud
	50-76	Very firm, laminated, slightly silty black sand (suspected coal)
	76-89	Very firm, slightly silty, fine sand with a lower black sand percentage than above section

Conowingo SSA Core #2A Total length of A – 51 cm Total length of B – 47 cm Water Depth – 15 ft Date collected – 9/25/17, Date opened – 9/28/17, PID = 1.3 ppmv						
Photograph	Interval (cm)	Description				
	0-8	Soft, soupy silty mud				
	8-34	Soft, muddy fine sand with 2cm thick laminations of black sand; firmer with depth starting at 26cm; less silty and more sandy with depth				
B	34-51	Medium to coarse grained black, angular, shiny sand (suspected coal)				

Conowingo SSA Core #3A Water Depth – 15.0 ft		of A – 83.5 cm
Date collected – 9/25/17,	Date opened – 9/27/1	7, PID = 1.7 ppmv
Photograph	Interval (cm)	Description
	0-8	5Y 4/1 Olive Gray, soft, not gritty, silty mud
	8-20	Firm, silty, muddy sand; laminations of black (N1-N2) sand (suspected coal) between 12-14cm
	20-24	Soft, silty mud
	24-38	Gritty, silty, muddy sand
	38-40	Silty, muddy, firm sand (suspected coal)
	40-50	5Y 4/1 Olive Gray, soft, silty, not gritty mud
	50-58	Mostly coarse, firm black (N1-N2) sand (suspected coal)
	58-74	Gritty, silty, muddy, sand (suspected coal- less abundant)
	74-83.5	Firm, gritty, coarse black (N1-N2) sand (suspected coal)

te collected – 9/25/17, Date op	ened – 9/27/17, PID = 1	.1 ppmv
Photograph	Interval (cm)	Description
E	0-10	5Y 4/1 Olive Gray, soft, soupy, not gritty, silty muc
AND DOWN S	10-12	Firm, coarse angular grained black sand
	12-18	Smooth, soft, watery, jiggly, silty mud
	18-25	Some black angular sand, increasing with depth; sandier, firmer, gritty, sandy mud with depth; gradational contact
	25-48	Silty, muddy sand
	48-52	< 2cm thick alternating laminations of 5Y 4/1 Oliv Gray fine sand and coarse, angular, black sand (suspected coal)
	52-58	Weakly laminated, firm, mostly coarse black sand
	58-62	Finely laminated 5Y 4/1 Olive Gray sand and black sand
	62-72	Coarse, angular, black sand (suspected coal)
	72-74	5Y 4/1 Olive Gray, firm, fine sand
	74-85	Firm, weakly laminated sands (black sands)

Water Depth – 15.8 ft							
Photograph	Interval (cm)	Description					
	0-8	Soft, soupy, silty mud					
	8-12	Slightly firm, medium black, coarse, angular sand with 5Y 4/1 Olive Gray mixed					
	12-14	Medium black angular sand					
	14-18	Mix of some black angular sand with 5Y 4/1 Olive Gray silt; medium firm					
	18-24	Alternating laminations of 5Y 4/1 Olive Gray silt and black sand					
	24-32	Medium black (N1-N2), angular sand (suspected coal)					
B	32-49	5Y 4/1 Olive Gray, fine quartz sand					

Conowingo SSA Core #64 Water Depth – 15.8 ft Date collected – 9/25/17		l length of A – 94 cm 9/27/17
Photograph	Interval (cm)	Description
	0-8	5Y 4/1 Olive Gray, medium firm silty mud
	8-18	Medium firm muddy sand; ½cm thick band of coarse black angular sand at 18cm
	18-26	Soft, muddy sand with gas pockets. No odor.
	26-30	Softer than above layer, silty muddy sand
	30-32	Sandier than above; medium firm, fine silty sand
	32-42	Soft, smooth, silty mud with gas pockets; finer with depth
	42-94	Alternating laminations of fine 5Y 4/1 Olive Gray sand and black (N1- N2) coarse angular sand (suspected coal); laminations up to 1cm in thickness and grading to a majority of black angular sand at depth

Conowingo SSA Core #7A Water Depth – 16.6 ft		length of A $-$ 93 cm
Date collected – 9/25/17		
Photograph	Interval (cm)	Description
F	0-12	5Y 4/1 Olive Gray, soft, soupy, watery silty mud with a clam at 6cm
	12-14	Soft, fine sand, some black (N2) sand with silty mud
	14-26	5Y 4/1 Olive Gray, soft, soupy, silty mud
	26-32	Medium firm, medium black (N2) sand
	32-46	5Y 4/1 Olive Gray, soft, soupy, watery mud
6	46-52	Medium firm, fine-medium grained black sand
	52-60	Soft, soupy, watery mud
	60-76	Many alternating laminations of coarse, angular black sand (suspected coal) and fine quartz sand
	76-93	Coarse black, angular sand (suspected coal)

Water Depth – 16.5 ft Date collected – 9/25/17, Date opene		
Photograph	Interval (cm)	Description
	0-8	5Y 4/1 Olive Gray, soft, soupy, watery, silty mud
	8-15	Black (N1) slightly silty, slightly firm black sand (suspected coal)
6	15-22	5Y 4/1 Olive Gray, very fine, silty sand
	22-27	Very firm, fine to medium grained black sands (suspected coal)
	27-30	5Y 4/1 Olive Gray, very fine, silty sand
	30-56	Very firm, fine, very silty sand with many alternating laminations of coal and quart: sands with a thick banding of black sand (suspected coal) from 42-46cm

Conowingo SSA Core #9 Water Depth – 16.8 ft Date collected – 9/25/1		l length of B – 96 cm 9/27/17, PID = 1.3 ppmv
Photograph	Interval (cm)	Description
	0-16	5Y 4/1 Olive Gray, soft, soupy, watery mud
	16-28	Medium grained, angular, black sand (suspected coal) with some silty mud; two lamina of medium black angular sand from 36-38cm
	38-42	Soft, soupy, silty mud with gas pockets
	42-48	Fine to medium grained sand
	48-64	Alternating laminations of 5Y 4/1 Olive Gray, fine to medium grained sand with coarse, angular, black sand (suspected coal), which is increasing with depth
	64-73	Coarse, angular, black, shiny sand (suspected coal)
	73-96	5Y 4/1 Olive Gray, very firm, fine silty quartz sand

Conowingo SSA Core # Water Depth – 16 ft		al length of A – 91.5 cm
Date collected – 9/26/	17, Date opened –	9/27/17, PID = 0.7 ppmv
Photograph	Interval (cm)	Description
	0-10	5Y 4/1 Olive Gray, soft, soupy, sandy mud
	10-18	Silty mud coarsening with depth from fine grained to coarse grained with angular sand at bottom
	18-28	Soft, soupy, watery mud
30	28-34	Firm, fine to medium grained quartz sand and black, angular sand
	34-42	5Y 4/1 Olive Gray, soft, silty, watery mud with gas pockets
	42-50	Fine to medium grained sand
President of the second se	50-52	Medium to coarse grained, black, angular sand (suspected coal)
	52-58	Soft, soupy, watery, silty mud
	58-74	Alternating laminations of angular, black, coarse sand (suspected coal) and fine quartz sand (thickness of 1-2cm)
	74-90	Angular, black sand fragments (suspected coal)
100 M	90-91.5	Firm, fine to medium quartz sand
The second se		1 · ·

Conowingo SSA Core #11A Water Depth – 15.8 ft	-	th of B – 96 cm
Date collected – 9/26/17, Dat Photograph	Interval (cm)	Description
	0-8	Soft, soupy, watery, silty mud
	8-18	Medium to coarse sand with many angular, black grains (suspected coal)
	18-30	Soft to firmer muddy sand with fine to medium, black, angular sand grains
	30-34	Abundant black angular sand (suspected coal)
	34-52	Fine sand with many thin laminations of medium grained, coarse, angular sand with 5Y 4/1 Olive Gray, fine grained silty quartz sand
	52-60	Firm, not gritty silty mud with gas pockets
	60-68	Firm, medium to coarse grained, black, angular sand (suspected coal)
	68-76	Quartz sand and black sand mixture
	76-92.5	Medium to fine grained gravel, angular, black sand (suspected coal)
	92.5-96	5Y 4/1 Olive Gray, firm, fine sand

Conowingo SSA Core #1 Water Depth – 16.1 ft Date collected – 9/26/1		I length of A – 88 cm 9/27/17, PID = 0.6 ppmv
Photograph	Interval (cm)	Description
	0-10	5Y 4/1 Olive Gray, very soft, soupy, watery, silty mud
	10-28	Medium firm, medium black, angular sand with silt mixed
	28-32	Black (N1-N2) angular sand (suspected coal)
	32-38	Very soft, watery, silty mud with trace sand
	38-46	Soft, silty sand
	46-60	5Y 4/1 Olive Gray, silty mud
The second w	60-62	5Y 4/1 Olive Gray, soft, fine, silty sand
	62-72	Angular, coarse, black, shiny sand (suspected coal); no laminations
	72-84	5Y 4/1 Olive Gray, firm, fine to medium sand with angular, black sand
	84-88	Fine to medium sand

This page is intentionally left blank.

Appendix B

Core Physical and Chemical Characterization Results

Conowingo SSA Se									Phy	/sical / Geo	otech					
September 20	017				ASTM: 422 Grain Size (%)				ASTM: 854 Specific Gravity	ASTM: 2216 Percent Moisture		ASTM: 4318 Atterberg Limits		ASTM: 2487 Unified Soil Classification System (USCS)		ASTM: 2937 In Place Density
		- · ·			m sand		1	gravel		%	LL	PL		Name	Symbol	g/cc
CONOWINGO SSA-1	9/27/2017	5	11.1	66	17.7	0.2	83.9	0	2.14	43		0		SI-SAND	SM	1.01
CONOWINGO SSA-2	9/28/2017	5.2	10.8		20.4	0.2	82.8	1.3	2.17	33.2	0	0		SI-SAND	SM	1.12
CONOWINGO SSA-3	9/27/2017	5	10.5		18.6	0.5	84.6	0	2.29	41.7	0	0		SI-SAND	SM	1.14
CONOWINGO SSA-4	9/27/2017	6.5	19.2	57.5	16.6	0.2	74.3	0	2.27	47.6	0	0		SI-SAND	SM	1.07
CONOWINGO SSA-5	9/28/2017	4.5	10.1	63.2	21.7	0.4	85.3	0.1	2.19	35.2	0	0		SI-SAND	SM	1.12
CONOWINGO SSA-6	9/27/2017	4.4	16		15.7	0.2	79.6	0	2.07	37.1	0	0		SI-SAND	SM	1.08
CONOWINGO SSA-7	9/27/2017	7	19.4	56	17.4	0.2	73.6	0	2.08	49.6	0	0	NP	SI-SAND	SM	1.03
CONOWINGO SSA-8	9/28/2017	4.1	5.7	70.3	19.8	0.1	90.2		2.25	42.2	0	0		PG-SAND-W-SILT	SP-SM	1.15
CONOWINGO SSA-9	9/27/2017	1.4	4.3	60.3	31.6	2.3	94.2	0.1	2.06	37.9	0	0	NP	SI-SAND	SM	1.10
CONOWINGO SSA-10	9/27/2017	8	9.7	61.3	20.6	0.4	82.3	0	2.26	62.8	0	0		SI-SAND	SM	0.921
CONOWINGO SSA-11	9/27/2017	4.8	11.5	57	26.3	0.3	83.6	0.1	2.06	44.6	36	30		SI-SAND	SM	1.04
CONOWINGO SSA-12	9/27/2017	4.8	15.5	53.8	24.3	1.6	79.7	0	2.08	47	0	0	NP	SI-SAND	SM	1.06
LL = LIQUID LIMIT PL = LASTIC LIMIT PI = PLASTICITY INDEX USCS CLASSES SI-SAND = SILTY S PG-SAND WITH S SM = SAND, SILTY SP = SAND, POOF	SAND ILT = POORL		DED SA	AND WI	TH SIL	т										

					Priori	ity Polluta	ant List M	etals inc. N	lercury an	d Hexaval	ent Chrom	nium				-	Total N	utrients	
Conowingo SSA Sedin September 2017	ients	Silver (Ag)	Arsenic (As)	Beryllium (Be)	Cadmium (Cd)	Total Chromium (Cr)	Hexavalent Chromium	Copper (Cu)	Mercury (Hg)	Nickel (Ni)	Lead (Pb)	Antimony (Sb)	Selenium (Se)	Thallium (TI)	Zinc (Zn)	Total Potassium (K)	Total Magnesium (Mg)	Total Calcium (Ca)	Total Organic Carbon (C)
Category 1 (HQ 0.1, risk 10E-06 R	tesidential	39	0.68	16	7.1		0.3	310	1.1	82	400		39	0.078	2,300				
Category 2 (HQ 0.1, risk 10E-06) I	ndustrial	580	3	230	98		6.3	4,700	4.6	1,100	800		580	1.2	35,000				
Category 3 (HQ 1.0, risk 10E-05) (Construction	1,700	142	613	275		420	13,600	8.1	2,020	800		1,700	3.4	102,000				
Category 3 (HQ 1.0, risk 10E-05) (Composite	5,840	30	2,290	982		63	46,700	36.7	11,100	3,850		5,840	11.7	350,000				
		mg/kg Q	mg/kg Q	mg/kg Q	mg/kg Q	mg/kg Q	mg/kg Q	mg/kg Q	mg/kg Q	mg/kg Q	mg/kg Q	mg/kg Q	mg/kg Q	mg/kg Q	mg/kg Q	mg/kg	mg/kg	mg/kg	wt%
CONOWINGO SSA-1	9/27/2017	0.13	4.7	0.79	0.27	6.0 B	0.16 U	21	0.038	25	17	0.27	1.4	0.094	91	430	820	690	25
CONOWINGO SSA-2	9/28/2017	0.20	5.5	0.95	0.37	8.3 B	0.16 U	26	0.035	32	19	0.24	1.6	0.11	110	500	1300	990	24
CONOWINGO SSA-3	9/27/2017	0.30	6.1	1.1	0.52	9.3 B	0.17 U	26	0.033	34	22	0.25	1.4	0.12	130	510	1300	950	40
CONOWINGO SSA-4	9/27/2017	0.30	6.0	1.1	0.53	9.9 B	0.17 U	28	0.057	36	23	0.28	1.5	0.13	130	590	1400	1100	49
CONOWINGO SSA-5	9/28/2017	0.15	5.7	1.0	0.32	7.2 B	0.16 U	23	0.044	32	17	0.25	1.3	0.11	110	510	1100	820	28
CONOWINGO SSA-6	9/27/2017	0.18	5.3	1.1	0.41	11 B	0.15 U	23	0.062	35	22	0.24	1.1	0.12	120	650	1900	1300	20
CONOWINGO SSA-7	9/27/2017	0.23	6.2	1.1	0.46	8.4 B	0.18 U	28	0.038	35	22	0.30	1.8	0.13	120	520	1100	910	38
CONOWINGO SSA-8	9/28/2017	0.13	5.7	1.1	0.29	6.9 B	0.17 U	25	0.039	32	18	0.28	1.6	0.11	110	550	1100	940	18
CONOWINGO SSA-9	9/27/2017	0.26	5.7	1.1	0.45	8.9 B	0.16 U	24	0.035	38	20	0.33	1.4	0.12	130	560	1200	890	26
CONOWINGO SSA-10	9/27/2017	0.39	5.7	1.2	0.58	10 B	0.17 U	28	0.062	32	24	0.27	1.5	0.12	130	600	1400	1100	53
CONOWINGO SSA-11	9/27/2017	0.29	6.3	1.3	0.51	10 B	0.17 U	29	0.042	36	24	0.30	1.6	0.12	140	630	1400	1200	44
CONOWINGO SSA-12	9/27/2017	0.19	5.2	1.1	0.36	7.4 B	0.18 U	24	0.061	31	18	0.28	1.4	0.11	110	510	1100	910	21
mg/kg = milligram per kilogram (pa Q = Data Qualifier, if applicable	art per million)																		

U = Undetected at the indicated reporting limitJ = Trace detection below the reporting limit, but above the method detection limit, and is an estimated value

Conowingo SSA Sedim	onte			Acio	d-Volatile Sulf	ide and Simul	taneously Ex	tracted Materi	al, Total Su	lfide, Sulfate,	Cyanide and	рН		
September 2017	ents	Cadmium as SEM	Copper as SEM	Lead as SEM	Mercury as SEM	Nickel as SEM	Zinc as SEM	Acid Volatile Sulfide (AVS)	SEM/AVS Ratio	Total Sulfides	Total Sulfates (deionized water leach)	Total Cyanide	Free Cyanide	На
Category 1 (HQ 0.1, risk 10E-06 Res												2.3		
Category 2 (HQ 0.1, risk 10E-06) Inc												15		
Category 3 (HQ 1.0, risk 10E-05) Co												32.6		
Category 3 (HQ 1.0, risk 10E-05) Co	mposite											147		
	0/07/0047	mg/kg Q	mg/kg Q	mg/kg Q	mg/kg Q	mg/kg Q	mg/kg Q	mg/kg Q	molar	mg/kg Q	mg/kg Q	mg/kg Q	mg/kg Q	s.u. Q
CONOWINGO SSA-1	9/27/2017	0.17 B	5.7 B	12 B	0.0023 U	15	70 B 79 B	17 J	2.8	22 J	30	0.11 U	0.61 J	6.9 HF
CONOWINGO SSA-2	9/28/2017	0.23 B	5.5 B	14 B	0.0023 U	19		43	1.3	45	40	0.10 U	0.42 U	6.8 HF
CONOWINGO SSA-3	9/27/2017	0.36 B	8.4 B	18 B	0.0024 U	24	100 B	28	2.5	47	78	0.10 U	0.42 U	6.7 HF
CONOWINGO SSA-4	9/27/2017	0.33 B	7.3 B	18 B	0.0025 U	24	100 B 67	25	2.7	24 J	88	0.12 U	0.47 U	6.7 HF
CONOWINGO SSA-5	9/28/2017	0.23	3.7	13	0.0023 U	16	67 71 B	18 JB	2.5	21 U	30	0.11 U	0.43 U	6.9 HF
CONOWINGO SSA-6 CONOWINGO SSA-7	9/27/2017 9/27/2017	0.18 B 0.30 B	7.8 B 4.8 B	12 B 19 B	0.0023 U 0.0026 U	18 24	100 B	10 J 37	4.9 1.8	45	23 72	0.10 U 0.12 U	0.46 J 0.51 J	6.9 HF 6.8 HF
				19 В 14 В						63	54			
CONOWINGO SSA-8	9/28/2017	0.18 B	5.5 BF1		0.0024 U	19	91 B 82 B	32 F1F2	1.9 2.3	63 47	-	0.11 U	0.48 J	6.8 HF
CONOWINGO SSA-9 CONOWINGO SSA-10	9/27/2017 9/27/2017	0.22 B	5.8 B 7.1 B	13 B 18 B	0.0024 U 0.0025 U	21 23	82 B 100 B	24 44	2.3 1.6		79 72	0.10 U 0.11 U	0.49 J 0.48 J	6.8 HF 6.8 HF
CONOWINGO SSA-10 CONOWINGO SSA-11	9/27/2017	0.35 B	7.1 B 7.7 B	18 B		23	95 B	44 ND		50	30			
CONOWINGO SSA-11 CONOWINGO SSA-12	9/27/2017	0.32 B		10 B	0.0025 U		95 B 98 B	טא 17 J		24 J		0.11 U 0.11 U	0.44 U	6.8 HF 6.7 HF
mg/kg = milligram per kilogram (partQ = Data Qualifier, if applicableHF = Hold time field (measurement isB = Substance also detected in the EU = Undetected at the indicated metJ = Trace detection below the reportF1 = Matrix Spike / Matrix Spike DupF2 = Matrix Spike / Matrix Spike Dup	per million) s recommende Blank. hod detection I ing limit, but at licate were ou	imit bove the methoo tside acceptanc	d detection limit, a e limits	ction) and is an estima	0.0025 U ted value	23	30 D	1 <i>1</i> J	4.0	23 U	42	0.110	0.44 U	0.7 ПГ

Conowingo SSA Sodimon	to				Vol	atile Organ	ic Compou	nds			
Conowingo SSA Sediment September 2017	15	Benzene	Toluene	Ethylbenzene	Xylenes	Methyl <i>tert</i> -butyl Ether (MTBE)	Tetra- chloroethylene (PCE)	Tri- Chloroethylene (TCE)	Carbon Tetrachloride	Vinyl Chloride	Methylene Chloride
Category 1 (HQ 0.1, risk 10E-06 Reside	ential	1.2	490	5.8	58	47	8.1	0.41	0.65	0.059	35
Category 2 (HQ 0.1, risk 10E-06) Indus	trial	5.1	4,700	25	250	210	39	1.9	2.9	1.7	320
Category 3 (HQ 1.0, risk 10E-05) Const	truction	90.2	11,400	1,410	519	11,500	82.1	3.9	124	80.2	754
Category 3 (HQ 1.0, risk 10E-05) Comp	osite	50.8	46,800	254	2,490	2,050	389	18.7	28.7	16.8	3,160
		mg/kg Q	mg/kg Q	mg/kg Q	mg/kg Q	mg/kg Q	mg/kg Q	mg/kg Q	mg/kg Q	mg/kg Q	mg/kg Q
CONOWINGO SSA-4	9/27/2017	0.0028 U	0.0024 U	0.0031 U	0.0062 U	0.0053 U	0.0029 U	0.0022 U	0.0048 U	0.0053 U	0.0034 U
CONOWINGO SSA-11 9/28/201		0.0032 U	0.0027 U	0.0035 U	0.0069 U	0.0059 U	0.0032 U	0.0024 U	0.0053 U	0.0059 U	0.0038 U
mg/kg = milligram per kilogram (part pe	r million)										

Q = Data Qualifier, if applicable U = Undetected at the indicated method detection limit

Concuring a CCA Coding						Se	emi-Volatile	e Organic	Compoun	ds				
Conowingo SSA Sedim September 2017	ents			ų	ENE	Ш			ENE	ų		щ	ЕХУЦ)	
*detects only reported see lab package for full compound	l list	1,1'-BIPHENYL	2-METHYL- NAPHTHALENE	ACENAPHTHENE	ACENAPHTHYLENE	ACETOPHENONE	ANTHRACENE	BENZO[A] ANTHRACENE	BENZO[A]PYRENE	BENZO[B] FLUORANTHENE	BENZO[G,H,I] PERYLENE	BENZO[K] FLUORANTHENE	BIS(2-ЕТНҮ LHEXYL) РНТНАLATE	CARBAZOLE
Category 1 (HQ 0.1, risk 10E-06 Resid		4.7	24	360		780	1,800	0.16	0.016	0.16		1.6	39	
Category 2 (HQ 0.1, risk 10E-06) Indu		20	300	4,500		12,000	23,000	2.9	0.29	2.9		29	160	
Category 3 (HQ 1.0, risk 10E-05) Con		41.5	958	14,400		33,900	71,900	237	24	240		2,390	5,140	9,380
Category 3 (HQ 1.0, risk 10E-05) Com	nposite	200	3,010	45,200		11,700	226,000	28.7	2.9	28.9		289	1,640	1,150
		mg/kg Q	mg/kg Q	mg/kg Q	mg/kg Q	mg/kg Q	mg/kg Q	mg/kg Q	mg/kg Q	mg/kg Q	mg/kg Q	mg/kg Q	mg/kg Q	mg/kg Q
CONOWINGO SSA-1	9/27/2017	0.022 J	0.092	0.012	0.03	0.0059 J	0.038	0.042	0.037	0.044	0.031	0.016	1.4	0.0075
CONOWINGO SSA-2	9/28/2017	0.029	0.12	0.016	0.041	0.006 J	0.054	0.061	0.053	0.064	0.043	0.022	0.063	0.0099
CONOWINGO SSA-3	9/27/2017	0.027	0.11	0.023	0.045	0.0062 J	0.071	0.19	0.15	0.18	0.11	0.08	0.053	0.029
CONOWINGO SSA-4	9/27/2017	0.024 J	0.1	0.015	0.038	0.0056 J	0.053	0.081	0.069	0.089	0.061	0.029	0.093	0.013
CONOWINGO SSA-5	9/28/2017	0.023 J	0.091	0.012	0.041	0.0047 J	0.074	0.11	0.095	0.11	0.076	0.033	0.051	0.0073
CONOWINGO SSA-6	9/27/2017	0.022 J	0.086	0.013	0.036	0.0059 J	0.047	0.063	0.06	0.072	0.056	0.026	0.05	0.0086
CONOWINGO SSA-7	9/27/2017	0.026	0.11	0.019	0.085	0.0062 J	0.11	0.19	0.15	0.18	0.11	0.061	0.08	0.01
CONOWINGO SSA-8	9/28/2017	0.023	0.095	0.013	0.034	0.0052 J	0.048	0.058	0.048	0.056	0.042	0.019	0.05	0.0078
CONOWINGO SSA-9	9/27/2017	0.27	1	0.14	0.37	0.062 J	0.59	0.72	0.55	0.66	0.5	0.26	0.82	0.08
CONOWINGO SSA-10	9/27/2017	1.8 J	7.6	1.2	4.4	0.5 J	5.3	5.8	5.7	6.8	5.4	1.7	6.9	0.75
CONOWINGO SSA-11	9/27/2017	0.034	0.14	0.022	0.082	0.0095 J	0.093	0.14	0.12	0.13	0.1	0.053	0.097	0.013
CONOWINGO SSA-12	9/27/2017	0.025	0.091	0.014	0.037	0.0045 J	0.057	0.08	0.069	0.078	0.064	0.025	0.2	0.0084
mg/kg = milligram per kilogram (part p Q = Data Qualifier, if applicable J = Trace detection below the reportin		e the metho	d detection	limit, and is	an estimate	ed value								

					S	emi-Volatil	le Organic	Compour	nds				
	CHRYSENE	DIBENZ(A,H) ANTHRACENE	DIBENZOFURAN	DIETHYL РНТНАLATE	DI-N-BUTYL PHTHALATE	FLUORANTHENE	FLUORENE	INDENO[1,2,3-CD] PYRENE	METHYLPHENOL, 3 & 4	NAPHTHALENE	PHENANTHRENE	PHENOL	PYRENE
Category 1 (HQ 0.1, risk 10E-06 Residential	16	0.016	7.3	5,100	630	240	240	0.16		3.8		1,900	180
Category 2 (HQ 0.1, risk 10E-06) Industrial	290	0.29	100	66,000	8,200	3,000	3,000	2.9		17		25,000	2,300
Category 3 (HQ 1.0, risk 10E-05) Construction	23,900	24	310	206,000	25,700	9,580	9,580	240	257	123		77,000	22,600
Category 3 (HQ 1.0, risk 10E-05) Composite	2,890	2.9	1,040	657,000	82,100	30,100	30,100	28.9	821	167		246,000	7,190
	mg/kg Q	mg/kg Q	mg/kg Q	mg/kg Q	mg/kg Q	mg/kg Q	mg/kg Q	mg/kg Q	mg/kg Q	mg/kg Q	mg/kg Q	mg/kg Q	mg/kg Q
CONOWINGO SSA-1	0.055	0.0077	0.017 J	0.01 J	0.0075 J	0.11	0.031	0.024	0.019 J	0.14	0.12	0.015 J	0.11
CONOWINGO SSA-2	0.073	0.0096	0.02 J	0.0067 J	0.0052 J	0.15	0.042	0.037	0.02 J	0.19	0.16	0.0066 J	0.14
CONOWINGO SSA-3	0.21	0.028	0.025	0.013 J	0.0065 J	0.45	0.05	0.1	0.017 J	0.18	0.29	0.021 J	0.34
CONOWINGO SSA-4	0.093	0.017	0.019 J	0.0088 J	0.0051 J	0.18	0.037	0.053	0.024 J	0.15	0.16	0.024 J	0.16
CONOWINGO SSA-5	0.12	0.021	0.017 J	0.0064 J	0.0062 J	0.22	0.032	0.066	0.011 J	0.14	0.15	0.0097 J	0.18
CONOWINGO SSA-6	0.076	0.015	0.018 J	0.012 J	0.0096 J	0.16	0.035	0.046	0.021 J	0.13	0.14	0.0089 J	0.14
CONOWINGO SSA-7	0.19	0.037	0.021 J	0.011 J	0.0075 J	0.43	0.053	0.1	0.021 J	0.17	0.29	0.016 J	0.29
CONOWINGO SSA-8	0.067	0.011	0.017 J	0.0083 J	0.0055 J	0.14	0.032	0.033	0.013 J	0.16	0.13	0.0067 J	0.12
CONOWINGO SSA-9	0.78	0.12	0.25	0.096 J	0.067 J	1.7	0.4	0.42	0.14 J	1.7	1.7	0.14 J	1.4
CONOWINGO SSA-10	7.3	1.3	1.4 J	0.51 J	1.2 J	14	2.9	4.3	2.5	11	12	2.7	12
CONOWINGO SSA-11	0.15	0.031	0.028	0.011 J	0.0082 J	0.32	0.055	0.087	0.045	0.23	0.25	0.012 J	0.24
CONOWINGO SSA-12	0.09	0.015	0.02 J	0.0068 J	0.005 J	0.15	0.036	0.051	0.016 J	0.15	0.16	0.0081 J	0.16
mg/kg = milligram per kilogram (part per million) Q = Data Qualifier, if applicable J = Trace detection below the reporting limit, but at	ove the me	thod detection	on limit, and	is an estima	ated value								

Conquingo SSA Sodimo											Or	gano-Chlor	ine Pestic	ides									
Conowingo SSA Sedime September 2017	ents	1,4'-DDD	I,4'-DDE	I,4'-DDT	ALDRIN	агрна-внс	ЗЕТА-ВНС	CHLORDANE (TECHNICAL)	CHLORO- BENSIDE	DCPA	DELTA-BHC	DIELDRIN	ENDOSULFAN I	ENDOSULFAN II	ENDOSULFAN SULFATE	ENDRIN	ENDRIN ALDEHYDE	GAMMA-BHC (LINDANE)	HEPTACHLOR	HEPTACHLOR EPOXIDE	МЕТНОХҮ- СНLOR	ИКЕХ	TOXAPHENE
Category 1 (HQ 0.1, risk 10E-06 Resi	dential	2.3	2	1.9	0.039	0.086	0.3	1.7	• -		-	0.034	47	47		1.9	- 、	0.57	0.13	0.07	32	0.036	0.49
Category 2 (HQ 0.1, risk 10E-06) Indu		9.6	9.3	8.5	0.18	0.36	1.3	7.7				0.14	700	700		25		2.5	0.63	0.33	410	0.17	2.1
Category 3 (HQ 1.0, risk 10E-05) Cor		514	693	155	10	29.8	104	130				11.7	2040	2040		77.1		90.2	44.9	4.4	1,280	12.3	171
Category 3 (HQ 1.0, risk 10E-05) Cor	nposite	95.7	92.8	85.3	1.8	3.7	12.8	76.6				1.4	7010	7010		246		25.4	6.3	3.3	4,100	1.7	20.9
		mg/kg Q	mg/kg Q	mg/kg Q	mg/kg Q	mg/kg Q	mg/kg Q	mg/kg Q	mg/kg Q	mg/kg Q	mg/kg Q	mg/kg Q	mg/kg Q	mg/kg Q	mg/kg Q	mg/kg Q	mg/kg Q	mg/kg Q	mg/kg Q	mg/kg Q	mg/kg Q	mg/kg Q	mg/kg Q
CONOWINGO SSA-1	9/27/2017	0.0012	0.0011	0.66 p	0.0001 U	0.0001 U	0.0001 U	0.0012 U	0.0001 U	0.0001 U	0.0001 JP	0.00007 U	0.0001 U	0.0001 U	0.0001 U	0.0001 U	0.0001 U	0.0001 U	0.0001 U	0.00014 Jp	0.0001 U	0.0001 U	0.0078 U
CONOWINGO SSA-2	9/28/2017	0.0012	0.001	0.0001 U	0.0001 U	0.0001 U	0.0001 U	0.0012 U	0.0001 U	0.0001 U	0.0001 U	0.00007 U	0.0001 U	0.0001 U	0.0001 U	0.0001 U	0.0001 U	0.0001 U	0.0001 U	0.000073	0.0001 U	0.0001 U	0.0078 U
CONOWINGO SSA-3	9/27/2017	0.0017	0.0014	0.0001 U	0.0001 U	0.0001 U	0.0001 U	0.0013 U	0.0001 U	0.0001 U	0.0001 U	0.00008 U	0.0001 U	0.0001 U	0.0001 U	0.0001 U	0.0001 U	0.0001 U	0.0001 U	0.000078	0.0001 U	0.0001 U	0.0083 U
CONOWINGO SSA-4	9/27/2017	0.0011	0.0014	0.60 p	0.0001 U	0.0001 U	0.0001 U	0.0014 U	0.0001 U	0.0001 U	0.0001 U	0.00008 U	0.0001 U	0.0001 U	0.0001 U	0.0001 U	0.0001 U	0.0001 U	0.0001 U	0.00011 Jp	0.0001 U	0.0001 U	0.0086 U
CONOWINGO SSA-5	9/28/2017	0.001	0.0007	0.0001 U	0.0001 U	0.0001 U	0.0001 U	0.0013 U	0.0001 U	0.0001 U	0.0001 U	0.00008 U	0.0001 U	0.0001 U	0.0001 U	0.0001 U	0.0001 U	0.0001 U	0.0001 U	0.000076	0.0001 U	0.0001 U	0.0081 U
CONOWINGO SSA-6	9/27/2017	0.0013	0.0011	0.0001 U	0.0001 U	0.0001 U	0.0001 U	0.0012 U	0.0001 U	0.0001 U	0.0001 U	0.00007 U	0.0001 U	0.0001 U	0.0001 U	0.0001 U	0.0001 U	0.0001 U	0.0001 U	0.000074	0.0001 U	0.0001 U	0.0078 U
CONOWINGO SSA-7	9/27/2017	0.0013	0.0014	0.0001 U	0.0001 U	0.0001 U	0.0001 U	0.0014 U	0.0001 U	0.0001 U	0.0001 U	0.00008 U	0.0001 U	0.0001 U	0.0001 U	0.0001 U	0.0001 U	0.0001 U	0.0001 U	0.000083	0.0001 U	0.0001 U	0.0088 U
CONOWINGO SSA-8	9/28/2017	0.0011	0.0008	0.0001 U	0.0001 U	0.0001 U	0.0001 U	0.0013 U	0.0001 U	0.0001 U	0.0001 U	0.00008 U	0.0001 U	0.0001 U	0.0001 U	0.0001 U	0.0001 U	0.0001 U	0.0001 U	0.000083 Jp	0.0001 U	0.0001 U	0.0081 U
CONOWINGO SSA-9	9/27/2017	0.0012	0.001	0.0001 U	0.0001 U	0.0001 U	0.0001 U	0.0013 U	0.0001 U	0.0001 U	0.0001 U	0.00008 U	0.0001 U	0.0001 U	0.0001 U	0.0001 U	0.0001 U	0.0001 U	0.0001 U	0.000091 Jp	0.0001 U	0.0001 U	0.0082 U
CONOWINGO SSA-10	9/27/2017	0.0016	0.0017	0.0001 U	0.00012 Jp	0.0001 U	0.0001 U	0.0014 U	0.0001 U	0.0001 U	0.0001 U	0.00008 U	0.0001 J	0.0001	0.0001 U	0.0001 U	0.0001 U	0.0001 U	0.0001 U	0.000099 Jp	0.0001 U	0.0001 U	0.0087 U
CONOWINGO SSA-11	9/27/2017	0.0014	0.0014	0.0001 U	0.0001 U	0.0001 U	0.0001 U	0.0013 U	0.0001 U	0.0001 U	0.0001 U	0.00008 U	0.0001 U	0.0001 U	0.0001 U	0.0001 U	0.0001 U	0.0001 U		0.000093 Jp		0.0001 U	0.0085 U
CONOWINGO SSA-12	9/27/2017	0.002	0.0017	0.0001 U	0.00011 Jp	0.0001 U	0.0001 U	0.0014 U	0.0001 U	0.0001 U	0.0001 U	0.00008 U	0.0001 U	0.0001 U	0.0001 U	0.0001 U	0.0001 U	0.0001 U	0.0001 U	0.00011 Jp	0.0001 U	0.0001 U	0.0087 U
mg/kg = milligram per kilogram (part pQ = Data Qualifier, if applicableU = Undetected at the indicated reporJ = Trace detection below the reportinp = The relative percent difference be	ting limit ig limit, but ab			on limit, and	is an estimate	ed value		•						•	•					·		•	

				Poly Chlori	inated BiPhe	nyls (PCBs)		
Conowingo SSA Sedime September 2017	ents	Arochlor 1016	Arochlor 1221	Arochlor 1232	Arochlor 1242	Arochlor 1248	Arochlor 1254	Arochlor 1260
		-			-	-		
Category 1 (HQ 0.1, risk 10E-06 Res		0.41	0.2	0.17	0.23	0.23	0.12	0.24
Category 2 (HQ 0.1, risk 10E-06) Ind		5.1	0.83	0.72	0.95	0.95	0.97	0.99
Category 3 (HQ 1.0, risk 10E-05) Cor		16.4	62.8	51.6	76	76.5	4.7	81
Category 3 (HQ 1.0, risk 10E-05) Cor	mposite	51.3	8.3	7.2	9.5	9.5	9.7	9.9
	_	mg/kg Q						
CONOWINGO SSA-1	9/27/2017	0.00030 U	0.00030 U	0.00023 U	0.00046 U	0.00027 U	0.0071	0.0045
CONOWINGO SSA-2	9/28/2017	0.00031 U	0.00030 U	0.00023 U	0.00046 U	0.00028 U	0.0048	0.0032
CONOWINGO SSA-3	9/27/2017	0.00032 U	0.00032 U	0.00024 U	0.00048 U	0.00029 U	0.0053	0.0036
CONOWINGO SSA-4	9/27/2017	0.00034 U	0.00033 U	0.00025 U	0.00051 U	0.00030 U	0.0065	0.0046
CONOWINGO SSA-5	9/28/2017	0.00032 U	0.00031 U	0.00024 U	0.00048 U	0.00029 U	0.0029	0.0019
CONOWINGO SSA-6	9/27/2017	0.00030 U	0.00030 U	0.00023 U	0.00046 U	0.00027 U	0.0041	0.0029
CONOWINGO SSA-7	9/27/2017	0.00035 U	0.00034 U	0.00026 U	0.00052 U	0.00031 U	0.0053	0.0034
CONOWINGO SSA-8	9/28/2017	0.00032 U	0.00031 U	0.00024 U	0.00048 U	0.00029 U	0.0043	0.0022
CONOWINGO SSA-9	9/27/2017	0.00032 U	0.00031 U	0.00024 U	0.00048 U	0.00029 U	0.0023	0.0015
CONOWINGO SSA-10	9/27/2017	0.00034 U	0.00033 U	0.00025 U	0.00051 U	0.00031 U	0.0055	0.0040
CONOWINGO SSA-11	9/27/2017	0.00033 U	0.00032 U	0.00025 U	0.00049 U	0.00030 U	0.0050	0.0042
CONOWINGO SSA-12	9/27/2017	0.00034 U	0.00033 U	0.00025 U	0.00051 U	0.00030 U	0.0048	0.0032
mg/kg = milligram per kilogram (part Q = Data Qualifier, if applicable	per million)	•	•	•		•	-	

Q = Data Qualifier, if applicable U = Undetected at the indicated reporting limit

									Diox	kins and Fur	ans							
Conowingo SSA Sedime September 2017	1,2,3,4,6,7,8-HpCDD (Heptachlorodibenzo- <i>p</i> - dioxin)	1,2,3,4,6,7,8-HpCDF (Heptachlorodibenzo- furan)	1,2,3,4,7,8,9-HpCDF (Heptachlorodibenzo- furan)	1,2,3,4,7,8-HxCDD (Hexachlorodibenzo- <i>p</i> - dioxin)	1,2,3,4,7,8-HxCDF (Hexachlorodibenzo- furan)	1,2,3,6,7,8-HxCDD (Hexachlorodibenzo- <i>p</i> - dioxin)	1,2,3,6,7,8-HxCDF (Hexachlorodibenzo- furan)	1,2,3,7,8,9-HxCDD (Hexachlorodibenzo- <i>p</i> - dioxin	1,2,3,7,8,9-HxCDF (Hexachlorodibenzo- furan)	2,3,4,6,7,8-HxCDF (Hexachlorodibenzo- furan)	1,2,3,7,8-PeCDD (Pentachlorodibenzo- <i>p</i> - dioxin)	1,2,3,7,8-PeCDF (Pentachlorodibenzo- <i>p</i> - dioxin)	2,3,4,7,8-PeCDF (Pentachlorodibenzo- furan)	2,3,7,8-TCDD (Tetrachlorodibenzo- <i>p</i> - dioxin)	2,3,7,8-TCDF (Tetrachlorodibenzo- furan)	OCDD (Octachlorodibenzo- <i>p</i> - dioxin)	OCDF (Octachlorodibenzo- furan)	
Category 1 (HQ 0.1, risk 10E-06 Resi			7.3	7.3	0.0001	7.3	0.0001	7.3	0.0001	7.3	7.3				4.8E-06			
Category 2 (HQ 0.1, risk 10E-06) Indu			100	100	0.00047	100	0.00047	100	0.00047	100	100				0.000022			
Category 3 (HQ 1.0, risk 10E-05) Con		0.022	0.022	0.022	0.0022	0.0022	0.0022	0.0022	0.0022	0.0022	0.0022	0.00022	0.00740	0.00074	0.00022	0.0022	0.74	0.74
Category 3 (HQ 1.0, risk 10E-05) Con	nposite	0.022	0.022	0.022	0.0022	0.0022	0.0022	0.0022	0.0022	0.0022	0.0022	0.00022	0.00720	0.00072	0.00022	0.0022	0.72	0.72
		mg/kg Q	mg/kg Q	mg/kg Q	mg/kg Q	mg/kg Q	mg/kg Q	mg/kg Q	mg/kg Q	mg/kg Q	mg/kg Q	mg/kg Q	mg/kg Q	mg/kg Q	mg/kg Q	mg/kg Q	mg/kg Q	mg/kg Q
CONOWINGO SSA-3	9/27/2017	3.10E-05	6.30E-06	4.40E-07 J	3.80E-07 J	1.30E-06 J	1.40E-06 J	1.00E-06 JI	1.20E-06 J	4.90E-06 U	3.70E-07 Jq	4.90E-06 U	5.70E-07 J	6.50E-07 Jq	2.30E-07 Jq	2.30E-06	9.30E-04 B	9.20E-06 JB
CONOWINGO SSA-4	9/27/2017	4.40E-05	7.30E-06	7.10E-07 J	7.30E-07 J	1.30E-06 Jq	2.00E-06 J	1.30E-06 JI	1.60E-06 Jq	1.80E-07 Jq	5.20E-07 J	6.30E-07 Jq	5.60E-07 J	9.00E-07 Jq	2.10E-07 Jq	3.10E-06	1.40E-03 B	1.10E-05 B
CONOWINGO SSA-9	9/27/2017	3.00E-05	6.10E-06	3.20E-07 Jq	4.10E-07 Jq	1.10E-06 J	1.60E-06 J	7.80E-07 Jq	1.30E-06 J	5.00E-06 U	4.40E-07 Jq	4.80E-07 Jq	4.70E-07 Jq	6.50E-07 J	3.70E-07 Jq	2.50E-06	1.00E-03 B	8.70E-06 JB
CONOWINGO SSA-11	9/27/2017	3.80E-05	9.00E-06	7.10E-07 J	4.10E-07 Jq	1.60E-06 J	1.70E-06 J	1.50E-06 JI	1.30E-06 Jq	4.80E-06	5.80E-07 J	4.40E-07 Jq	5.80E-07 Jq	3.20E-07 J	3.20E-07 J	3.30E-06	1.10E-03 B	1.10E-05 B
mg/kg = milligram per kilogram (part pQ = Data Qualifier, if applicable				-	· · · ·				<u> </u>		-	<u> </u>	i					
U = Undetected at the indicated report																		
J = Trace detection below the reporting							ical ica ratio											
q = The reported result is the estimate							ical ion ratio											
The measured ion ratio does	•		uncation crite	ha and indicat	eu a possible	interierence												

I = Value is the estimated maximum possible concentration B = Compound also detected in the Blank.

Conowingo SSA Sedimen	ite	Total Pe Hydroc			
September 2017	TPH - GRO (C6-C10)	TPH - DRO (C10-C28)			
Category 1 (HQ 0.1, risk 10E-06 Reside	ential	230	230		
Category 2 (HQ 0.1, risk 10E-06) Indus	trial	620	620		
Category 3 (HQ 1.0, risk 10E-05) Const	ruction	620	620		
Category 3 (HQ 1.0, risk 10E-05) Comp	620	620			
	mg/kg Q	mg/kg Q			
CONOWINGO SSA-1	9/27/2017	0.089 U	41		
CONOWINGO SSA-2	9/28/2017	0.09 U	250		
CONOWINGO SSA-3	9/27/2017	0.095 U	65		
CONOWINGO SSA-4	9/27/2017	0.096 U	48		
CONOWINGO SSA-5	9/28/2017	0.091 U	26		
CONOWINGO SSA-6	9/27/2017	0.091 U	80		
CONOWINGO SSA-7	9/27/2017	0.1 U	47		
CONOWINGO SSA-8	9/28/2017	0.091 U	24		
CONOWINGO SSA-9	9/27/2017	0.093 U	27		
CONOWINGO SSA-10	9/27/2017	0.1 U	31		
CONOWINGO SSA-11	9/27/2017	0.094 U	92		
CONOWINGO SSA-12	0.1 U	58			
mg/kg = milligram per kilogram (part pe Q = Data Qualifier, if applicable U = Undetected at the indicated reportir					

	Total Nutrients									Exchangeable Nutrients (Mehlich-3 Extraction)						Salts	CEC
Conowingo SSA Sediments September 2017	Total Organic Carbon (mg/kg)	Total Organic Carbon wt %	Total Phosphorus (P)	Nitrogen from Ammonia	Total Kjedahl Nitrogen (Organic Nitrogen + Ammonia + Ammonium)	Total Potassium (K)	Total Magnesium (Mg)	Total Calcium (Ca)	Organic Matter	Exchangeable Phosphorus (P)	Exchangeable Nitrogen from Nitrate	Exchangeable Nitrogen from Ammonium	Exchangeable Potassium (K)	Exchangeable Magnesium (Mg)	Exchangeable Calcium (Ca)	Soluble Salts, as Electrical Conductivity	Cation Exchange Capacity
Category 1 (HQ 0.1, risk 10E-06 Residential																	
Category 2 (HQ 0.1, risk 10E-06) Industrial																	
Category 3 (HQ 1.0, risk 10E-05) Construction																	
Category 3 (HQ 1.0, risk 10E-05) Composite																	
	mg/kg	wt% Q	mg/kg Q	mg/kg Q	mg/kg	mg/kg	mg/kg	mg/kg	wt%	mg/kg	mg/kg	mg/kg	mg/kg	mg/kg	mg/kg	mmhos/cm	meq/100g
CONOWINGO SSA-1 9/27/2017	250,000	25	230	91	1,800	430	820	690	1.3	25	0.3	38.0	22	46	280	0.15	2.0 2.8
CONOWINGO SSA-2 9/28/2017	240,000	24	150	73	1,700	500	1,300	990	1.6	24	0.3	29.1	22	62	420	0.15	2.8
CONOWINGO SSA-3 9/27/2017	400,000	40	290	72	2,100	510	1,300	950	1.3	33	0.3	29.7	21	50	320	0.13	2.2
CONOWINGO SSA-4 9/27/2017	490,000	49	400	88	1,500 B	590	1,400	1,100	0.9	28	0.3	42.8	23	43	280	0.12	1.8
CONOWINGO SSA-5 9/28/2017	280,000	28	200	46	1,800	510	1,100	820	1.0	19	0.3	22.7	20	44	280	0.13	2.0
CONOWINGO SSA-6 9/27/2017	200,000	20	300	69	2,000 B	650	1,900	1,300	1.0	32	0.3	40.8	23	47	320	0.13	2.2 2.1
CONOWINGO SSA-7 9/27/2017	380,000	38	290	140	1,300 B	520	1,100	910	1.0	31	0.3	45.4	20	47	300	0.12	
CONOWINGO SSA-8 9/28/2017	180,000	18	190	68	1,500	550	1,100	940	1.1	23	0.3	30.8	26	60	350	0.13	2.5
CONOWINGO SSA-9 9/27/2017	260,000	26	280	63	2,300	560	1,200	890	1.2	24	0.3	33.5	20	46	270	0.12	1.9
CONOWINGO SSA-10 9/27/2017	530,000	53	250	140	2,100	600	1,400	1,100	1.1	30	0.3	44.5	20	51	330	0.10	2.3
CONOWINGO SSA-11 9/27/2017	440,000	44	230	130	2,100	630	1,400	1,200	1.0	28	0.3	48.6	24	50	310	0.11	2.2
CONOWINGO SSA-12 9/27/2017	210,000	21	250 F1	100	1,900	510	1,100	910	0.9	28	0.3	42.2	20	42	270	0.10	1.9

Q = Data Qualifier, if applicable B = Substance also detected in the Blank.

Conowingo SSA Sediments	Metals - Toxicity Characteristic Leaching Potential										
September 2017		Silver (Ag)	Arsenic (As) Barium (Ba) Cadmium (Cd)		Cadmium (Cd)	Total Chromium (Cr)	Mercury (Hg)	Lead (Pb)	Selenium (Se)		
RCRA Toxicity Threshold		5	5	100	1	5	0.2	5	1		
		mg/L Q	mg/L Q	mg/L Q	mg/L Q	mg/L Q	mg/L Q	mg/L Q	mg/L Q		
CONOWINGO SSA-3	9/27/2017	0.5 U	0.5 U	0.40 J	0.0057 J	0.5 U	0.0002 U	0.5 U	0.5 U		
CONOWINGO SSA-5	9/28/2017	0.5 U	0.5 U	0.36 J	0.0049 J	0.5 U	0.0002 U	0.5 U	0.5 U		
CONOWINGO SSA-9	9/27/2017	0.5 U	0.5 U	0.32 J	0.0049 J	0.5 U	0.0002 U	0.5 U	0.5 U		
mg/L = milligram per liter (part per million)											
Q = Data Qualifier, if applicable											
U = Undetected at the indicated reporting limit											
J = Trace detection below the reporting limit, be					value						

RCRA = Resource Conservation and Recovery Act Toxicity Threshold specified at 40th CFR, § 261.24

Conowingo SSA Sediments September 2017		Semi Volatile Organic Compounds - Toxicity Characteristic Leaching Potential											
		2,4,5-TRICHLOR OPHENOL	2,4,6-TRICHLOR OPHENOL	2,4-DINITROTOLUENE	2-МЕТНҮЦРНЕИОЦ	HEXACHLORO- BENZENE	HEXACHLORO- BUTADIENE	HEXACHLORO- ETHANE	3 & 4 METHYLPHENOL	NITROBENZENE	PENTA-CHLOROPHENOL	PYRIDINE	
RCRA Toxicity Threshold	7.5	400	2	0.13		0.13	0.5	3		2	100	5	
	mg/L Q	mg/L Q	mg/L Q	mg/L Q	mg/L Q	mg/L Q	mg/L Q	mg/L Q	mg/L Q	mg/L Q	mg/L Q	mg/L Q	
CONOWINGO SSA-3 9/27/2017	0.05 U	0.05 U	0.05 U	0.05 U	0.05 U	0.05 U	0.05 U	0.05 U	0.05 U	0.05 U	0.25 U	0.1 U	
CONOWINGO SSA-5 9/28/2017	0.05 U	0.05 U	0.05 U	0.05 U	0.05 U	0.05 U	0.05 U	0.05 U	0.05 U	0.05 U	0.25 U	0.1 U	
CONOWINGO SSA-9 9/27/2017	0.05 U	0.05 U	0.05 U	0.05 U	0.05 U	0.05 U	0.05 U	0.05 U	0.05 U	0.05 U	0.25 U	0.1 U	
mg/L = milligram per liter (part per million)Q = Data Qualifier, if applicableU = Undetected at the indicated reporting limitRCRA = Resource Conservation and Recovery Act Toxic	ty Throshold	1 specified	at 40th CEE	2 & 261 2 <i>1</i>									

Conowingo SSA Sediment	s	Pesticides - Toxicity Characteristic Leaching Potential											
September 2017		CHLORDANE	ENDRIN	GAMMA-BHC (LINDANE)	HEPTACHLOR	HEPTACHLOR EPOXIDE	МЕТНОХҮСНLOR	TOXAPHENE					
RCRA Toxicity Threshold		0.03	0.02	0.4	0.008	0.008	10	0.5					
		mg/L C	Q mg/L Q	mg/L Q	mg/L Q	mg/L Q	mg/L Q	mg/L Q					
CONOWINGO SSA-3	9/27/2017	0.005 U	0.0005 U	0.0005 U	0.0005 U	0.0005 U	0.0005 U	0.04 U					
CONOWINGO SSA-5	9/28/2017	0.005 U	0.0005 U	0.0005 U	0.0005 U	0.0005 U	0.0005 U	0.04 U					
CONOWINGO SSA-9 9/27/2017		0.005 U	0.0005 U	0.0005 U	0.0005 U	0.0005 U	0.0005 U	0.04 U					
mg/L = milligram per liter (part per million) Q = Data Qualifier, if applicable	mit												

U = Undetected at the indicated reporting limit

RCRA = Resource Conservation and Recovery Act Toxicity Threshold specified at 40th CFR, § 261.24

B-13

Conowingo SSA Sediments	Herbicides - Toxicity Characteristic Leaching Potential							
September 2017		2,4-D		SILVEX (2,4,5-TP)				
RCRA Toxicity Threshold		10		1				
		mg/L	Q	mg/L	Q			
CONOWINGO SSA-3	9/27/2017	0.040 U		0.010 U				
CONOWINGO SSA-5	9/28/2017	0.040 U		0.010 U				
CONOWINGO SSA-9	9/27/2017	0.040 U		0.010 U				
mg/L = milligram per liter (part per million)	-							
Q = Data Qualifier, if applicable								
U = Undetected at the indicated reporting limit								
RCRA = Resource Conservation and Recovery	Act Toxicity T	hreshold specifi	ed at 40t	h CFR, § 261.2	24			

Conowingo SSA Sediments September 2017		Volatile Organic Compounds - Toxicity Characteristic Leaching Potential											
		1,1-Dichloroethene	1,2-Dichloroethane	2-Butanone (MEK)	Benzene	Tetra- chloroethylene (PCE)	Tri- Chloroethylene (TCE)	Carbon Tetrachloride	Chlorobenzene	Chloroform	Vinyl Chloride		
RCRA Toxicity Threshold		0.7	0.5	200	0.5	0.7	0.5	0.5	100	6	0.2		
	_	mg/L Q	mg/L Q	mg/L Q	mg/L Q	mg/L Q	mg/L Q	mg/L Q			mg/L Q		
CONOWINGO SSA-1	9/27/2017	0.11 U	0.058 U	0.12 U	0.079 U	0.080 U*	0.060 U	0.13 U	0.063 U	0.085 U	0.15 U		
CONOWINGO SSA-2	9/28/2017	0.11 U	0.058 U	0.12 U	0.079 U	0.080 U*	0.060 U	0.13 U	0.063 U	0.085 U	0.15 U		
CONOWINGO SSA-3	9/27/2017	0.11 U	0.058 U	0.12 U	0.079 U	0.080 U*	0.060 U	0.13 U	0.063 U	0.085 U	0.15 U		
CONOWINGO SSA-4	9/27/2017	0.11 U	0.058 U	0.12 U	0.079 U	0.080 U*	0.060 U	0.13 U	0.063 U	0.085 U	0.15 U		
CONOWINGO SSA-5	9/28/2017	0.11 U	0.058 U	0.12 U	0.079 U	0.080 U*	0.060 U	0.13 U	0.063 U	0.085 U	0.15 U		
CONOWINGO SSA-6	9/27/2017	0.11 U	0.058 U	0.12 U	0.079 U	0.080 U*	0.060 U	0.13 U	0.063 U	0.085 U	0.15 U		
CONOWINGO SSA-7	9/27/2017	0.11 U	0.058 U	0.12 U	0.079 U	0.080 U*	0.060 U	0.13 U	0.063 U	0.085 U	0.15 U		
CONOWINGO SSA-8	9/28/2017	0.11 U	0.058 U	0.12 U	0.079 U	0.080 U*	0.060 U	0.13 U	0.063 U	0.085 U	0.15 U		
CONOWINGO SSA-9	9/27/2017	0.11 U	0.058 U	0.12 U	0.079 U	0.080 U*	0.060 U	0.13 U	0.063 U	0.085 U	0.15 U		
CONOWINGO SSA-10	9/27/2017	0.11 U	0.058 U	0.12 U	0.079 U	0.080 U*	0.060 U	0.13 U	0.063 U	0.085 U	0.15 U		
CONOWINGO SSA-11	9/27/2017	0.11 U	0.058 U	0.12 U	0.079 U	0.080 U*	0.060 U	0.13 U	0.063 U	0.085 U	0.15 U		
CONOWINGO SSA-12	9/27/2017	0.11 U	0.058 U	0.12 U	0.079 U	0.080 U*	0.060 U	0.13 U	0.063 U	0.085 U	0.15 U		
mg/kg = milligram per kilogram (part pQ = Data Qualifier, if applicableU = Undetected at the indicated method		imit											

* = Laboratory Control Sample / Laboratory Control Sample Duplicate is outside acceptance limits